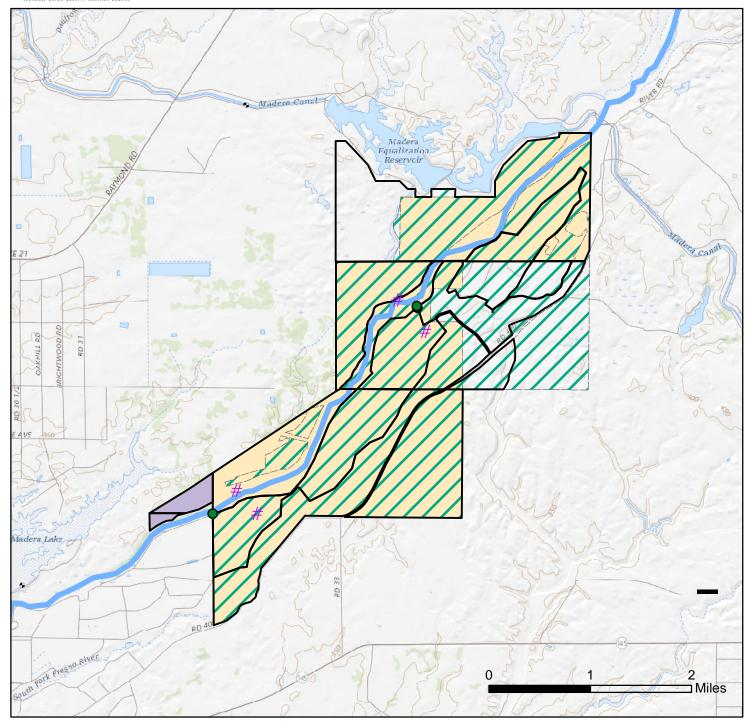
Maps of Existing Claims to the Lower Fresno River





## Smith Adobe Ranch Family

## Preliminary Investigation by the SWRCB

## Legend

- # Groundwater Wells (Source: SWRCB GAMA Database)
   Points of Diversion
  - (Source: eWRIMS Database)

Fresno River

Relevant Parcel Boundary (Source: Madera County GIS)

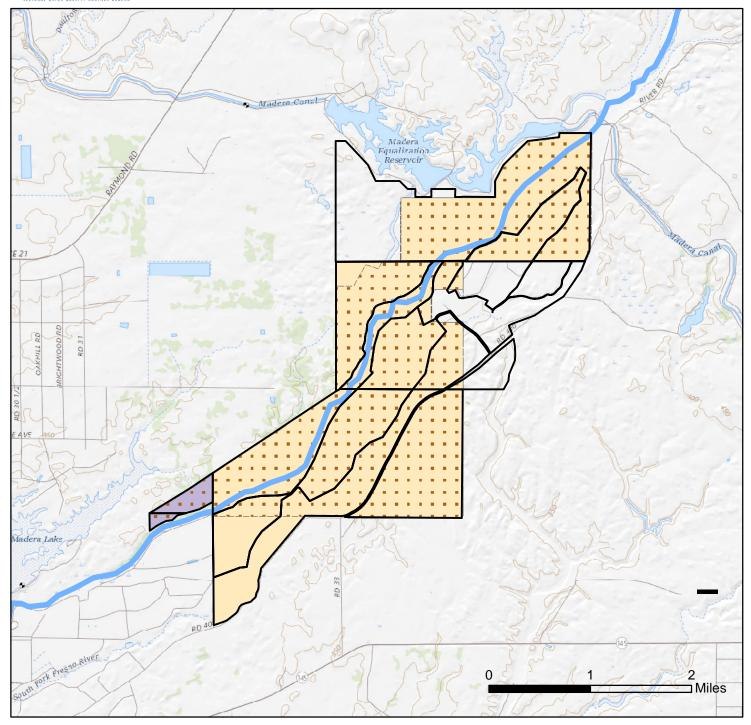
Claimed Place of Use (Sources: S028218, S028121, S022470, S026075)

Apparent Riparian Lands Identified by Initial SWRCB Review

No Claims Filed, but Identified as Apparent Riparian Lands by Initial SWRCB Review

Note: Boundaries are approximate and have not been surveyed by the SWRCB.





# Smith Adobe Ranch Family

SWRCB Investigation & Madera Irrigation District Findings

#### Legend

Relevant Parcel Boundary (Source: Madera County GIS)

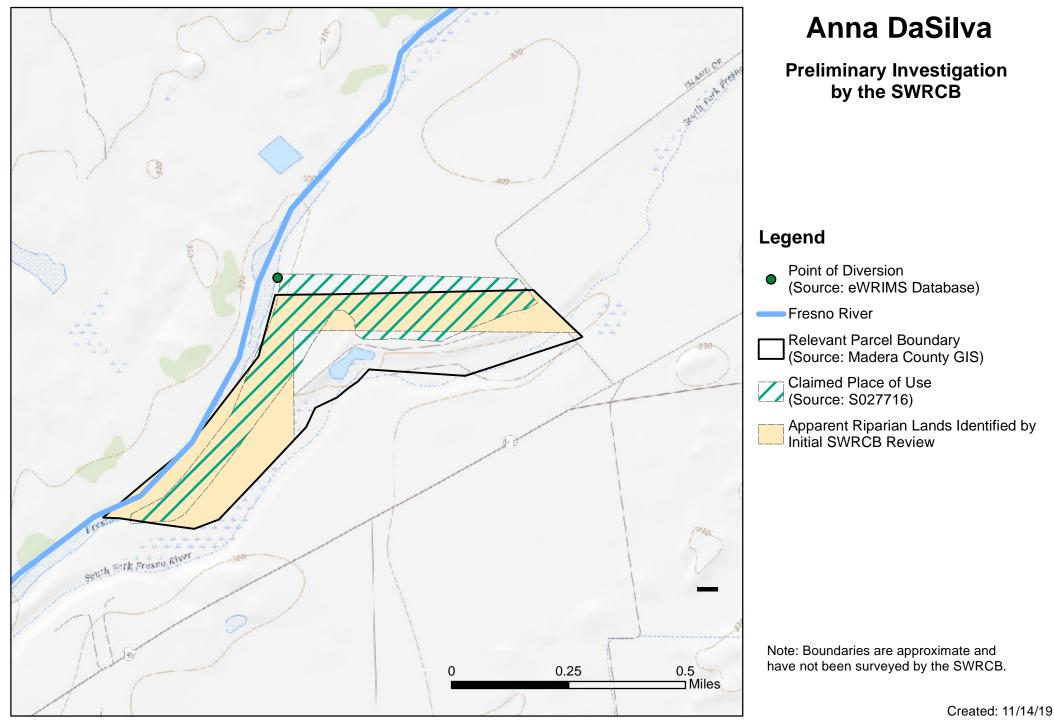
Lands Identified in Madera Irrigation

Apparent Riparian Lands Identified by Initial SWRCB Review

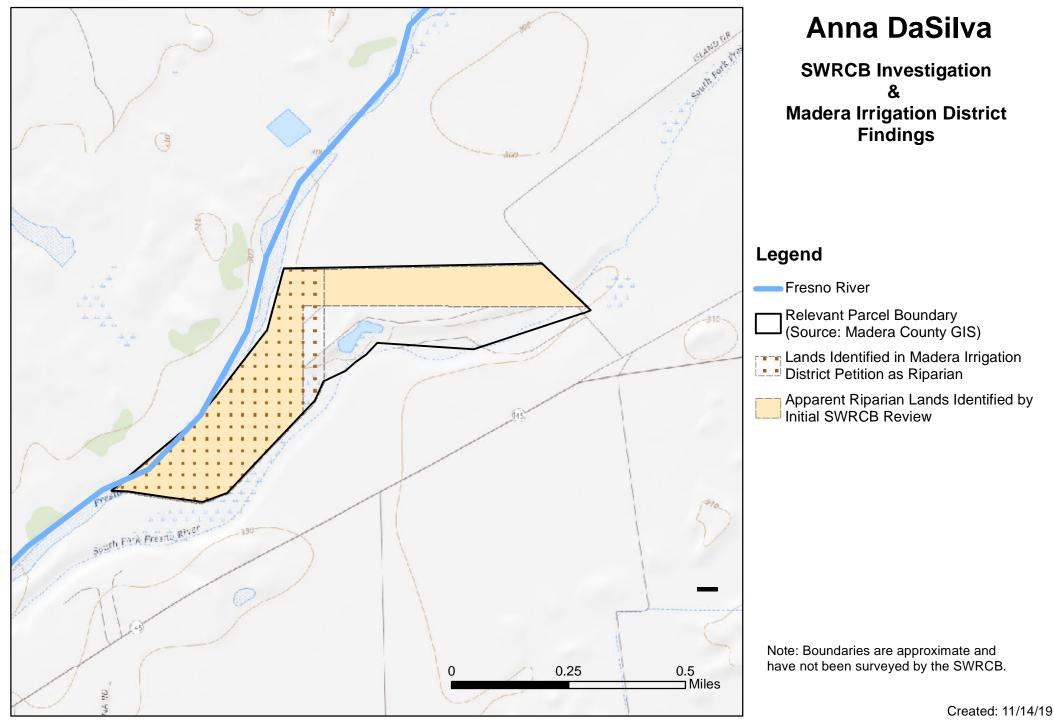
No Claims Filed, but Identified as Apparent Riparian Lands by Initial SWRCB Review

Note: Boundaries are approximate and have not been surveyed by the SWRCB.

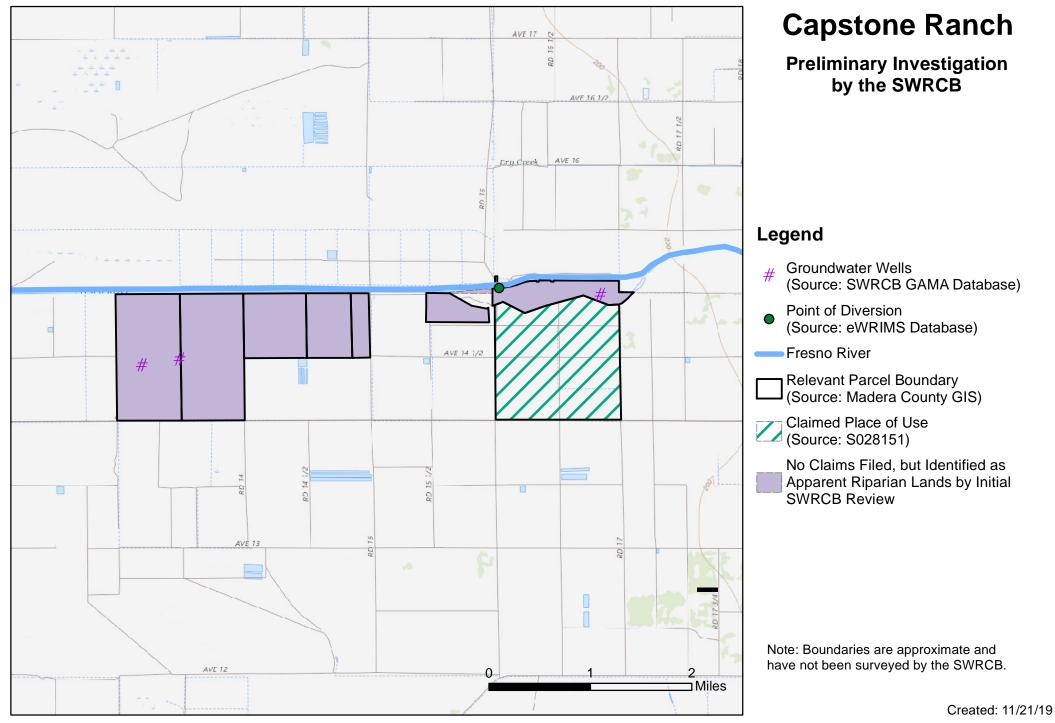




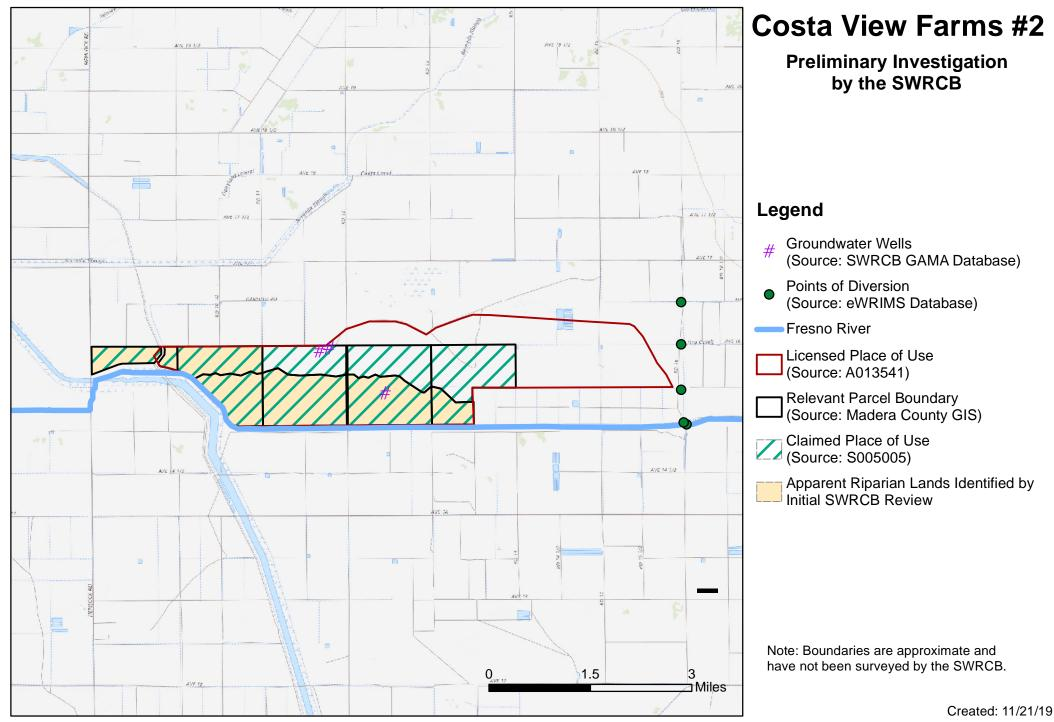




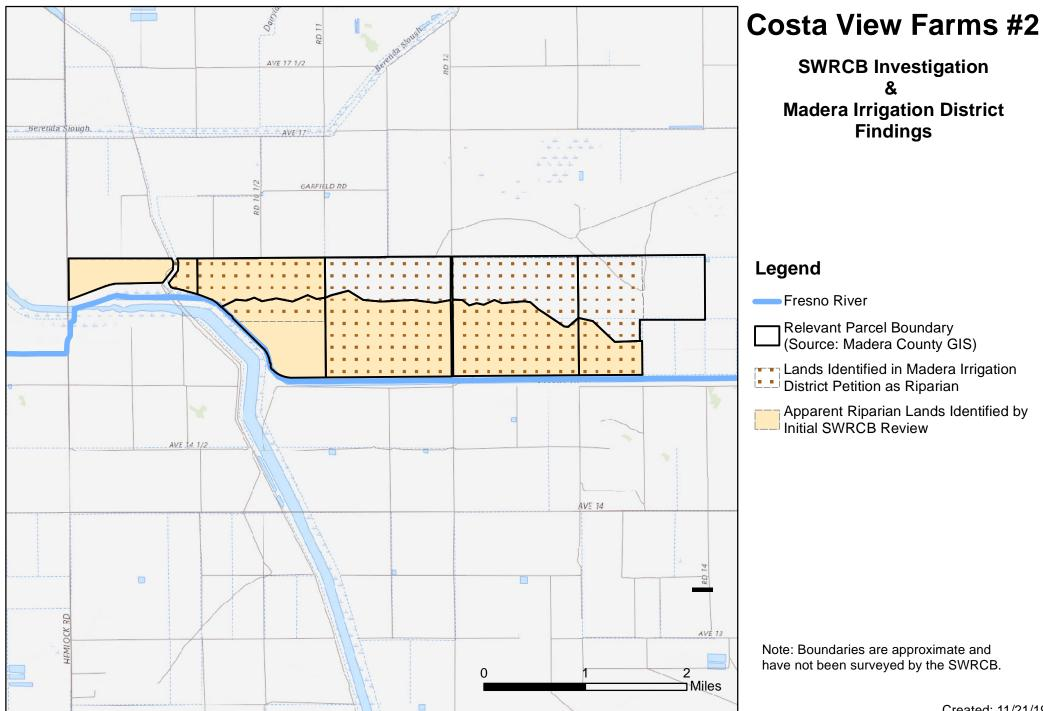




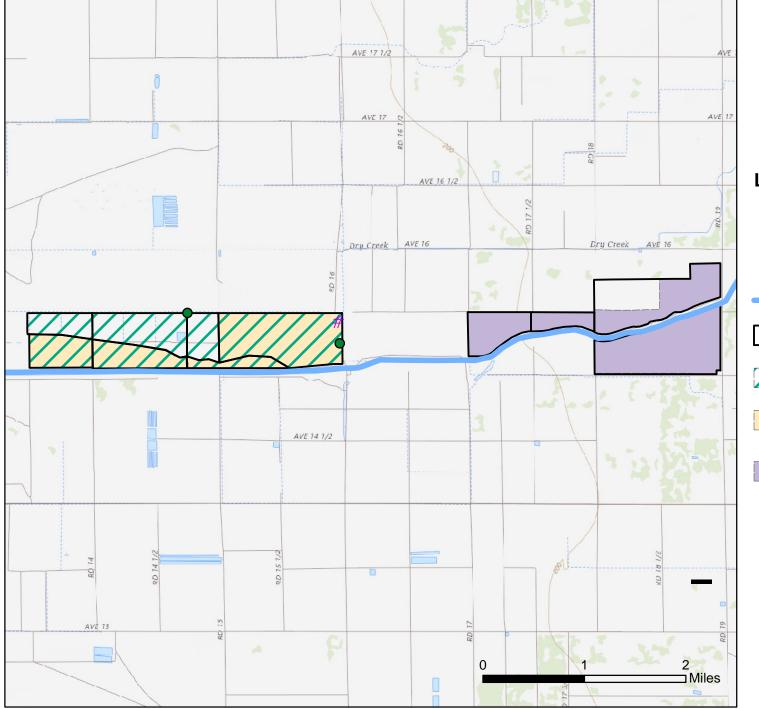












## Cosyns Double C Farms

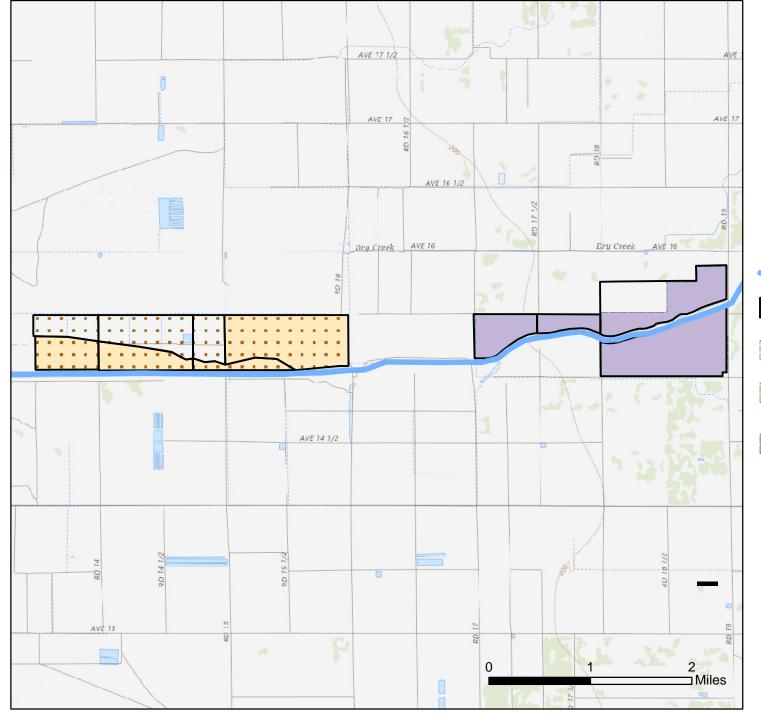
Preliminary Investigation by the SWRCB

## Legend

# Groundwater Well (Source: SWRCB GAMA Database)
Points of Diversion (Source: eWRIMS Database)
Fresno River
Relevant Parcel Boundary (Source: Madera County GIS)
Claimed Place of Use (Sources: S022502 & S022503)
Apparent Riparian Lands Identified by Initial SWRCB Review
No Claims Filed, but Identified as Apparent Riparian Lands by Initial SWRCB Review

Note: Boundaries are approximate and have not been surveyed by the SWRCB.





## **Cosyns Double C** Farms

**SWRCB** Investigation & **Madera Irrigation District Findings** 

## Legend

Fresno River

Relevant Parcel Boundary

(Source: Madera County GIS)

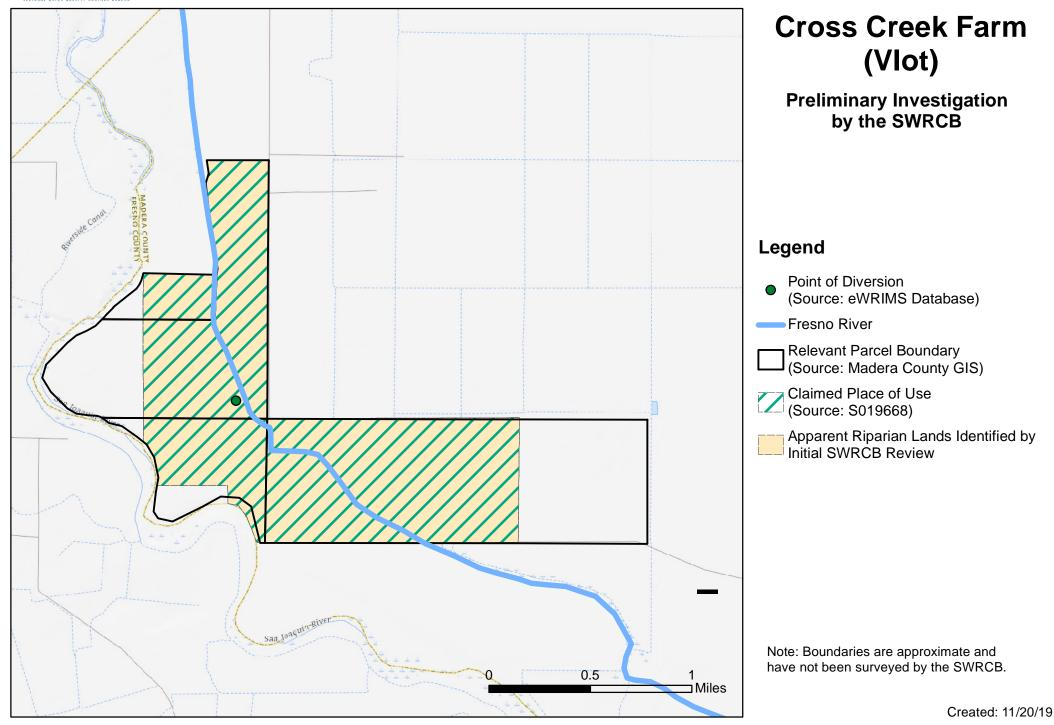
Lands Identified in Madera Irrigation

Apparent Riparian Lands Identified by Initial SWRCB Review

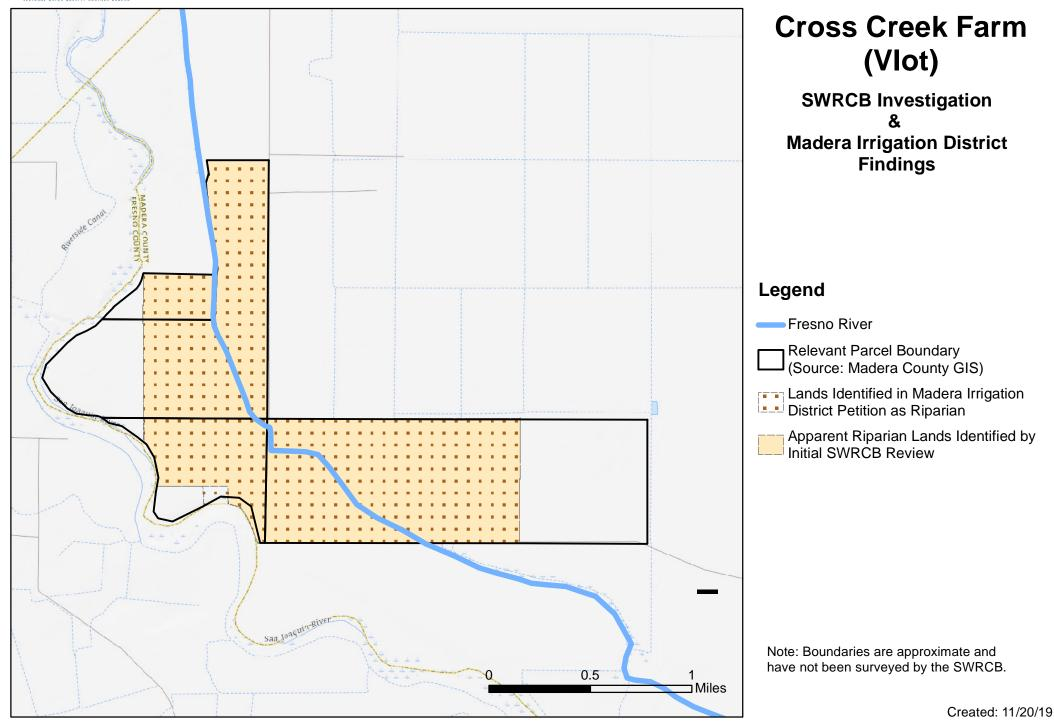
No Claims Filed, but Identified as Apparent Riparian Lands by Initial SWRCB Review

Note: Boundaries are approximate and have not been surveyed by the SWRCB.

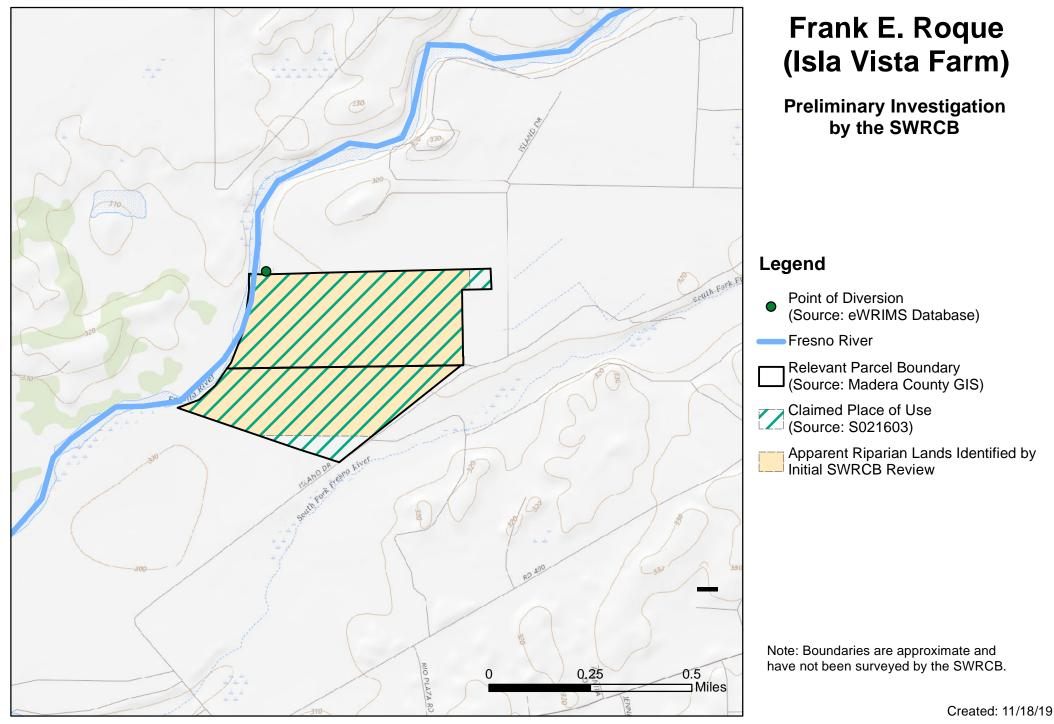




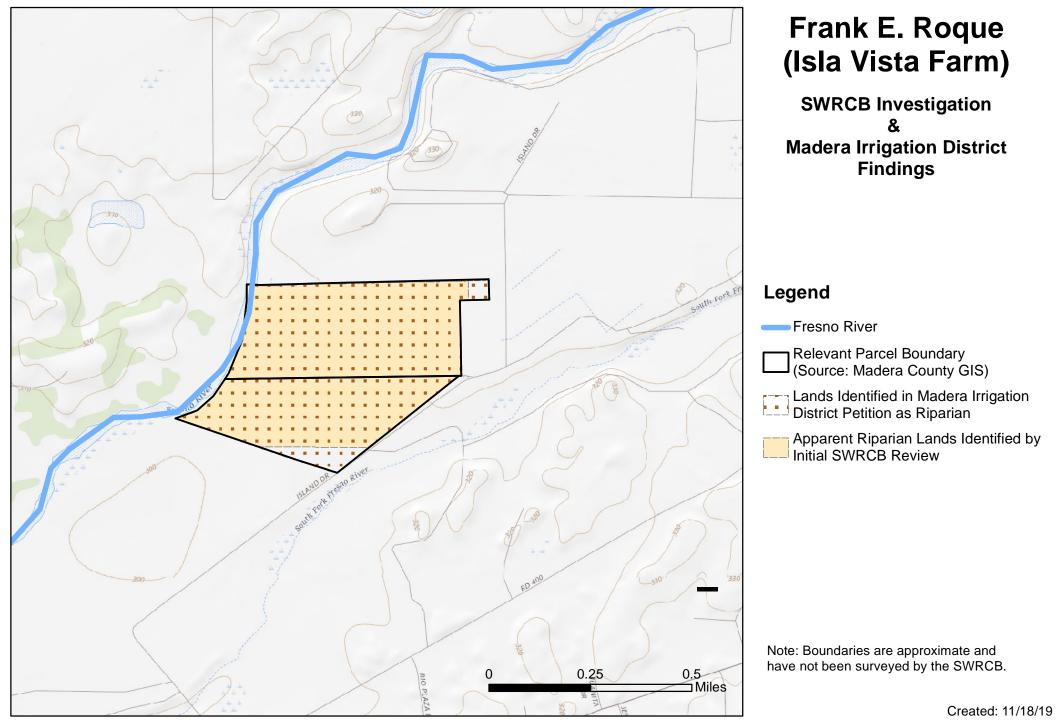




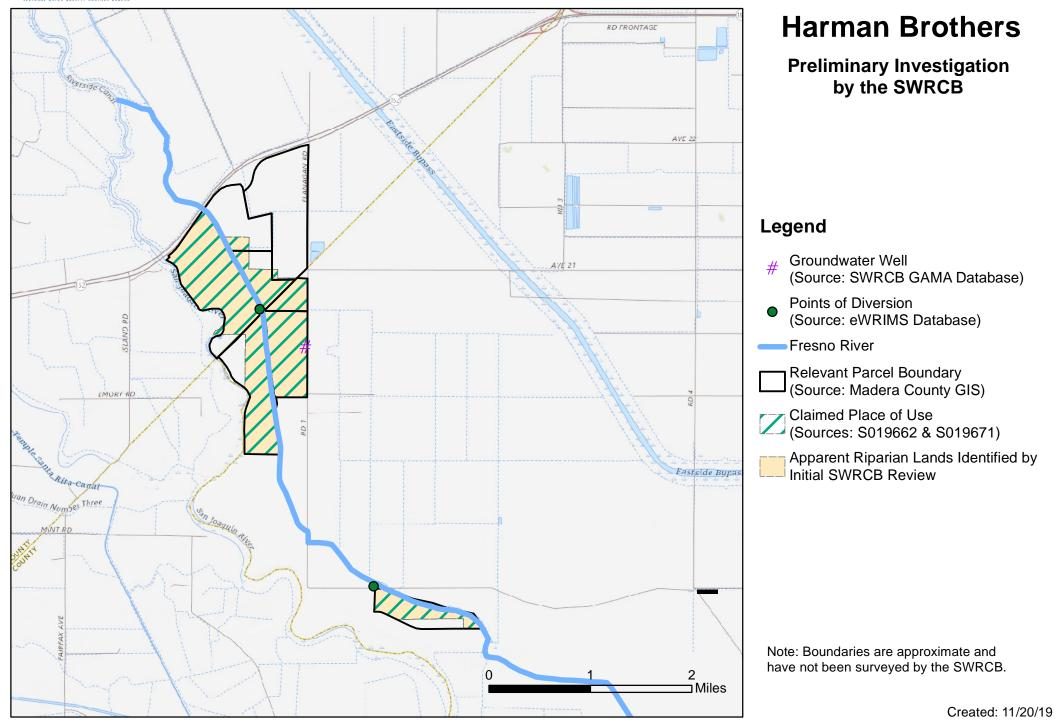




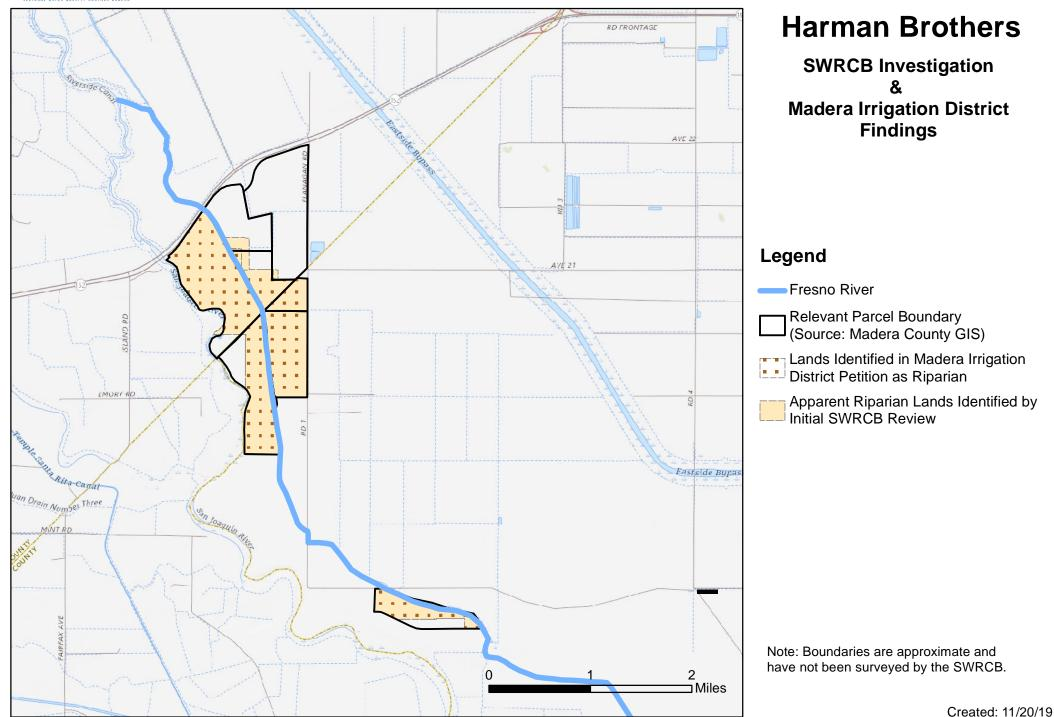




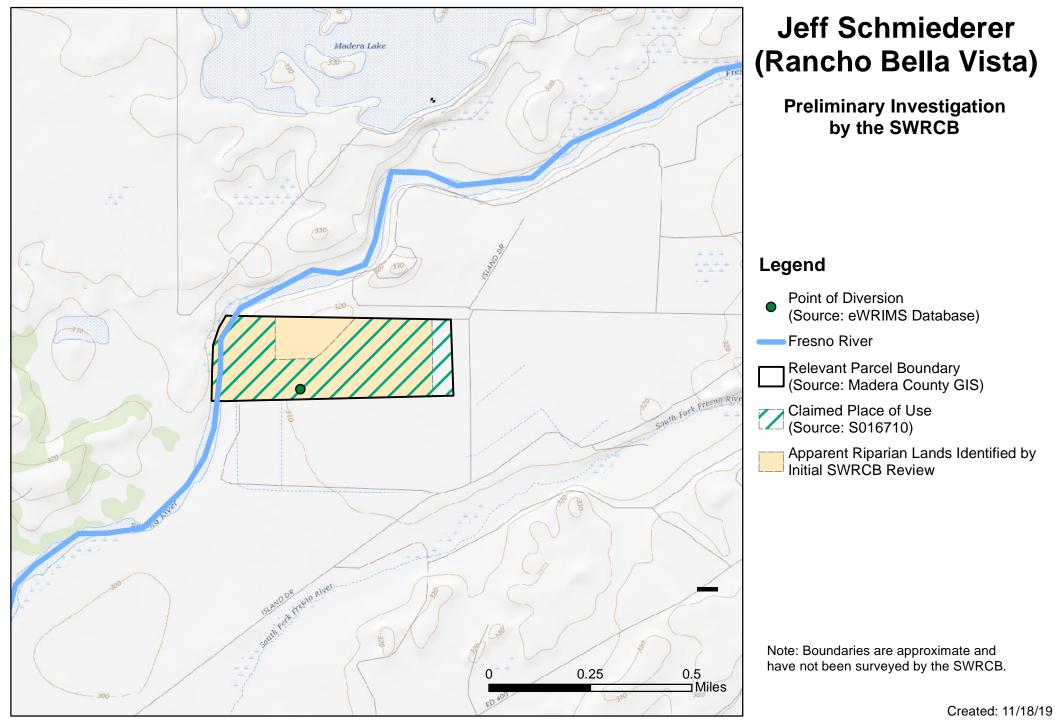




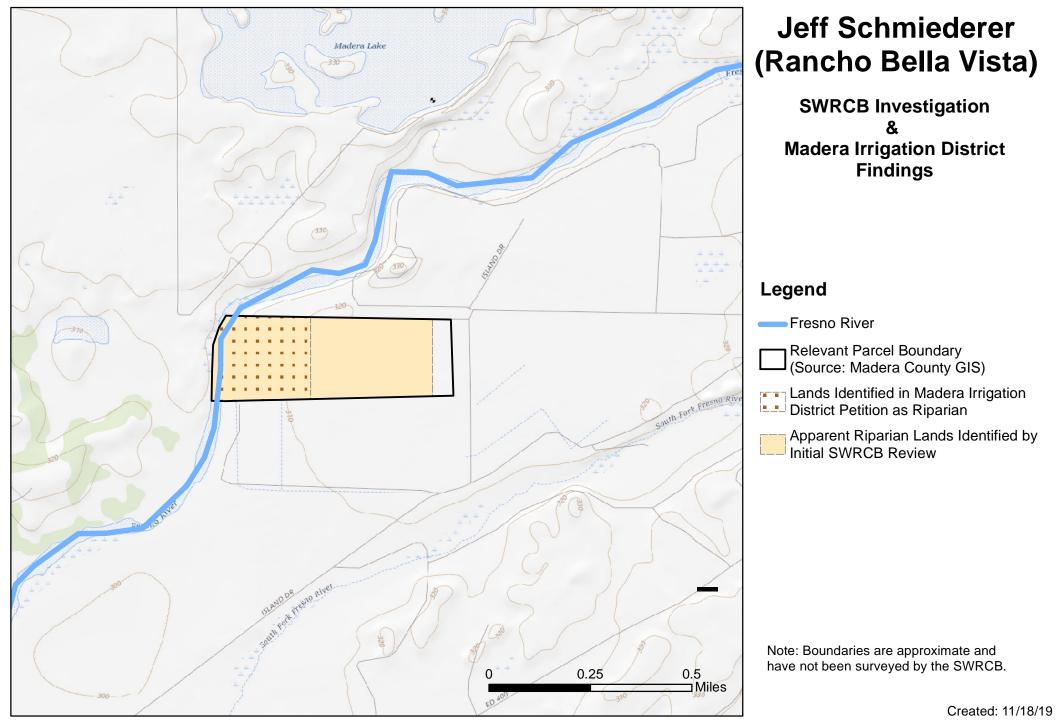




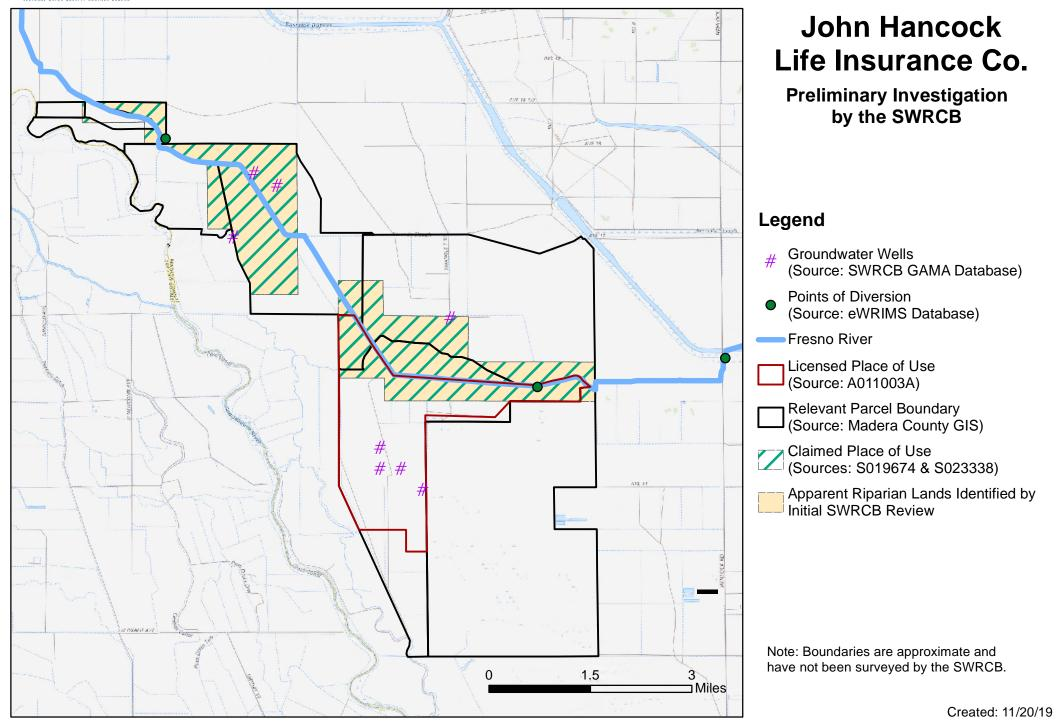




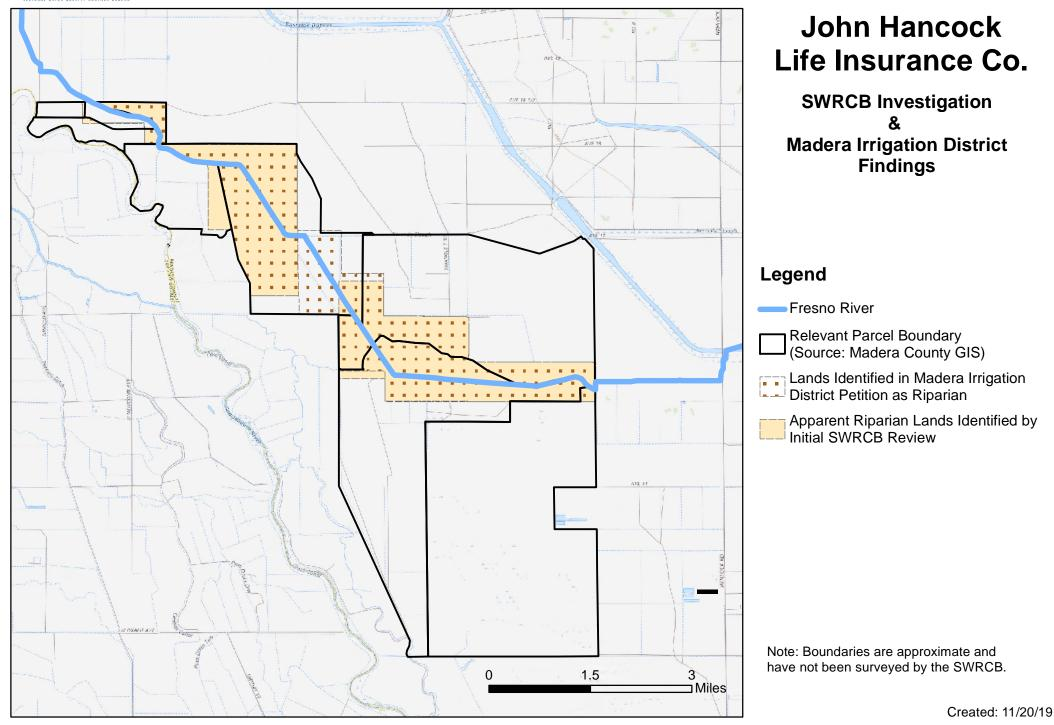




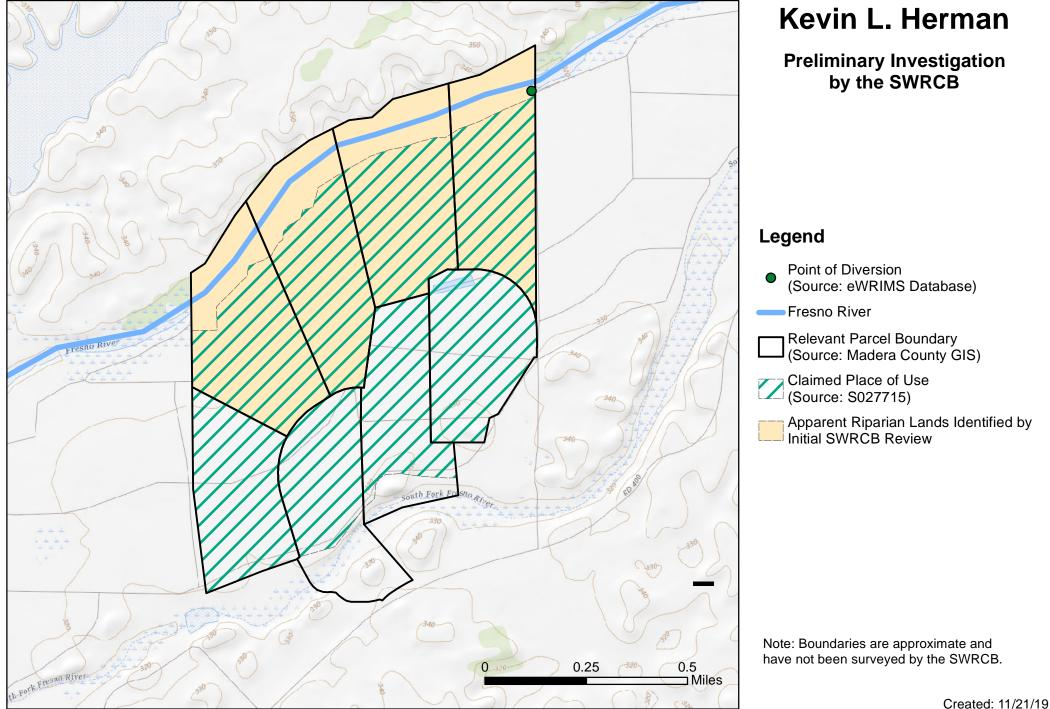




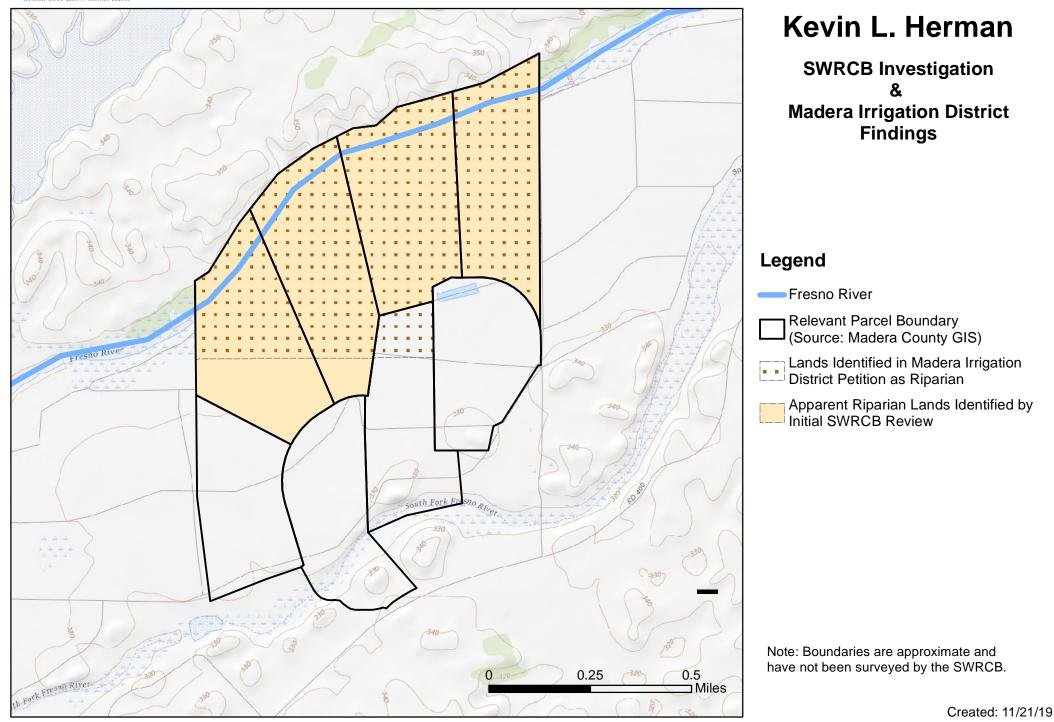




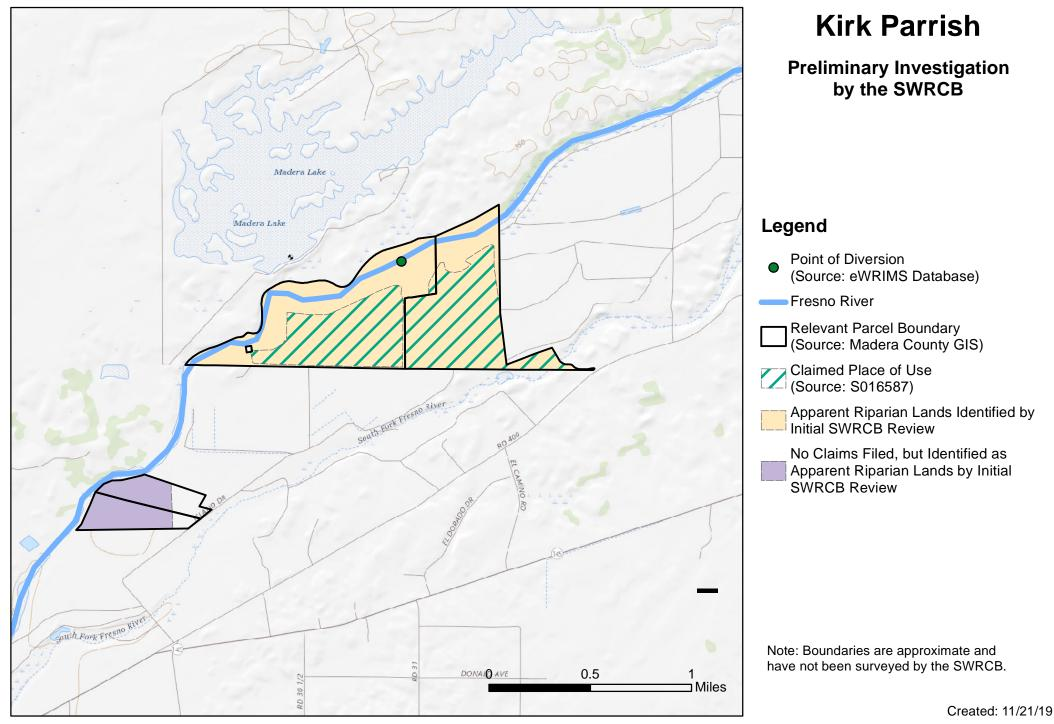




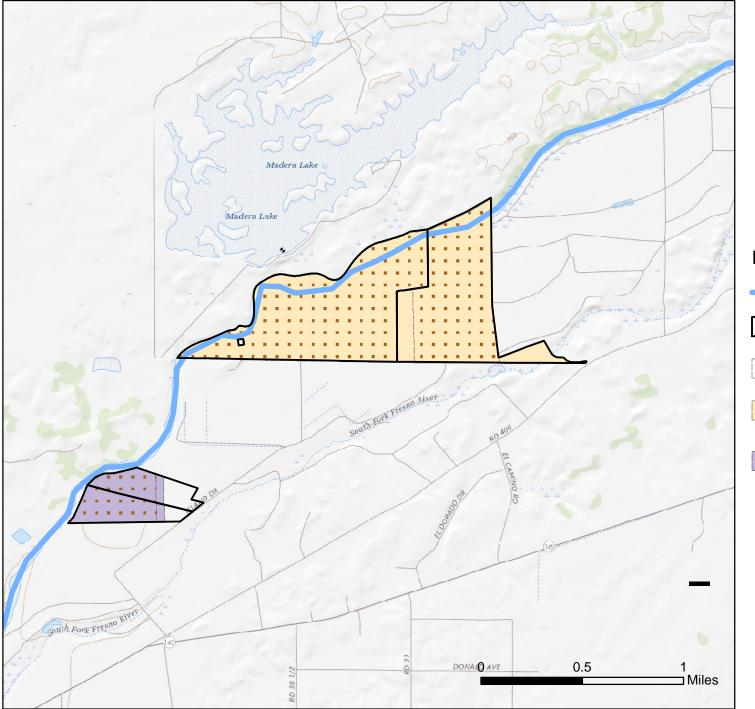












# **Kirk Parrish**

SWRCB Investigation & Madera Irrigation District Findings

## Legend

Fresno River

Relevant Parcel Boundary (Source: Madera County GIS)

Lands Identified in Madera Irrigation

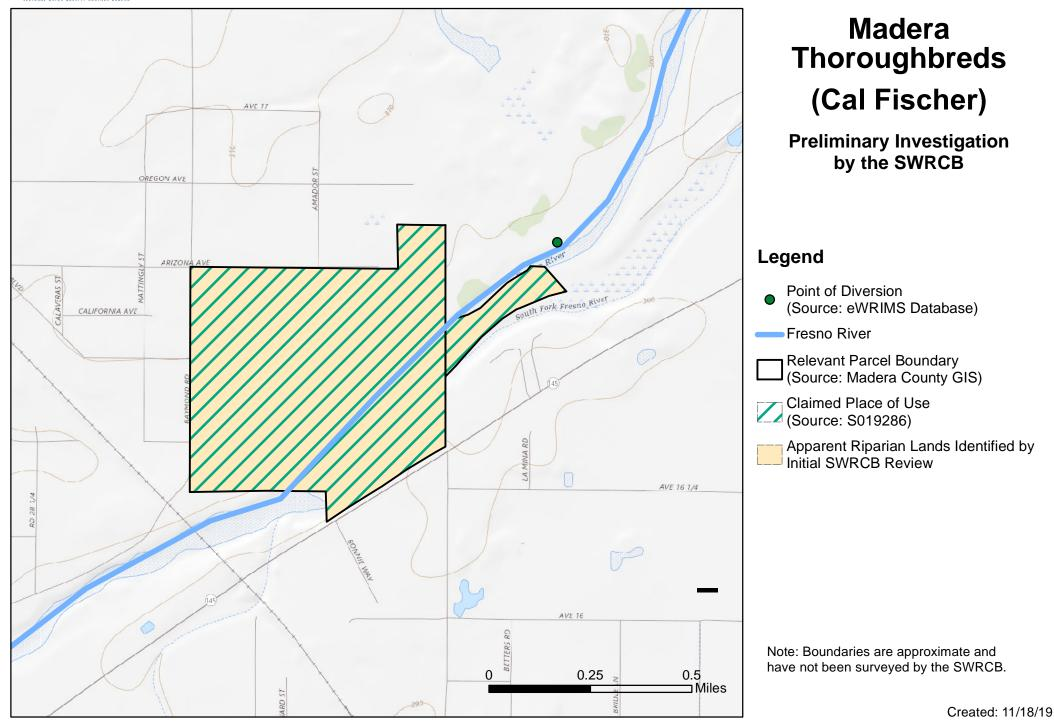
District Petition as Riparian

Apparent Riparian Lands Identified by Initial SWRCB Review

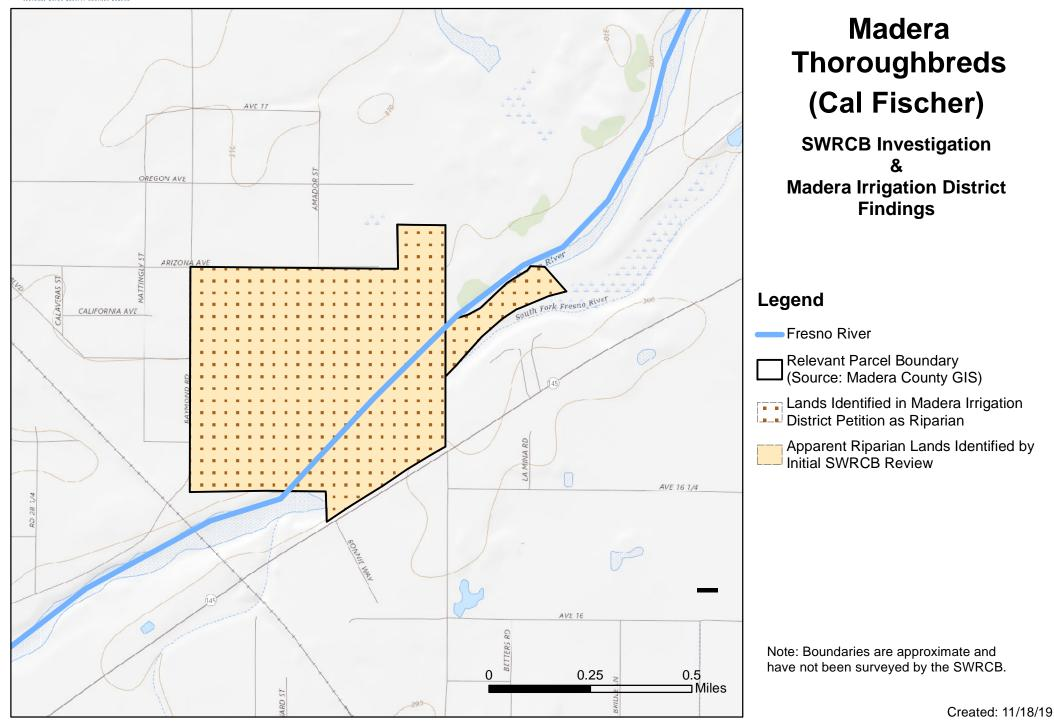
No Claims Filed, but Identified as Apparent Riparian Lands by Initial SWRCB Review

Note: Boundaries are approximate and have not been surveyed by the SWRCB.

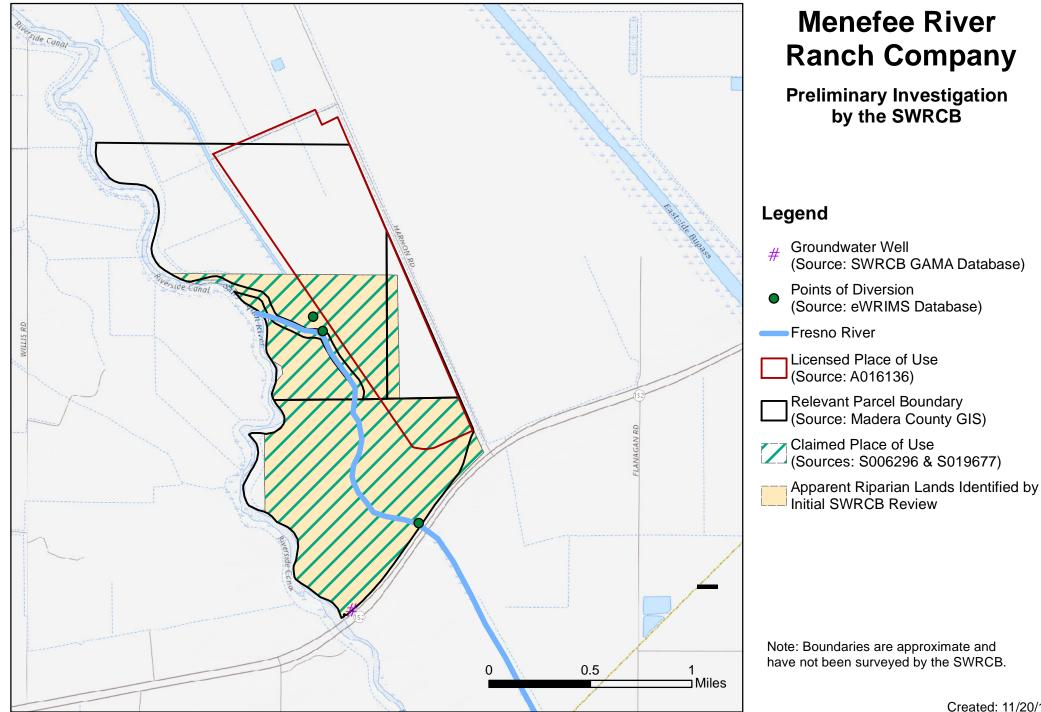




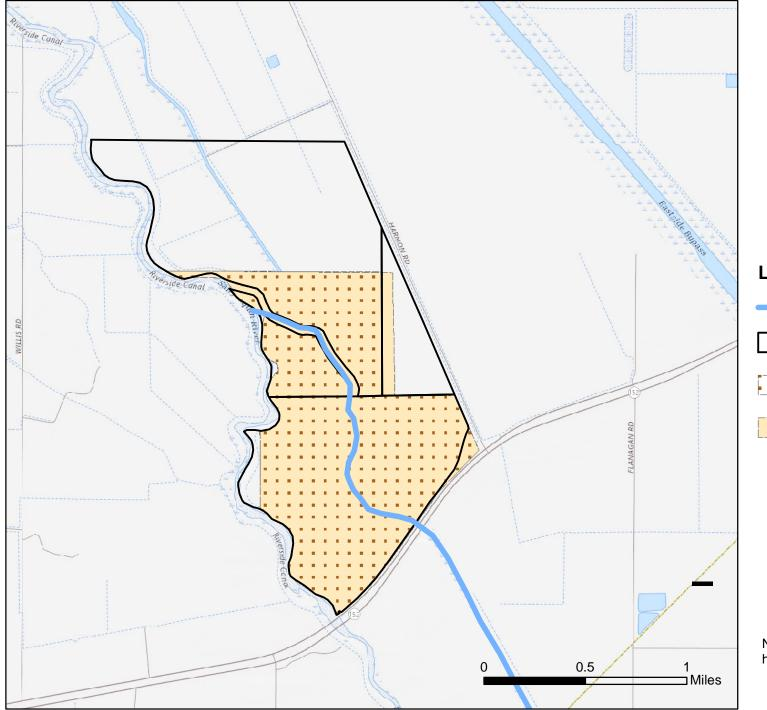












# Menefee River Ranch Company

SWRCB Investigation & Madera Irrigation District Findings

## Legend

Fresno River

Relevant Parcel Boundary (Source: Madera County GIS)

---- Lands Identified in Madera Irrigation

District Petition as Riparian

Apparent Riparian Lands Identified by Initial SWRCB Review

Note: Boundaries are approximate and have not been surveyed by the SWRCB.



