

COUNTY OF TUOLUMNE

U.S.G.S. QUAD: TWAIN HARTE

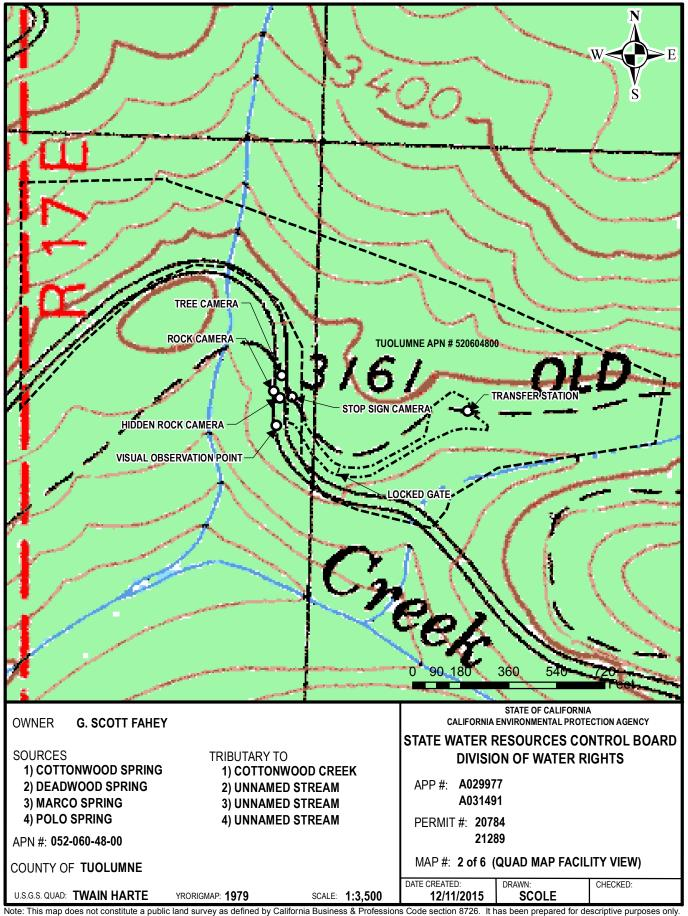
YRORIGMAP: 1979

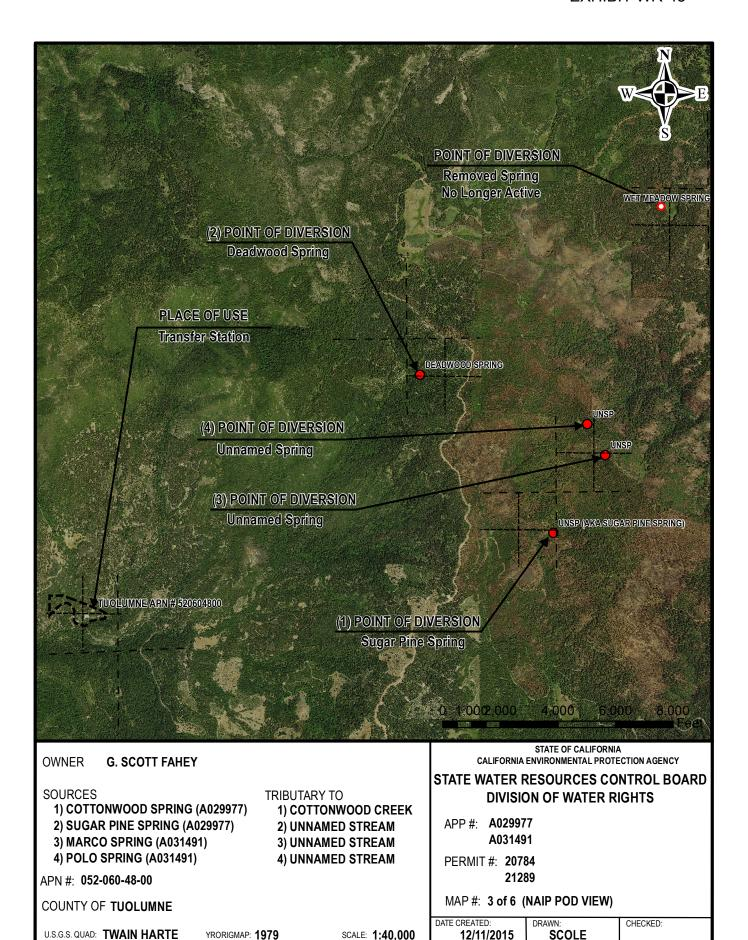
MAP #: 1 of 6 (NAIP FACILITY VIEW)

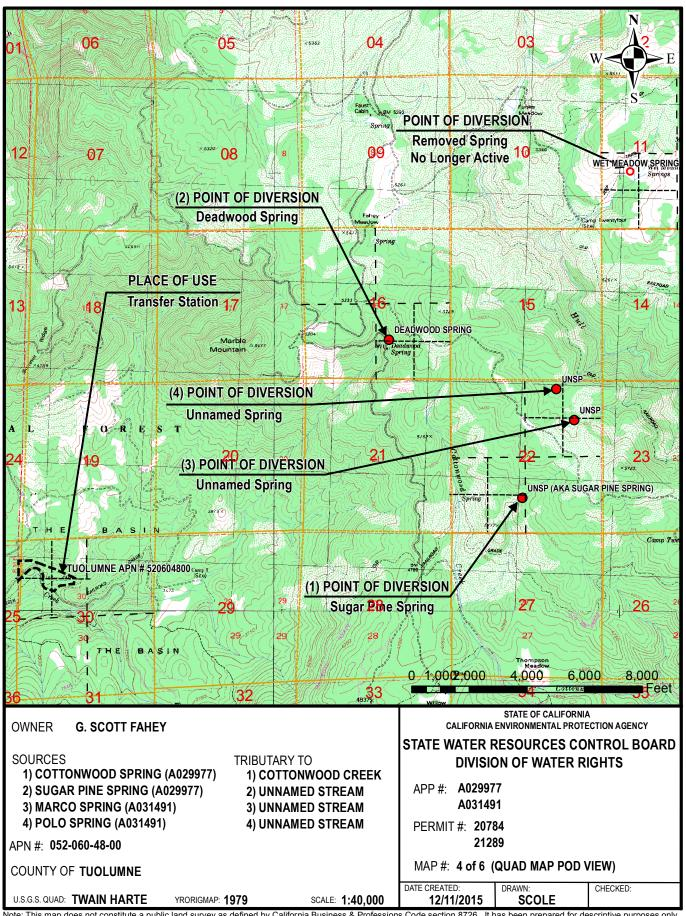
CHECKED:

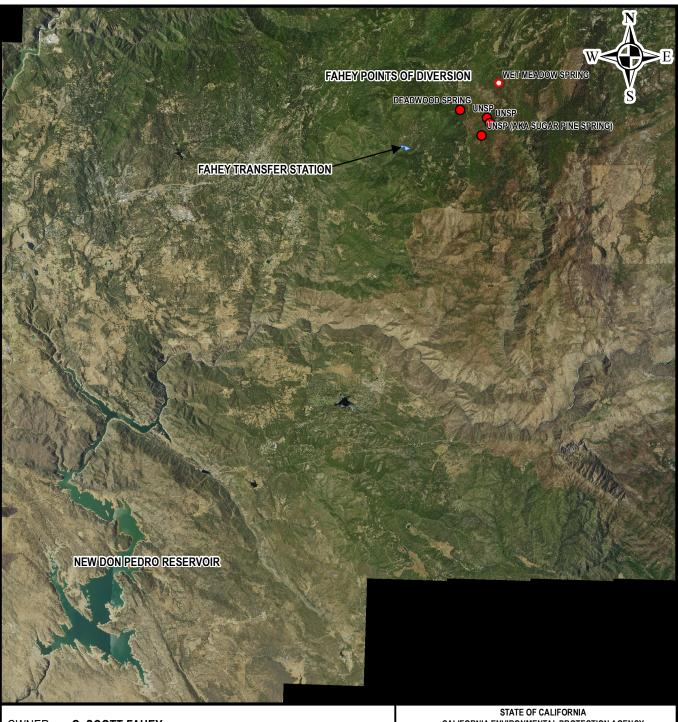
DATE CREATED:

12/11/2015









OWNER G. SCOTT FAHEY

SOURCES

1) COTTONWOOD SPRING (A029977)

- 2) SUGAR PINE SPRING (A029977)
- 3) MARCO SPRING (A031491)
- 4) POLO SPRING (A031491)

APN #: 052-060-48-00

COUNTY OF TUOLUMNE

U.S.G.S. QUAD: TWAIN HARTE

YRORIGMAP: 1979

TRIBUTARY TO

- 1) COTTONWOOD CREEK
- 2) UNNAMED STREAM
- 3) UNNAMED STREAM
- 4) UNNAMED STREAM

CALIFORNIA ENVIRONMENTAL PROTECTION AGENCY

STATE WATER RESOURCES CONTROL BOARD **DIVISION OF WATER RIGHTS**

APP #: A029977

A031491

PERMIT #: 20784

21289

MAP #: 5 of 6 (NAIP NDPR VIEW)

DATE CREATED: CHECKED: 12/11/2015

