

Verizon California Inc.

Pollution Prevention Plan (PPP)

tor

Water Discharges from Utility Vaults/Subsurface Structures

IN COMPLIANCE WITH THE GENERAL NATIONAL POLLUTANT DISCHARGE ELIMINATION SYSTEM (NPDES) PERMIT FOR DISCHARGES FROM UTILITY VAULTS AND UNDERGROUND STRUCTURES TO SURFACE WATERS ORDER NO. 2006-0008-DWQ NPDES NO. CAG990002

Prepared For:

Masood H Choudhury Verizon Environment Management, West Verizon Svc. Organization Inc. 280 South Locust Street Pomona, CA 91766

Prepared By:



TABLE OF CONTENTS _____

1.0	INTR	ODUCTION	1-2
	1.1	General Overview	1-2
	1.2	Purpose	1-2
	1.3	Types of Discharges	1-3
	1.4	Scheduled and Unscheduled Discharges	1-4
2.0	PPP	PROCEDURES	2-1
	2.1	When to Apply	2-1
	2.2	Pollution Prevention Practice (Wet Structures)	
	2.3	Pollution Prevention Practice (Dry Structures)	2-3
3.0	POTI	ENTIAL POLLUTANT SOURCES	3-1
	3.1	Possible Pollution Sources	3-1
	3.2	Measures and Controls	3-1
	3.3	Spills and Reporting	3-2

List of Tables_____

Table 1 Potential Vault Pollutant Sources

List of Appendices_____

Appendix A	Guidance Document for Field Staff on Manhole Waste Water
Appendix B	Guidance Document for Field Staff on Hazardous Waste and Solid Waste
Appendix C	Guidance Document for Field Staff on Manhole Water and Sediment Removal
Appendix D	Notice of Intent

PLAN CERTIFICATION

I Certify under penalty of law that this document and all attachments were prepared under my direction or supervision in accordance with a system designed to assure that qualified personnel properly gather and evaluate the information submitted. Based on my inquiry of the person or persons who manage the system or those persons directly responsible for gathering the information, the information submitted, to the best of my knowledge and belief, is true, accurate, and complete. I am aware that there are significant penalties for submitting false information, including the possibility of fine and imprisonment for knowing violations.

Name and Title: _	
Date: _	

CONTACT INFORMATION

Plan Retained at Address: 280 South Locust Street

Pomona, California

Contact and Mailing Address: Masood H Choudhury

Environment Management, West Verizon Svc. Organization Inc. 280 South Locust Street Pomona, CA 91766

Fax Number: 909.628.3380

24 Hour Emergencies: 1.800.386.9639 (Option #2)

Primary Contact Name: Masood H Choudhury

Primary Contact Phone: 909.613.1553

Alternate Contact Name: Zachary Feingold

Alternate Contact Phone: 909.613.1554

Pollution Prevention Team

The Pollution Prevention Team (PPT) is lead by Mr. Masood H Choudhury, Verizon Environmental Manager and includes all Verizon staff authorized and trained in the proper discharge of water from underground structures. Members of the PPT are responsible for developing the Plan and assisting in its implementation, compliance, and revision. Verizon field technicians are trained by other PPT members in the policies and produces of this PPP. Before working in underground structures, field technicians are properly trained to understand the importance of maintaining overall environmental stewardship of their workplace.

1.0 Introduction

1.1 General Overview

The State of California Water Resources Control Board has regulatory authority for the for the protection of water quality under the US Federal Clean Water Act of 1972. The California Water Resources Control Board may issue NPDES permits for the legal discharge of pollutants to surface waters of the United States. The State of California Water Resources Control Board has developed a National Pollutant Discharge Elimination System (NPDES) Permit for Discharges from Utility Vaults and Underground Structures to Surface Waters (General Permit CAG990002). The State board allows utilities to apply for coverage under the General Permit with each Regional Water Quality Control Board (Regional Board) in which they have discharges to surface waters. Utilities must develop and implement a Pollution Prevention Plan (Plan) which includes Pollution Prevention Practices (PPP) designed to prevent or control the discharge of pollutants. The General Permit also requires utilities to develop and submit an annual monitoring report from representative number of utility vaults and to submit this report to each appropriate Regional Board.

Verizon, alike other utility providers within California, must discharge water from utility manholes, vaults, and other sub surface structures as a result of storm water inflow, subterranean seepage, inflow of other surface waters and/or condensate from air conditioning units. Discharges of this nature are a routine part of network operation and maintenance.

Vaults and underground structures may have small quantities of pollutants present due to the normal operation of equipment and roadway runoff. Numeric effluent limitations for pollutants from utility vaults and underground structures are not established.

This PPP outlines the procedures and precautions that Verizon will follow to insure that water discharged from manholes, utility vaults and other sub surface structures do not degrade the quality of receiving surface waters.

1.2 Purpose

The PPP covers short term intermittent discharges of pollutants to surface waters by Verizon. The procedures discussed within this PPP are to insure that any pollutant concentrations in discharge do not result in a violation of any applicable water quality objective, or the degradation of receiving waters.

The PPP will also insure that discharges do not cause acute or chronic toxicity to receiving waters. The PPP is designed to comply with Best Available Technology and or Best Control Technology (BAT/BCT) to ensure compliance with Water Quality Standards. This PPP shall be amended whenever there is a change in construction, operation, or maintenance procedures. Any PPP amendment(s) should incorporate BAT/BCT and compliance with Water Quality Standards. It shall also be amended if deemed in violation of any conditions of this General Permit or has not achieved the general objective of controlling pollutants of discharges to surface waters. The amended

PPP shall be submitted to the appropriate Regional Water Quality Control Board. Any amendments shall be certified by Verizon.

1.3 Types of Discharges

Discharges covered by this PPP all originate as water trapped in sub-surface structures. These sub-surface structures can be broken into two distinct types, "dry" and "wet" structures. Both types of structures warrant authorized discharges and are related to Verizon's telecommunication network.

Overall, ten years of case studies have shown that internal maintenance and upgrades have reduced the overall amount of purge water from dry and wet structures to average amounts of less than 10 gallons, while the vast majority of these structures remain completely dry.

1.3.1 Wet Structures

Wet structures include manholes, vaults, hand holes, underground spaces (containing cables, cable connections, and signal enhances). Water that accumulates in these spaces will remain there until a worker must enter. The amount of discharge that must be released is dependant upon the dimensions of the structure and the depth of the water trapped within the structure. Typically, handholes vary in discharge volume from about 15 to 50 cubic feet, whereas but not limited to, manhole discharge volume are between 80 to 500 cubic feet. Most structures are of a size configuration that would not hold the maximum allowable purge volumes. Internal Verizon training programs and procedures insure that purge volumes remain below the maximum allowable volumes.

The water in wet structures is generally the result of trapped water from storm runoff, irrigation runoff and/or groundwater seepage. Typically, water from wet structures can contain trace amounts of hydrocarbons, oil and grease, fertilizers, organic matter, and other natural and artificial pollutants. Such pollutants are consistent with common storm and irrigation runoff events.

The normal operations within substructures do not produce contaminants. Sometimes repair or installation procedures may involve soldering to make electrical connections. These activities have the potential to add insoluble lead or other inorganics traces to the floor of structures. Verizon staff are trained to minimize and mitigate environmental impacts while conducting routine work tasks.

Other pollutants occasionally encountered that may effect the quality of water removed from wet structures include byproducts from microbial activity, silt, materials from illegal dumping by the public, and insoluble solids from surface runoff.

1.3.2 Dry Structures

Dry structures are usually climatically controlled spaces that contain switchgear, computers and electronics which are sensitive to environmental factors such as heat and moisture. Dry structures are usually air-conditioned to control equipment temperature

and humidity. Air-conditioning equipment generates water condensate from the air that must be discharged. To keep dry structures free of excess moisture they are usually equipped with a sump that allows water to seep into the ground. Most dry structures have automatic sump pumps that actuate when the amount of accumulated water exceeds a given overflow level; the sump water is then discharged from the dry structure.

1.4 Scheduled and Unscheduled Discharges

The majority of discharges from wet structures are unscheduled. A discharge is only warranted when a repair or maintenance crew arrives onsite to discover standing water inside the structure. Due to safety and logistical concerns, Verizon crews must remove the water.

The procedures used for field screening of trapped water prior to discharge is designed to allow workers to quickly determine if they can pump and release water from the structure to complete their tasks. Due to the critical nature of telephone communication repairs, work crews often have short deadlines to restore service. The screening procedure must be compatible with the public's business and economic needs.

Repairs are significantly delayed if water cannot be discharged due to the presence of pollutants. The field crew is instructed to call their supervisor and/or the Verizon environmental group for immediate assistance when water fails field screening. Depending on the nature of the contamination, there are several prearranged contractors available to remove and properly dispose of the contaminated water.

Unscheduled discharges from dry structures are less in volume than wet structure discharges. Dry structure discharges fluctuate depending on weather conditions. Provided the dry sub structures are kept clean, dry structure discharges should be of adequate quality to have no significant effect on the quality of surface receiving waters. Representative sampling of dry structure discharges is to be part of the "Case Study Monitoring Plan" required by the general permit conditions.

1.4.1 Scheduled Discharges

Scheduled discharges from wet or dry structures are capable of control by the same methods described under Section 2.2 and 2.3 of this document

1.4.2 Reservoir Discharges

Reservoir discharges from wet or dry structures are capable of control by the same methods described under Section 2.2 and 2.3 of this document

1.4.3 Emergency Discharges

Emergency discharges from wet or dry structures are capable of control by the same methods described Section 2.2 and 2.3 of this document

In emergencies where service outages require intermediate attention the environmental department will select the fastest method to free the structure of water rather than the most cost effective.

In cases of wide spread disaster, Verizon will activate the Emergency Operations Center (EOC) for California. Environment specialists in communication with the EOC will expedite, prioritize, and provide material resources necessary to handle multiple sites.

In emergency situations involving an immanent threat to human life or substantial property lossfield personnel have the authority to take whatever action is necessary to relieve the immediate threat including discharge of unscreened water. If practical, a sample of the discharged water would be taken and retained for screening. Telephone reports are to be provided to Verizon Environmental Management at the earliest possible opportunity, but NOT to exceed 24 hours of any unscreened emergency discharge. Fax a written report that details the nature, estimated quantity, and circumstances of the emergency discharge are to be submitted to Verizon Environment Management following the verbal report.

2.0 PPP Procedures

2.1 When to Apply

The PPP only applies to water discharged to storm drainage systems, surface water, and/or land. The PPP is to be used only for short term intermediate discharge of water from manholes, hand holes, and utility vaults which must be drained to allow for work to safely proceed. The plan also addresses the control of pollutants discharged from automatically pumped sumps in vaults and other subsurface structures that must be kept free of water.

The PPP does NOT apply to discharges from:

- > Discharges from vehicle and equipment washing
- > Runoff or discharge from vehicle maintenance
- Groundwater cleanup activities by utility companies.
- Utility service construction activities
- Discharges by utility companies that are dischargers and/or co-dischargers under Urban Area-wide Storm Water Permits
- Discharges to a sanitary sewer
- Building or property cleaning
- > Facilities with existing NPDES permits

2.2 Pollution Prevention Practice (Wet Structures)

Verizon discharge procedures are detailed in Appendices A through C and must be followed when pumping water trapped in manholes or other underground structures to surface or storm drainage systems.

Failures of Verizon employees, to follow the screening and pumping procedures are not only a breach of Verizon policy, but are a violation of Federal and state law.

In the unlikely event that a single discharge **exceeds 50,000 gallons** of water, immediately notify the Verizon Environment Management 800 phone number. Field crews are to use the rated capacity of the pump and duration of pumping to determine when more than 50,000 gallons of water have been pumped. Verizon Environment Management will notify the local regulatory agency(s) having jurisdiction within 24 hours of discharges exceeding 50,000 gallons. This 24-hour notification is a requirement of the utility company general discharge permit General Permit CAG990002 (Order Number: 2006-0008-DWQ).

2.2.1 Screening Prior to Water Removal

Screening procedures summarized here are found in detail in Appendix A (*Verizon Manhole Waste Water Practice 122-622001*). Verizon uses two methods of screening, first human sensory/visual evaluation and secondly wastewater classifier strips. The strips are a product of J.V. Manufacturing Co. Inc. and distributed under the name *SPILLFYTER WasteWater Classifier*.

The SPILLFYTER Waste Classifier strips constitute the best available technology (BAT) economically achievable and best conventional pollutant control technology (BCI) to reduce pollutants and any more stringent controls necessary to meet water quality standards, as called for in the SWRCB Water Quality Order 2006-0008-DWQ. SPILLFYTER Waste Classifier strips also satisfy Sections 301 and 402 of the Clean Water Act. The current strip configuration tests for the presence or absence of:

- Petroleum product and organic solvent risk(s)
- lodine, bromine, chlorine risk(s)
- Nitrite risk
- Nitrate risk
- > Fluoride risk
- Oxidizer Risk
- Acid/base risk

If the manhole is found to contain sediment, first it is assessed to determine if work may resume without the need to remove. If sediment is present and must be removed, Verizon Environment Management shall contract an outside hazardous material removal vendor to profile and dispose of the sediment in a manner compliant with Title 27 of the California Code of Regulations. Verizon policy is to avoid the deliberate pumping of water with high concentrations of un-dissolved solids into the storm water drainage system.

2.2.2 Water Fails Screening

Water Screening Fails Due to NON-Hazardous Contaminants

Water fails screening because of non-hazardous contaminants such as sewage trash, mud, silt, garbage, and/or odor. This circumstance is to be handled by the workgroup. The supervisor of the workgroup will be responsible for the oversight and proper disposal of the material through one of the following two approved methods.

1) A licensed sanitary waste disposal company can be used to pump out the manhole and transport/dispose of the wastewater;

2) Pump the contaminated water into a properly labeled temporary storage container (e.g. Baker Tank) while work is completed, then immediately after completing the job, return the water to the underground structure.

Water Screening Fails Due to Contamination with Hazardous Contaminants

In the rare event that the water screening fails either the human sensory/visual evaluation and/or the wastewater classifier strip test the following measures shall be deployed.

- A telephone call will be made immediately telephone call to the Verizon Safety, Health and Environmental (SH&E) Hotline on 1-800-386-9639, option number 2. Verizon Environment Management will be responsible far arranging disposal of the contaminated water using one of the appropriate approaches listed below.
 - 1) A licensed hazardous waste hauler will be contacted to transfer and dispose the water/sediment under manifest to an approved disposal site;
 - 2) Obtain a licensed operator of a portable water treatment system with a current NPDES permit issued by the Regional Water Quality Control Board having local jurisdiction. The contractor will mobilize the water treatment system at the site of the manhole. After the water has been property treated, the water will be discharged under the contractor's permit(s).

2.3 Pollution Prevention Practice (Dry Structures)

Pollution Prevention Practices for Dry Structures apply to any structure with an automatic or manually actuated sump pump that discharges water to the surface; except for the listed exclusions listed within Section 2.2. Locations that discharge to sanitary or industrial sewer systems are exempt from the permit requirements.

A representative sample of environmentally controlled vault discharges will be included in the Utility Vault Monitoring Plan devised for Verizon. These sampling results will be used as a screening tool to determine the range of concentrations of contaminants, if any, being discharged by these automatic sump pumps.

3.1 Possible Pollution Sources

Possible Pollution Sources

The majority of the dry and wet structures are located within public areas. Verizon underground structures are located in roadways, parking lots, and right-of-way zones. These Verizon structures could become subject to spills from materials kept onsite. All Verizon materials stored onsite are kept and maintained in accordance with all local, state, and federal requirements.

A common list of materials used is shown below. There have been no significant spills or leaks within the past three years.

Vault Location or TypeSignificant Potential SourceWet or DryDiesel Fuel Number 2DryLead Acid BatteriesDryLead Calcium BatteriesWetStandard Environmental Risk Associated with Roadways and Areas in the Pubic Domain

<u>Table 1 - Potential Vault Pollutant Sources</u>

3.2 Measures and Controls

Verizon staff ensure that internal procedures and training sessions maintain a high level of environmental awareness. Every facility maintains environmental records, practices spill prevention and response, and proper water discharge measures.

Staff are trained to be a guardian of effective housekeeping procedures for their individual facility and work areas. Internal procedures include, but are not limited to:

- 1) Use good housekeeping in order to reduce the amount of waste stored at a site.
- 2) Return unopened containers to the manufacturer whenever possible.
- 3) Try to reduce the amount of waste created through careful handling and efficiently use of materials. Recycle and reuse products whenever possible.
- 4) Make sure that any wastes requiring special handling are identified in a manner that everyone working in the area knows how to safely use, manage, and store the substance.
- 5) Never mix wastes or chemicals.

- 6) If you need advice on disposing of any waste, contact your regional Environmental Affairs staff member or call the Verizon Safety, Health and Environmental (SH&E) Hotline on 1-800-386-9639, option number 2.
- 7) If you need advice on disposing of a hazardous waste, or have any suspicion that something may be hazardous or regulated, call Verizon Safety, Health and Environmental (SH&E) Hotline on 1-800-386-9639, option number 2.
- 8) Do not bring household hazardous wastes from home into the Verizon workplace.

Formal Verizon procedures for Hazardous and Solid Waste (Document 8211) and Manhole Water and Sediment Removal (Document 8517) are included in Appendix B.

3.3 Spills and Reporting

Verizon field technicians are properly trained and equipped with materials needed to immediately handle a common spill or leak of hazardous materials. If the leak or spill were of significant size, Verizon would retain a local emergency response vendor.

Verizon field technicians must call their supervisor and/or the Verizon Safety, Health and Environmental (SH&E) Hotline on 1-800-386-9639, option number 2 to report a spill or leak of hazardous pollutants. Additionally, spills shall be reported to the appropriate local agency, such as the fire department, to assist in cleanup at their discretion. A spill containing oil of reportable quantity (greater than 42 gallons) must be reported to the California Office of Emergency Services 800.852.7550 and the National Response Center at (800) 424-8802.

APPENDIX A

Guidance Document for Field Staff on Manhole Waste Water



Manhole Waste Water

Contents	Subject	Page
	1. General 1.1 Purpose	2 2
	1.2 Filing Instructions and Supersedures1.3 Responsibility1.4 Disclaimer	2
	2. Overview2.1 Introduction2.2 Background2.3 References	3
	3. Waste Water Test Kit 3.1 Contents	 4
	4. Test Kit Use 4.1 Instructions for Use	 5
	5. Contaminated Waste Water5.1 Introduction5.2 Disposal Contractors	
	 5.3 Uniform Hazardous Waste Manifest 5.4 Record Keeping 5.5 Verizon Area Environmental Compliance 	8 8
	5.6 Disposal Process	

1. General

1.1 Purpose

This practice provides instructions regarding:

- Use of the Waste Water Test Kit.
- Proper disposal of contaminated waste water.

1.2 Filing Instructions and Supersedures

File this practice in numerical order in your Verizon Telephone Operations practices set.

This practice supersedes and cancels:

- All policies, procedures, general instructions, letters, and memoranda which address this subject.
- Any document which provides information contrary to the information contained in this practice.

1.3 Responsibility

This practice was published by the Verizon Telephone Operations Administrative Services Department. For more information about this practice, contact the Headquarters Safety and Environmental Compliance Department.

1.4 Disclaimer

This practice was prepared solely for the use of Verizon Telephone Operations. It must be used only by its employees, contractors, customers and end users, when installing, operating, maintaining, and repairing Verizon Telephone Operations' equipment, facilities and services. Any other use of this practice is forbidden. The information contained in this practice may not be applicable in all circumstances and is subject to change without notice. By using this practice the user agrees that Verizon Telephone Operations will have no liability (to the extent permitted by applicable law) for any consequential, incidental, special, or punitive damages that may result.

2. Overview

2.1 Introduction

Guidelines set forth in this practice must be followed in order to:

- Protect the safety and health of Verizon employees and the general public.
- Protect the environment from any damage resulting from contaminated waste water.
- Ensure that Verizon Telephone Operations is in compliance with all applicable environmental regulations.

2.2 Background

Water that seeps into vaults, manholes, and other underground structures may be contaminated with hazardous substances. Sources of contamination include:

- Leaking underground storage tanks.
- Leaking pipelines.
- Leaks or spills from local industry.
- Waste that was disposed of improperly.

Federal, state, and local environmental regulations prohibit pumping and discharging contaminated water:

- Into a storm drain, ditch, or other conveyance.
- Into a creek, stream, or other body of water.
- Onto a roadway.
- Onto the ground.

2.3 References

For additional information related to this practice, see Verizon Telephone Operations Practice 628-025-016, Underground Manholes – Testing and Verification Procedures.

3. Waste Water Test Kit

3.1 Contents

The following chart lists items contained in the Waste Water Test Kit.

Description of Item	Item ID
Complete Waste Water Classifier Kit	581020
Waste Water Classifier Test Strips (20)	581021
Laminated Color Chart	581022
Plastic Box for Kit Contents	581023
Roll of Synthetic Thread	581024

4. Test Kit Use

4.1 Instructions for Use

Use the Waste Water Test Kit to test the water found in vaults, manholes, and other underground structures before pumping the water from the structure.

The following chart outlines the waste water test procedure.

Step	Using the Waste Water Test Kit			
1	Test and ventilate the manhole as described in Verizon Telephone Operations Practice 628-025-016.			
2	 Enter the following in the test log (see the chart below): Date of the test. Time of the test. Manhole number or location address. Your name or employee number. 			
	If You Are In	Then You Must Use		
	Any location other than California	Form 90005280, Waste Water Test Log		
	California	Form 90006213, Test Log – Manhole and Underground Vault		
3	Remove one test strip and the spool of twine from the test kit container.			
4	Run twine through the hole in the test strip and secure.			
5	Cut the twine to an appropriate length to allow the test strip to reach the bottom of the manhole.			
6	Put on gloves or have a rag/paper towel available for holding the strip.			
	CAUTION: Because the waste water may be contaminated, avoid touching the test strip after it has been in the water.			

(continued)

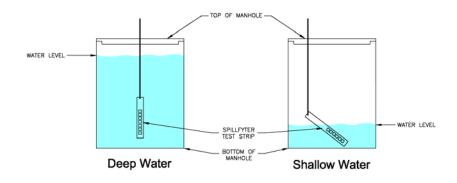
4.1 Instructions for Use, continued

Step Using the Waste Water Test Kit

7 Lower the test strip into the manhole water, ensuring that all the test indicators are covered with water.

NOTE: In deeper water, stratification may occur.

Lower the test strip well into the water to
ensure that test indicators are exposed to the
entire volume of water.



- Remove the test strip from the manhole and shake it to remove excess waste water. Do not touch the test strip to your bare skin.
- $\,\,9\,\,$ $\,$ Examine the test strip for visible evidence of contamination.

NOTE: Heavy oils can coat the test indicators and mask any color changes, but the color changes will be visible.

If There is	Then		
Visible evidence of contamination	• Enter <i>P</i> (for Present) in the test log under Visible Risk.		
	Contact your supervisor.		
	•	Do not pump the manhole.	
No visible evidence of contamination	•	Enter <i>NP</i> (for Not Present) in the test log under Visible Risk.	
	•	Proceed with the test.	

(continued)

4.1 Test Kit Use, continued

4.1 Instructions for Use, continued

Step	Using the Waste Water Test Kit					
10	Compare the test indicators to the color chart provided in the Waste Water Test Kit, or use the guide printed on the test strip.					
	If for Test Number(s)	The Test Indicator Shows	Then			
	1 (Acid/Base Risk) Strong Acid OR Strong Base OR 2-5 (Other Tests) Any risk is present		• Enter <i>P</i> (for Present) in the appropriate column in the test log.			
			 Contact your supervisor 			
			 Do not pump the manhole. 			
	1 (Acid/Base Risk)	Moderate Acid, Weak Acid, Neutral, OR Moderate Base	Enter NP (for Not Present) in the appropriate column in the test log.			
		AND	Proceed with pumping			
	2-5 (Other Tests)	No risk is present	the manhole.			

5. Contaminated Waste Water

5.1 Introduction

All contaminated waste water must be disposed of according to federal, state, and local environmental regulations. In some cases, a report must be filed with the regulatory agencies. Failure to do so may result in substantial fines and/or penalties.

Contact the Verizon Area Environmental Compliance staff for further details on the disposal of contaminated waste water.

5.2 Disposal Contractors

All vendors/contractors used for transport, storage, and/or disposal of contaminated waste water must be:

- Permitted by federal and state environmental regulatory agencies.
- Approved Verizon contractors.
- Operating under a current contract or general agreement.

Contact the Verizon Area Environmental staff for a list of approved contractors.

5.3 Uniform Hazardous Waste Manifest

Veriz facili

All waste water classified as hazardous that is being transported from a Verizon facility (including a manhole) to a vendor recycling or disposal facility must be accompanied by a Uniform Hazardous Waste Manifest.

5.4 Record Keeping

Environmental regulations require that copies of all shipping documents and manifests be retained by the generator.

- Send a copy of all manifests and shipping documents to the Verizon Area Environmental Compliance staff.
- Keep a copy of all manifests and shipping documents in a permanent file.

5.5 Verizon Area Environmental Compliance Staff

The Verizon Area Environmental Compliance staff is responsible for:

- Staying abreast of federal, state, and local environmental regulations.
- Corresponding with regulatory agencies concerning environmental activities.
- Maintaining records for all hazardous waste activities.
- Locating approved hazardous waste disposal contractors.

Forward copies of all information with environmental implications to the Area Environmental staff, including:

- Environmental permits.
- Correspondence with environmental regulatory agencies.
- Shipping documents/Uniform Hazardous Waste Manifests.

5.1 Contaminated Waste Water, continued

5.6 Disposal Process

The following chart defines the process and responsibilities associated with contaminated waste water in manholes, vaults, and other underground structures.

Stage	Who	What	
1	Employee who discovers the contamination	Contacts supervisor. Does not pump the contaminated waste water.	
2	Outside Plant Supervisor	Contacts the Verizon Area Environmental Compliance staff:	
		 For disposal instructions. 	
		 For a list of approved vendors. 	
		 To ensure that all reporting requirements are met. 	
3	Environmental Staff	 Provides technical guidance on disposal requirements. 	
		 Provides a list of approved vendors. 	
		 Contacts appropriate regulatory agencies, if necessary. 	
		 Contacts Risk Management to determine whether Verizon will pursue reimbursement from the source of the contaminations. 	
4	Outside Plant Supervisor	 Oversees the pumping and removal of contaminated waste water. 	
		 Maintains a copy of all disposal records in a permanent file. 	
		 Forwards a copy of all disposal records to the Area Environmental staff. 	
5	Environmental Staff	Maintains permanent disposal records.	

APPENDIX B Guidance Document for Field Staff on Hazardous Waste and Solid Waste



Hazardous and Solid Waste - Document 8211

General Information

Every industrial or commercial facility creates solid waste, as does every person and household. Solid waste includes everything from food scraps or disposable packing to wastewater sludge or used hazardous chemicals.

It is important to reduce the amount of waste we create. Once a material or product is paid for, it is economical to reuse it, or to use it as efficiently as possible, before throwing the material away or replacing it.

Industrial waste, both hazardous and non-hazardous, has high disposal costs. Companies have for pay for pickup and disposal of used oil, spent solvents, etc. Even domestic non-hazardous trash requires labor to collect and handle the trash, as well as tax dollars to finance the public collection and disposal system (usually landfilling). As existing landfills continue to fill up, towns, cities and counties find it more expensive to dispose of the normal trash that is put in the garbage.

Verizon's Environmental Affairs Organization (EAO) is responsible for managing all hazardous and regulated waste generated by Verizon's operations. This information sheet has been prepared to provide you with a basic overview of solid waste and hazardous waste rules.

Regulatory Requirements

There are varying rules for managing different types of solid waste. Under federal regulations, it must be determined whether any waste created at a facility is classified as "hazardous waste". There are specific rules that must be followed when storing, handling and disposing of hazardous waste. If unsure whether there is hazardous waste at a location, ask a supervisor or contact a regional <u>Environmental Affairs staff</u> member or contact the 24-Hour Safety, Health and Environmental (SH&E) Hotline on 1-800-386-9639.

Many types of solid waste may require special handling, such as residues from spill cleanups (used oil absorbent material), spent degreasers, used oil, oil filters, outdated chemicals, PCBs (capacitors, fluorescent light ballasts), batteries, mercury relays, lead, and other metal-containing materials. Before disposing of any of these, contact Environmental Affairs for guidance.

Under federal and state regulations, a waste is considered "hazardous" if it is specifically listed in the regulations, or if it is *ignitable, corrosive, reactive,* or *toxic*. Your supervisor or Verizon Environmental Affairs staff member can help you in determining whether a particular material is a hazardous waste.

In order to be hazardous waste, a material first has to be considered a "waste". Materials that will be recycled or reused are not wastes. Outdated chemicals, or cleanup residue from chemical spills, may be hazardous waste. Any facility where hazardous waste is created is called a "hazardous waste generator".

You should try to keep the amount of hazardous waste generated at your facility as small as possible. Hazardous waste is expensive to dispose of, and the more you generate, the more regulatory requirements you have to meet. You should also limit the amount of time hazardous waste is stored at your location. Regulations require most generators to ship their hazardous waste off site within 90 days, using licensed transporters and disposal firms.

Some state and local regulations are more stringent than the federal rules. Contact the regional <u>Environmental Affairs staff member</u> for the requirements in your area.

What you need to do:

- 1. Use good housekeeping to reduce the amount of waste stored at a site. Return unopened containers to the manufacturer whenever possible.
- 2. Try to reduce the amount of waste created through careful handling of materials and efficiently using products. Recycle and reuse products whenever possible.
- 3. Make sure any drum that contains hazardous waste is clearly labeled, kept closed, and is not leaking. Inspect drums on a weekly basis and document the inspection.
- 4. Make sure that any wastes requiring special handling are identified, and that everyone working in the area knows how to manage them. This applies to any chemicals, degreasers and petroleum products.
- 5. Never mix wastes.
- 6. If you need advice on disposing of any solid waste, contact your regional Environmental Affairs staff member or call the Safety, Health and Environmental (SH&E) Hotline on 1-800-386-9639, option 2.
- 7. If you need to dispose of a hazardous waste, or something that you think may be hazardous or regulated, call Verizon's 24-Hour SH&E Hotline at: 1-800-386-9639, option 2.
- 8. Don't bring household hazardous wastes from home into your workplace.
- 9. There are civil and criminal penalties for failure to promptly report spills that contaminate; <u>if in doubt, report it</u> by calling the Verizon 24-Hour SH&E Hotline at 1-800-386-9639, option 2.

24-Hour Safety, Health and Environmental Hotline 1-800-386-9639, option #2

THIS DOCUMENT WAS REVIEWED IN SEPTEMBER 2008

InfoPoint® Document services brought to you by the Verizon Safety, Health, and Environment Organization

APPENDIX C

Guidance Document for Field Staff on Manhole Water and Sediment Removal



Manhole Water and Sediment Removal – Document 8517

General Information

Various contaminants may accumulate in a manhole such as petroleum products, lead and sewage. Certain precautions should be taken in order to protect you and the environment from these contaminants.

Regulatory Requirements

Discharge of contaminated water or sediment onto the street, into a storm drain or into the environment is prohibited by law.

Caution

Do not pump water from a manhole if the manhole water appears to be contaminated with materials such as sewage, petroleum (oil, gasoline, diesel) or other chemicals. Immediately contact your supervisor and the **Safety, Health and Environmental Hotline at 1-800-386-9639**. Choose option 2 to report the incident. An Environmental Affairs staff member will coordinate the appropriate response. For additional information on this subject, refer to the Manhole Water & Sediment Removal Practice, National Operation Doc. No.: 2001-00690-OSP, issued 11/2/2001.

Manhole de-watering Procedures

Purging, Ventilation and Testing of Manholes

Before you start work in a manhole, you must adhere to the procedures outlined in Verizon's practice for purging, ventilating, and testing manholes. In Virginia, you must also comply with the state OSHA plan titled "VA Confined Space Standard for the Telecommunications Industry." Refer to SAF-100-006, Appendix A, for specific requirements associated with confined space procedures for the State of Virginia.

Unusual Conditions

After the manhole has been purged and tested, you must assess its contents to decide if it is safe to work in the manhole. As you assess the manhole, take special notice of anything unusual, such as exceeding the lower explosive limit (LEL), or the presence of sewage, gasoline or any other contaminants that could make the manhole unsafe. If you have reasons to believe it is unsafe to work in the manhole, do not enter or pump the manhole. Rather, you must immediately contact your supervisor and the Safety, Health and Environmental Hotline at 1-800-386-9639.

Manhole Surface Shines

If you notice a sheen (rainbow) or small surface contamination from roadway runoff, use absorbent pads or Imbiber Beads Pillows to remove the sheen. You can obtain the pads or pillows through the Outside Plant Products Catalogue using PID/SIS# 000986679 in the east and #912149 in the west. After the sheen has been removed, the manhole may be de-watered. Place used pillows into a plastic bag and bring them back to the garage or your work location for disposal. Training videos are available to indicate how the pillows are to be used. Contact the video library at 1-800-386-9639, option #6 to obtain copies of the training videos.

De-watering and Sediment Removal

Prior to dewatering the manhole, ensure that the pump is raised at least 3 inches above the manhole sediment. If the pump has been retrofitted with a device that automatically elevates the pump 3 inches above the sediment; you may lower the pump to the bottom of the manhole and start pumping. The 3-inch rule does not currently apply in CA and HI due to state discharge permit restrictions. In these

locations you must follow Manhole Waste Water Practice 122-22001 and Batteries CO & Remote Installation & Maintenance Practice 628-025-016. If during the manhole pumping you notice sediment being discharged, stop pumping at once and raise the pump before continuing to pump. After the manhole has been dewatered, you need to assess the sediment and decide if you can work in the manhole without the need to remove it. The first preference is to work around the sediment. This can be achieved by moving the sediment away from plant equipment or by using a work platform. There is no regulatory or corporate requirement to remove the sediment. If you can work with the sediment in place, no further action is required. If the sediment obstructs plant equipment and must be removed, have your supervisor contact the SH&E 24-Hour Hotline on 800-386-9639 to arrange for sediment testing and removal.

For non-emergencies, the manhole sediment must be sampled before any sediment removal is done. If you need immediate access to the manhole, the cost associated with immediate removal of sediment will be charged back to the requesting department. SH&E will absorb the cost of testing and removing only sediment considered to be hazardous waste. Sediment that tests as non-hazardous can be removed by an OSP general contractor.

What you need to do:

- 1. Purge, test, and ventilate the manhole according to the procedures outlined in the company practices.
- 2. Inspect the manhole and check for anything unusual, such as odors, leaks, sewage or petroleum contamination.
- 3. If the water is clean, pump the water by lowering the pump 3 inches above the manhole sediment. (Must follow local practices in CA & HI).
- 4. If you see sheen (rainbow) on the surface of the water, use absorbent pads or Imbiber Beads Pillows to remove it. Place the used pillows in the plastic bags provided and bring them back to the garage or your work location for disposal. Then you may proceed to pump the manhole as explained in item 3.
- 5. If more severe petroleum contamination exists call the SH&E 24-Hour Hotline.
- 6. If sediment does not obstruct plant equipment, complete the work with the sediment in place.
- 7. If sediment hinders work and must be removed, have your supervisor contact the SH&E 24-Hour Hotline to arrange for sediment testing and removal.

24-Hour Safety, Health and Environmental Hotline 1-800-386-9639, option #2

THIS DOCUMENT WAS REVIEWED IN SEPTEMBER 2008

InfoPoint® Document services brought to you by the Verizon Safety, Health, and Environment Organization

APPENDIX D

Notice of Intent

ATTACHMENT B - NOTICE OF INTENT FORM

NOTICE OF INTENT (NOI)

WATER QUALITY ORDER NO. 2006-0008-DWQ

STATEWIDE GENERAL NATIONAL POLLUTANT DISCHARGE ELIMINATION SYSTEM (NPDES) PERMIT FOR DISCHARGES FROM UTILITY VAULTS AND UNDERGROUND STRUCTURES TO SURFACE WATERS OF THE UNITED STATES GENERAL PERMIT NO. CAG990002

I. NOTICE OF INTENT	STATUS (See In	nstructions)				
MARK ONLY ONE ITEM	1. ☐ New Discha	rger 2.5 Change	of Informati	ion – WDID#	1000	Occaso)
II. OWNER/OPERATO A. Name						
VERIZON CA		MORPORATI		Owner/Opera 1. City 4. Gov. Co	tor Type (2.☐ Co	Check One)
C. City Chino G. Contact Person	D	County	25 5	E. State		F. Zip Code
ADDITIONAL OWNERS	iourlinura 1	Title	ental	Mgr	I. Phon	5-613-15
II. BILLING ADDRESS Send to:	(Enter information o	nly if different from	n above)			
☐ Owner/Operator ☐ Other	A. Name C. Mailing Address			Title		3
D. City	E	County .		F. State		G. Zip Code
V. RECEIVING WATE	R INFORMATION					
A. Receiving water(s): ELL LIVE C. Regional Water Quality Cor List all regions where disch	otrol Board(s) where dis	Describe the types Charge sites are to proposed, i.e. Region	mear	n, creek	· VOA	7 sparueto
LAND DISPOSAL/R						***************************************
The State Water Resources C wastewater where practical. Y Order.	ontrol Board's unter me	hts authority encou ule out this alterna	rages the di tive prior to a	sposal of waste any discharge t	water on o surface	land or re-use of water under this
is land disposal/reclamation fe	asible?	⊠ No				
f Yes, you should contact the explain: Swort term	Regional Water Board.	This Order does n	ot apply if th	ere is no discha	arge to su Y≋⊝ @(∆	rface waters. If No,
I. VERIFICATION			Ú		J)
Have you contacted the appropall not violate prohibitions or o	oriate Regional Water B rders of that Regional V	oard or verified in t	he approprie ⁄es	ate Basin Plan t	hat the pr	oposed discharge

ORDER NO. 2006-0008-DWQ NPDES NO. CAG990002 VII. TYPE (Check All That Apply)

Electric Natural Gas Telephone Other:

VIII. POLLUTION PREVENTION PRACTICES PLAN INFORMATION

1			··· O: (IIIA II OII		
VERIZE	IN CALIFO	ugg dreask	B. Contac	ct Person	
A.	Company Name	· -	Maio	of Ehoodhury	
2849	FICUS 54	reet	Envisament Manager		
C. Street A	ddress Where Pl	AN is Located	D Title of	Contact Person	
E. City			т		COTRACT FEISON
L. City	F. County	G. State	H.	Zip Code	I. Phone
ROMOINE	LA	CA	1	8051	903.652

IX. DESCRIPTION OF DISCHARGE

Describe the discharge(s) proposed. List any potential pollutants in the discharge. Attach additional sheets if needed. TN182M1 HEAT, MAIL VOLUME

X. VICINITY MAP AND FEE

A. Have you included vicinity map(s) with this submittal?(Yes No Separate vicinity maps must be submitted for each Region where a proposed discharge will

B. Have you included payment of the filing fee (for first-time enrollees only) with this submittal? Yes No N/A)

C. Have you included your PLAN? (Ves No

XI. CERTIFICATION

* I certify under penalty of law that this document and all attachments were prepared under my direction or supervision in accordance with a system designed to ensure that qualified personnel properly gather and evaluate the information submitted. Based on my inquiry of the person or persons who manage the system or those directly responsible for gathering the information, the information submitted is true, accurate, and complete to the best of my knowledge and belief. I am aware that there are significant penalties for submitting false information, including the possibility of fine and imprisonment. In addition, I certify that the provisions of the permit, including the criteria for eligibility and the development and implementation of Pollution Rrevention Practices, if required, will be complied with."

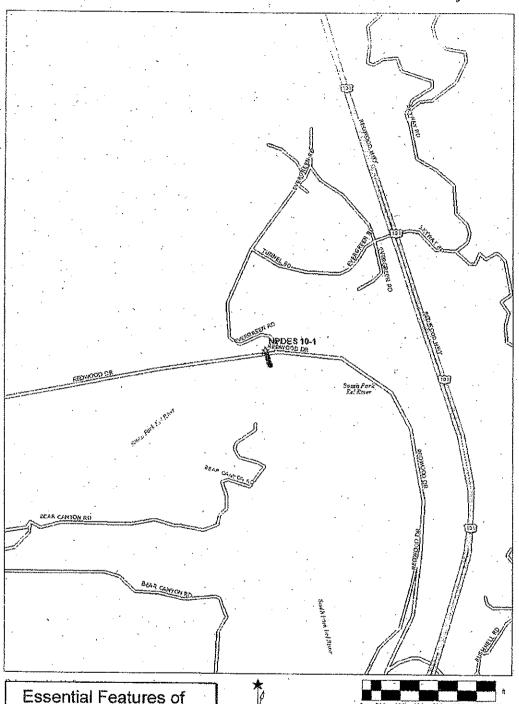
A. Printed NAMe: MASGOI HO U.DHURY B. Signature C. Date: 1 D. Title: ENVIRONMENT MANIAGEMENT

PLEASE SUBMIT THE NOI, FIRST ANNUAL FEE, PLAN AND MAP TO THE FOLLOWING ADDRESS:

> UTILITIES NOI -**NPDES UNIT DIVISION OF WATER QUALITY** STATE WATER RESOURCES CONTROL BOARD P.O. BOX 100 **SACRAMENTO, CA 95812-0100**

STATE USE ONLY

WDID:	Regional Board Office	Date NOI Received:	Date NOI Processed:					
Fee Am	ount Received:	Check #:						
\$								




Distribution System

Runoff via street gutters to South Fork of th Eel River, flowing into the Van Arsdale Reservoir.



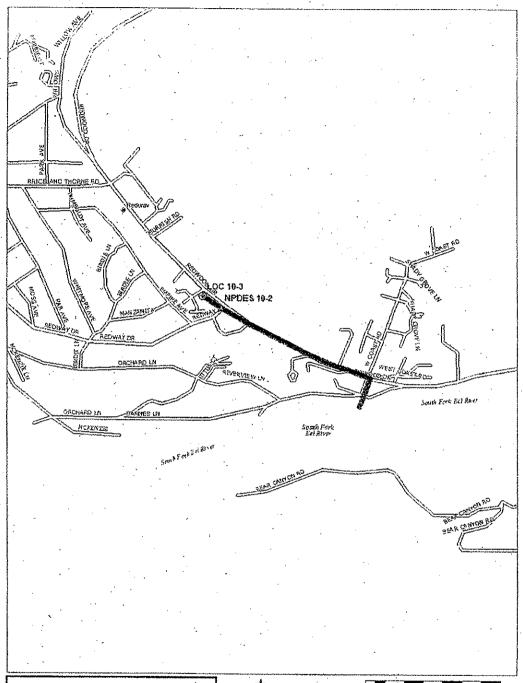
MN (15.5° E)



Region: North Coast Region (1) Location: NPDES (0-1)

As Part of 2006 Case Study






Essential Features of Distribution System

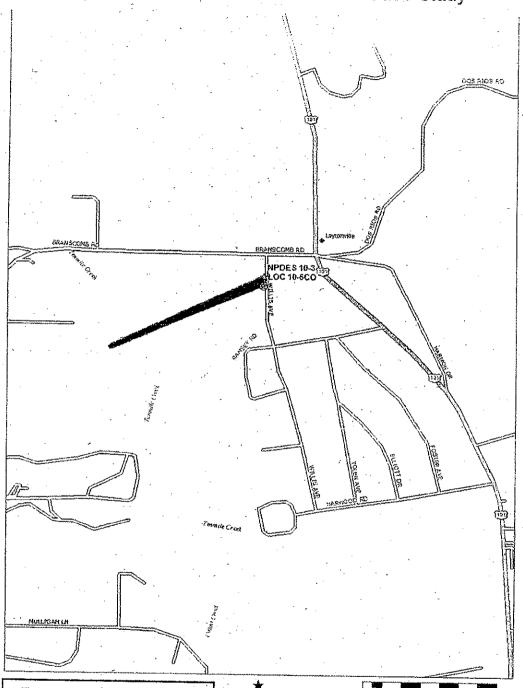
Runoff via street gutters to South Fork of th Eel River, flowing into the Van Arsdale Reservoir.





Region: North Coast Region (1)
Location: NPDES (0-2) and LOC 10-3
As Part of 2006 Case Study






Essential Features of Distribution System

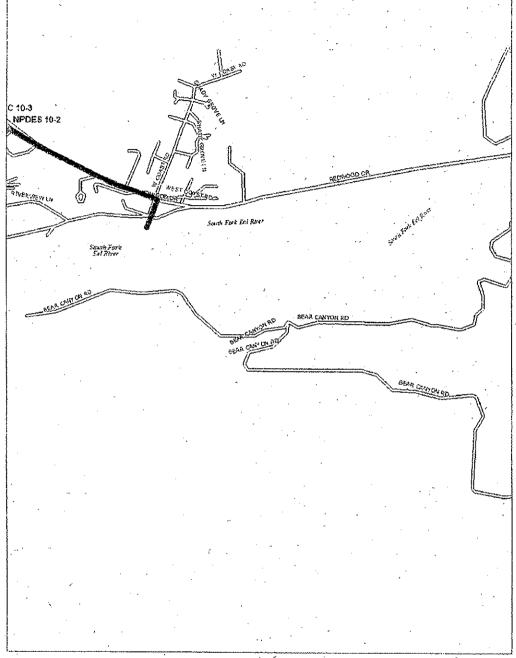
Runoff via street gutters to Ten Wile Creek, then to South Fork of the Eel River; then flowing into the Van Arsdale Reservoir.







Region: North Coast Region (1)
Location: NPDES (10-3) and LOC 10-5CO As Part of 2006 Case Study



Essential Features of Distribution System.

Runoff via street gutters to South Fork of the Eel River, then flowing into the Van Arsdale Reservoir.





Region: North Coast Region (1)

Location: NPDES 10-4

As Part of 2006 Case Study

ATTACHMENT B - NOTICE OF INTENT FORM

NOTICE OF INTENT (NOI)

WATER QUALITY ORDER NO. 2006-0008-DWQ

STATEWIDE GENERAL NATIONAL POLLUTANT DISCHARGE ELIMINATION SYSTEM (NPDES)
PERMIT FOR DISCHARGES FROM UTILITY VAULTS AND UNDERGROUND STRUCTURES TO

SURFACE WATERS OF THE UNITED STATES

GENERAL PERMIT NO. CAG990002

I. NOTICE OF INTENT STATUS	(See Instructions)		
MARK ONLY ONE ITEM 1. No	ew Discharger 2.⊡ Change o	Information – WDID# 2	POOCCOUNCÍO
II. OWNER/OPERATOR (If addition	nal ownersloperators are involve	ed, provide the information in	n a supplemental page.)
VERIZON CALIFORN	IA INCRPORATE	Owner/Operator	Type (Check One) ∴ County 3. State
B. Mailing Address MAIL CODE CA3011	4.1 POPON 72:	5	
G. Contact Person Chacoo Choudh	D. County LOS Angeles H. Title Thurranne	E. State	F. Zip Code 11708
ADDITIONAL OWNERS	31 CHOULESTING	ntai Mgr I	403-613-1355
III. BILLING ADDRESS (Enter info	rmation <u>only</u> if different from a	above)	,
Send to: Owner/Operator Other A. Name C. Mailing A	ddress	B. Title	
D. City	E. County	F. State	G. Zip Code
IV. RECEIVING WATER INFORI	MATION	<u>.</u>	
A. Receiving water(s): C. Regional Water Quality Control Board List all regions where discharge of wast) where discharge sites are local	f receiving waters affected: TOM GSEEV CIND sted (s) 1(2)3, 4, 5, 6, 7, 8, and/	Dust Poor Load
V. LAND DISPOSAL/RECLAMA	TION		A CONTRACTOR OF THE PROPERTY O
The State Water Resources Control Board wastewater where practical. You must eva Order.	's water rights authority encoura luate and rule out this alternativ	ges the disposal of wastew e prior to any discharge to s	ater on land or re-use of surface water under this
Is land disposal/reclamation feasible?	☐ Yes X No		
If Yes, you should contact the Regional Waterplain: シベイナルアツ、シッパ	ater BoardThis Order does not	apply if there is no dischar	ge to surface waters. If No.
Have you contacted the appropriate Region will not violate prohibitions or orders of that	nal Water Board or verified in the Regional Water Board? 【 XY e	e appropriate Basin Plan tha	at the proposed discharge

ORDER NO. 2006-0008-DWQ NPDES NO. CAG990002 VII. TYPE (Check All That Apply)

Electric Natural Gas Telephone Other:

VIII. POLLUTION PREVENTION PRACTICES PLAN INFORMATION

VELIZON CALIFORNIA INC. B. Contact Person
A. Company Name

A. Company Name

VERITON CALIFORNIA INC. A. Company Name ZB49 Ficus Street				B. Contact Person Mascod Enoudhury Environment Manager			
C. Street Address Where PLAN is Located				D. Title of Contact Person			
E. City Romana	F. County	G. State CA	H. Z	ip Code 108	I. Phone	3- 65 2	

IX. DESCRIPTION OF DISCHARGE

Describe the discharge(s) proposed. List any potential pollutants in the discharge. Attach additional sheets if needed. This can then some of the sheets of the same of the sheets of the same of the

X. VICINITY MAP AND FEE

A. Have you included vicinity map(s) with this submittal **Yes No**Separate vicinity maps must be submitted for each Region where a proposed discharge will occur.

B. Have you included payment of the filing fee (for first-time enrollees only) with this submittal? Yes No NA

C. Have you included your PLAN? (es No

XI. CERTIFICATION

"I certify under penalty of law that this document and all attachments were prepared under my direction or supervision in accordance with a system designed to ensure that qualified personnel properly gather and evaluate the information submitted. Based on my inquiry of the person or persons who manage the system or those directly responsible for gathering the information, the information submitted is true, accurate, and complete to the best of my knowledge and belief. I am aware that there are significant penalties for submitting false information, including the possibility of fine and imprisonment. In addition, I certify that the provisions of the permit, including the criteria for eligibility and the development and implementation of Pollution Revention Practices, if required, will be complied with."

unbiementation our ountion is evention	riacoces, ii requ	med, win be c	Ombliec	i Witti.	
A. Printed Mane: MASGOL C+	10 UDHU	RY			·
B. Signature V. H.	<u> </u>	C. Date: 11	25	6-6	
D. Title: ENVIRONMENT	MANIAGE	MENIT	AIT	725	
·					

PLEASE SUBMIT THE NOI, FIRST ANNUAL FEE, PLAN AND MAP TO THE FOLLOWING ADDRESS:

UTILITIES NOI
NPDES UNIT
DIVISION OF WATER QUALITY
STATE WATER RESOURCES CONTROL BOARD
P.O. BOX 100
SACRAMENTO, CA 95812-0100

STATE USE ONLY

WDID: Regional Board Office	Date NOI Received:	Date NOI Processed:
Fee Amount Received:	Check #:	
\$		



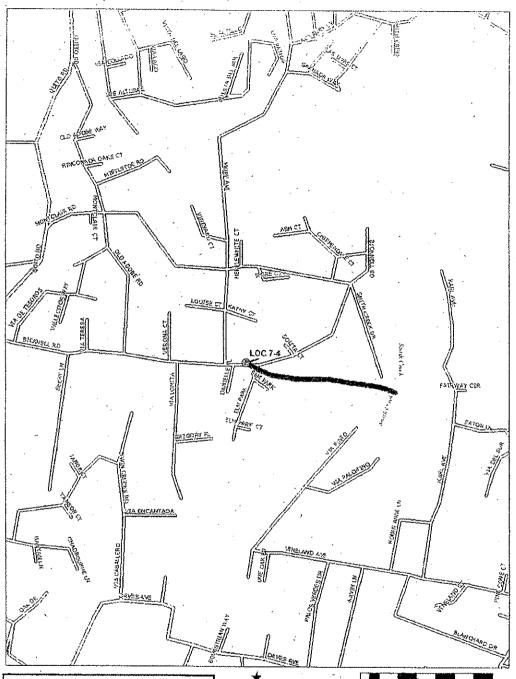
Essential Features of Distribution System

Runoff into municipal storm drains. Closest surface water would be Ross Creek, which would run south by southwest into the Lexington Reservoir.




Region: San Francisco Bay Region (2)

Location: LOC 7-6



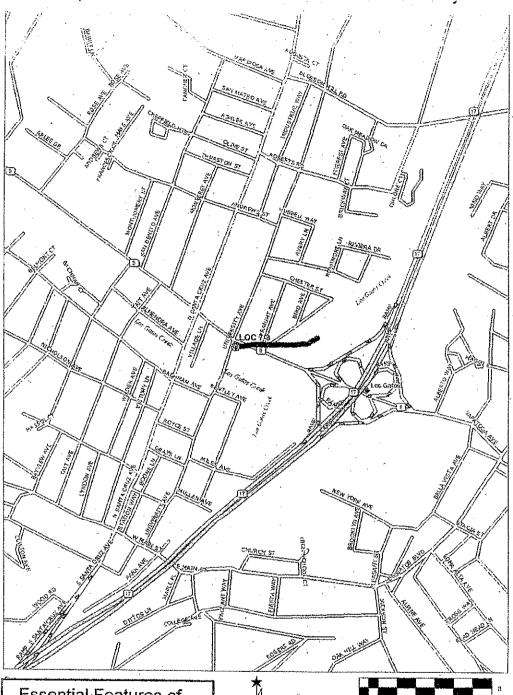
Essential Features of Distribution System

Runoff into municipal storm drains. Closest surface water would be Smith Creek, which flows until it is truncated at Daves Avenue, where presumably it is diverted via a municipal system into Vasona Reservoir.



Region: San Francisco Bay Region (2)

Location: LOC 7-4



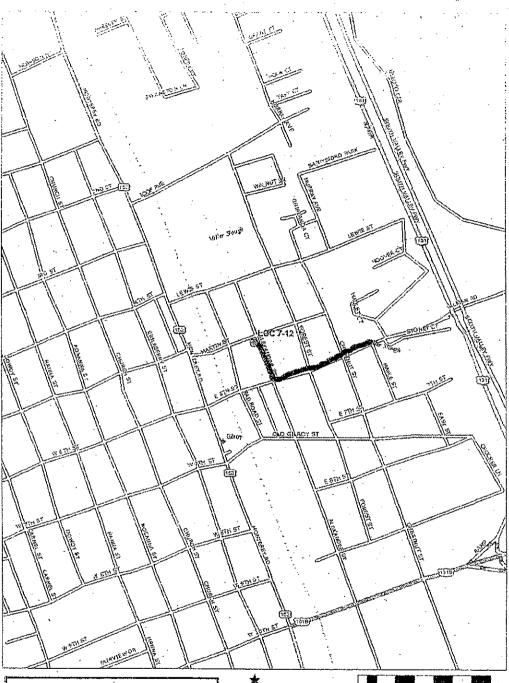
Essential Features of Distribution System

Runoff into municipal storm drains. Closest surface water would be Los Gatos Creek, which flows to the Vasona Reservoir.



Region: San Francisco Bay Region (2)

Location: LOC 7-3



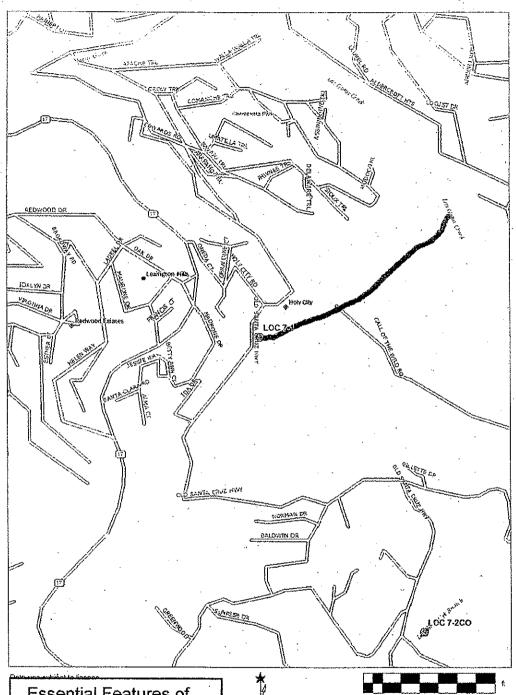
Essential Features of Distribution System

Runoff into municipal storm drains. Closest surface water would be the Miller Slough which runs south by southeast into Llagas Creek.



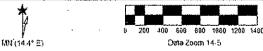
Region: San Francisco Bay Region (2)

Location: LOC 7-12



Essential Features of Distribution System

Runoff via roadway gutters and down the hillside, filtering into Los Gatos Creek, then flowing into the Lexington Reservoir.



Region: San Francisco Bay Region (2)

Location: LOC 7-1

ATTACHMENT B - NOTICE OF INTENT FORM

NOTICE OF INTENT (NOI)

WATER QUALITY ORDER NO. 2006-0008-DWQ

STATEWIDE GENERAL NATIONAL POLLUTANT DISCHARGE ELIMINATION SYSTEM (NPDES)

PERMIT FOR DISCHARGES FROM UTILITY VAULTS AND UNDERGROUND STRUCTURES TO

SURFACE WATERS OF THE UNITED STATES

GENERAL PERMIT NO. CAG990002

I. NOTICE OF INT	ENT STATUS (See	Instructions)			
MARK ONLY ONE ITE	M 1.☐ New Disc	charger 2. Change of Info	ormation – WDID # 2	XXXXX	(YY)
II. OWNER/OPER		nersloperators are involved, p			***************************************
VERIZON		INCOLCERTED	Owner/Operate 1. City 4. Gov. Con	or Type (Checl 2. County	one) 3. ☐ State 5. ☑ Private
B. Mailing Address NANL CODE	CA301H.)	POBOX 725	1., 4 004. 005		J.I/FIIVALE
C. City CAINO G. Contact Person		D. County	E. State	F.Z	ip Code N708
ADDITIONAL OW	Choudhury	H. Tille Environment	aingr	1. Phone	e13-1553
		n <u>only</u> if different from abo	~3 (a)	· · · · · · · · · · · · · · · · · · ·	,
Send to: Owner/Operator	A. Name		B. Title		and the state of the second
Other	C. Mailing Address				
D. City		E. County	F. State	G. Z	ip Code
	ATER INFORMATI	ON		****	
A. Receiving water(s):	new white is to Dew	B. Describe the types of rec	ceiving waters affecte	d:	DAY Crear
C. Regional Water Qual	ity Dontrol Board(s) where	e discharge sites are located is proposed, i.e. Region(s) 1	,		3
	AL/RECLAMATION				
The State Water Resource wastewater where pract Order.	rces Control Board's wate ical. You must evaluate a	r rights authority encourages and rule out this alternative pr	the disposal of waste for to any discharge to	water on land o surface wate	or re-use of r under this
Is land disposal/reclama		——————————————————————————————————————			
If Yes, you should conta explain:	ict the Regional Water Bo	ard. This Order does not app Comme discharce	oly if there is no disch		waters. If No.
VI. VERIFICATION				J. J.	
Have you contacted the will not violate prohibition	appropriate Regional Wal ns or orders of that Region	er Board or verified in the ap nal Water Board? Tayes	propriate Basin Plan t	that the propos	ed discharge

ORDER NO. 2006-0008-DWQ NPDES NO. CAG990002 VII. TYPE (Check All That Apply)

Electric Natural Gas Telephone Other:

VIII. POLLUTION PREVENTION PRACTICES PLAN INFORMATION

VEL ZON CALIFOZNIA IM. B. Contact Person
A. Company Name
A. Company Name
Env. 2004 Manager

G. State

CA

IX. DESCRIPTION OF DISCHARGE

Describe the discharge(s) proposed. List any potential pollutants in the discharge. Attach additional sheets if needed. Third with the discharge attach.

ocreened waters.

H. Zip Code

91708

D. Title of Contact Person

I. Phone

903.603.558

X. VICINITY MAP AND FEE

E. City

ROUNDINA

A. Have you included vicinity map(s) with this submittal? Yes No Separate vicinity maps must be submitted for each Region where a proposed discharge will occur.

B. Have you included payment of the filing fee (for first-time enrollees only) with this submittal? Yes No NA

C. Have you included your PLAN? (es No

C. Street Address Where PLAN is Located

F. County

XI. CERTIFICATION

"I certify under penalty of law that this document and all attachments were prepared under my direction or supervision in accordance with a system designed to ensure that qualified personnel properly gather and evaluate the information submitted. Based on my inquiry of the person or persons who manage the system or those directly responsible for gathering the information, the information submitted is true, accurate, and complete to the best of my knowledge and belief. I am aware that there are significant penalties for submitting false information, including the possibility of fine and imprisonment. In addition, I certify that the provisions of the permit, including the criteria for eligibility and the development and implementation of Pollution Rrevention Practices, if required, will be complied with."

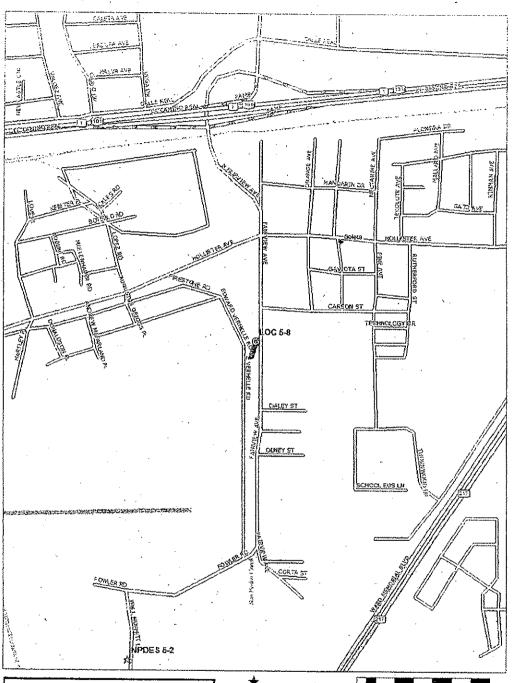
·		47 ///// 100 0	0	
A. Printed NAMe: MASGEL	CHO UDHU	RY		
B. Signature V.	1	C. Date: 11	25	6-6
D. Title: Environmen	MANIAGE	MENIT	AI	2.S.T
			لينائب السيس	

PLEASE SUBMIT THE NOI, FIRST ANNUAL FEE, PLAN AND MAP TO THE FOLLOWING ADDRESS:

UTILITIES NOI
NPDES UNIT
DIVISION OF WATER QUALITY
STATE WATER RESOURCES CONTROL BOARD
P.O. BOX 100
SACRAMENTO, CA 95812-0100

STATE USE ONLY


WDID:	Regional Board Office	Date NOI Received:	Date NOI Processed:				
Fee Am	ount Received:	Check #:					
\$							



Essential Features of Distribution System

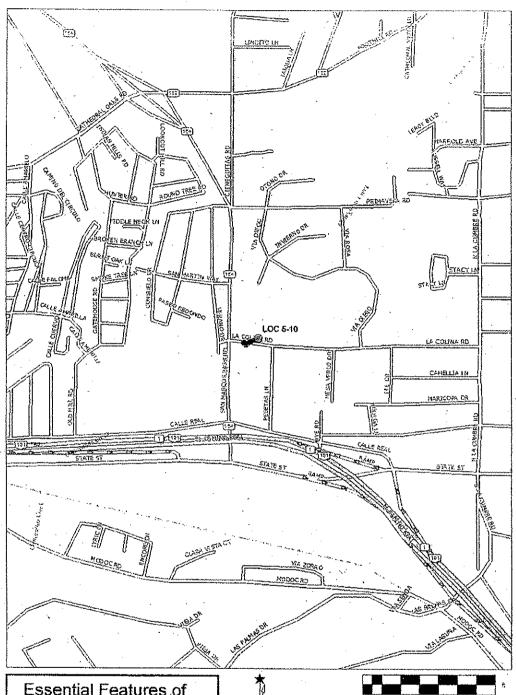
Runoff via the municipal storm water system. Nearest surface water is the San Pedro Creek which flows into the Pacific Ocean.





Region: Central Coast Region (3)

Location: LOC 5-8



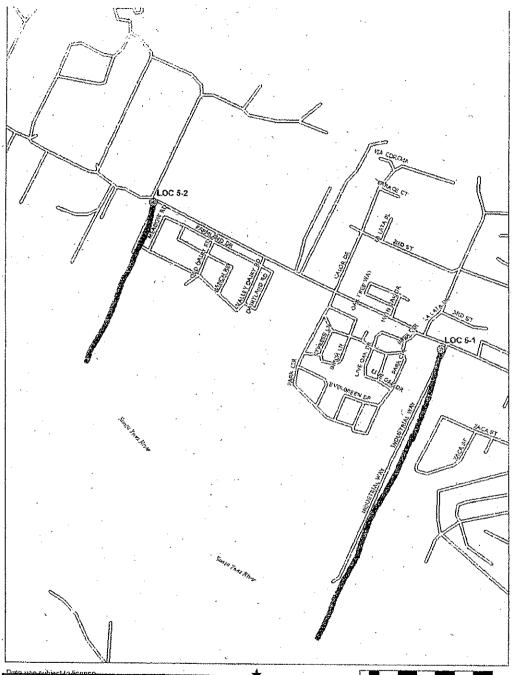
Essential Features of Distribution System

Runoff via the municipal storm water system. Nearest surface water is the Cieneguitas Creek, which flows south by southwest into the Atascadero Creek, which then flows into the open waters of the Goleta Slough and then into the Pacific Ocean.



Region: Central Coast Region (3)


Location: LOC 5-10



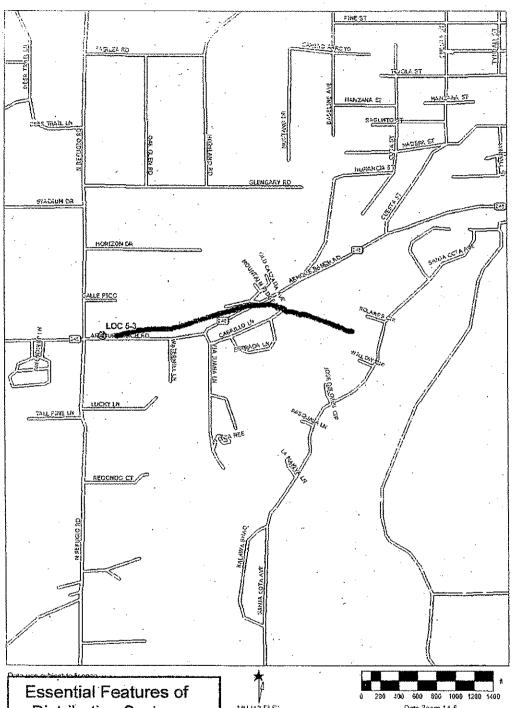
Essential Features of Distribution System

Runoff via the municipal storm water system. Nearest surface water is the Santa Ynez River, which flows in a generally westward direction into the Pacific Ocean.






Region: Central Coast Region (3) Location: LOC 5-1 and LOC 5-2 As Part of 2006 Case Study



Distribution System

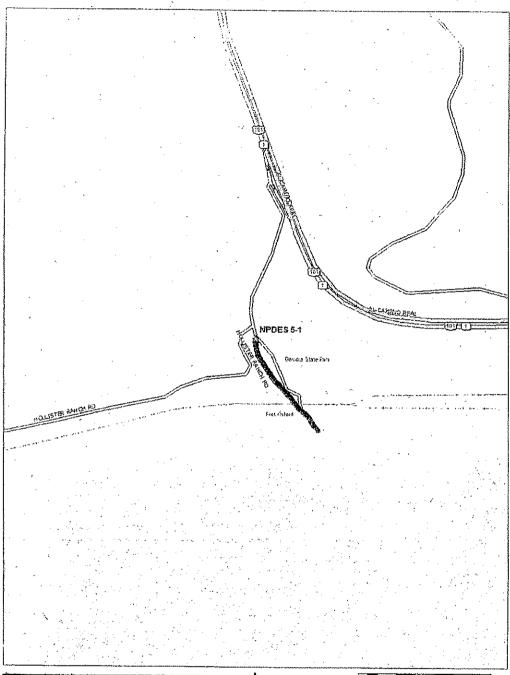
Runoff via the municipal storm water system. Nearest surface water is a perennial stream which flows into the Santa Ynez River, which flows in a generally westward direction into the Pacific Ocean.





Central Coast Region (3) Region:


Location: LOC 5-3



Essential Features of Distribution System

Runoff via the municipal storm water system. Nearest surface water is the Pacific Ocean.





Region: Central Coast Region (3)

Location: NPDES 5-1

ATTACHMENT B - NOTICE OF INTENT FORM

NOTICE OF INTENT (NOI)

WATER QUALITY ORDER NO. 2006-0008-DWQ

STATEWIDE GENERAL NATIONAL POLLUTANT DISCHARGE ELIMINATION SYSTEM (NPDES)
PERMIT FOR DISCHARGES FROM UTILITY VAULTS AND UNDERGROUND STRUCTURES TO

SURFACE WATERS OF THE UNITED STATES

GENERAL PERMIT NO. CAG990002

I. NOTICE OF INTENT	STATUS (Se	e instructions)				
MARK ONLY ONE ITEM	1.☐ New Dis	scharger 2.54 Chang	e of Informati	on – WDID# 식	000	Occou
II. OWNER/OPERATO	R (If additional ow	mers/operators are inv	olved, provide	the information	in a sup	plemental page.)
A. Name				Owner/Operato		
VERIZON CA					2.□ Cc	
B. Mailing Address	LIFORMIA	TWOCPORAT	ED	4. Gov. Com	bo	5.IX Private
	A301HJ	F yargor.	25			•
C. City	,	D. County		E. State		F. Zip Code
G. Contact Person	·	Los Angel	165	CA.	,	11708
	aoudhura	H. Title Chuironn	أدميليم ب	Mar	I. Pho	P 1 2 1
ADDITIONAL OWNERS		T MANGENTY	Walted)	1,101	10	7917 W
		1321010		-	· · · · · · · · · · · · · · · · · · ·	· · · · · · · · · · · · · · · · · · ·
III. BILLING ADDRES:	S (Enter informati	on <u>only</u> if different fro	m above)			
Send to:	A. Name			Title	··· //////////////////////////////////	
☐ Owner/Operator ☐ Other	C. Mailing Addres					
Other	C. Mailing Addres	iS .				
D. City		E. County		F. State		G. Zip Code
						3. 2.p 000c
IV. RECEIVING WATE	R INFORMAT	ION	•			
A. Receiving water(s):	_	B. Describe the type	es of receiving	waters affected		*
Los Angeles		River have	choeson.	OSECK OL	~~~~	el, Say ocea
C. Regional Water Quality Co	introl Board(s) whe	re discriarge sites are	located			7
List all regions where disc	narge of wastewate	er is proposed, i.e. Reg	ion(s) 1, 2, 3,	(4)5, 6, 7, 8, and	I/or 9:	
V. LAND DISPOSAL/F			ā.			
The State Water Resources (Control Board's wat	er rights authority enco	ourages the d	sposal of waster	vater on	land or re-use of
wastewater where practical. Order.	You must evaluate	and rule out this altern	ative prior to:	any discharge to	surface	water under this
07007.	* ₋₁ *					
is land disposal/reclamation f	easible?	Yes . 🛒 No		• •		•
If Vas you should contact the	Dogional Materia	and This October			*	
If Yes, you should contact the explain:	r regional water bi	oard. This Order does	not apply if the	iere is no discha	rge to si	urface waters. If No,
<u> </u>	M DWATT	<u> Johnwie Gisso</u> l	warde.	ONPMER	42M	1 loasis:
VI. VERIFICATION		· ·	. 🐸	e.	U	J
			7.0			
Have you contacted the appre- will not violate prohibitions or	orders of that Regional Wi	ater Board or verified in	the appropri	ate Basin Plan th	at the p	roposed discharge
From the profitment of	Sied of BracileAir	men March DOStat ()	Vi 62	∐ No		

ORDER NO. 2006-0008-DWQ NPDES NO. CAG990002 VII. TYPE (Check All That Apply) Electric Natural Gas Telephone Other: VIII. POLLUTION PREVENTION PRACTICES PLAN INFORMATION WALTON CALIFORNIA INC. B. Contact Person A. Company Name Environment Manage Ficus street C. Street Address Where PLAN is Located D. Title of Contact Person E. City F. County G. State H. Zip Code 1. Phone

CA

IX. DESCRIPTION OF DISCHARGE

LA

Romona

Describe the discharge(s) proposed. List any potential pollutants in the discharge. Attach additional sheets if needed. TNHERM HEAT, MAN VOUME ARE

ocreened waters.

91708

X. VICINITY MAP AND FEE

A. Have you included vicinity map(s) with this submittal? Yes No
Separate vicinity maps must be submitted for each Region where a proposed discharge will occur.

B. Have you included payment of the filing fee (for first-time enrollees only) with this submittal? Yes No NA

C. Have you included your PLAN? (es No

XI. CERTIFICATION

"I certify under penalty of law that this document and all attachments were prepared under my direction or supervision in accordance with a system designed to ensure that qualified personnel properly gather and evaluate the information submitted. Based on my inquiry of the person or persons who manage the system or those directly responsible for gathering the information, the information submitted is true, accurate, and complete to the best of my knowledge and belief. I am aware that there are significant penalties for submitting false information, including the possibility of fine and imprisonment. In addition, I certify that the provisions of the permit, including the criteria for eligibility and the development and implementation of Pollution Rrevention Practices, if required, will be complied with."

A. Printed MANA: MASGON CHOUDHURY

B. Signature V. A. H. C. Date: 11 25 0-6

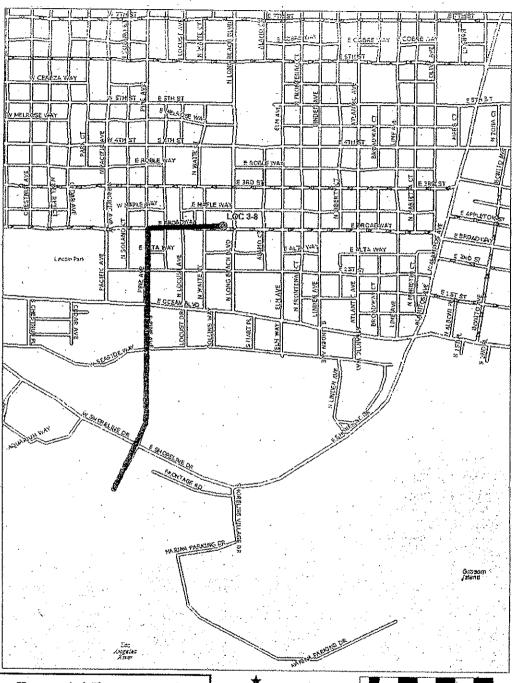
D. Title: ENVIRONMENT MANAGEMENT LIFST

PLEASE SUBMIT THE NOI, FIRST ANNUAL FEE, PLAN AND MAP TO THE FOLLOWING ADDRESS:

UTILITIES NOI
NPDES UNIT
DIVISION OF WATER QUALITY
STATE WATER RESOURCES CONTROL BOARD
P.O. BOX 100
SACRAMENTO, CA 95812-0100

STATE USE ONLY

WDID: Regional Board Office	Date NOI Received:	Date NOI Processed:
Fee Amount Received:	Check #:	
\$		



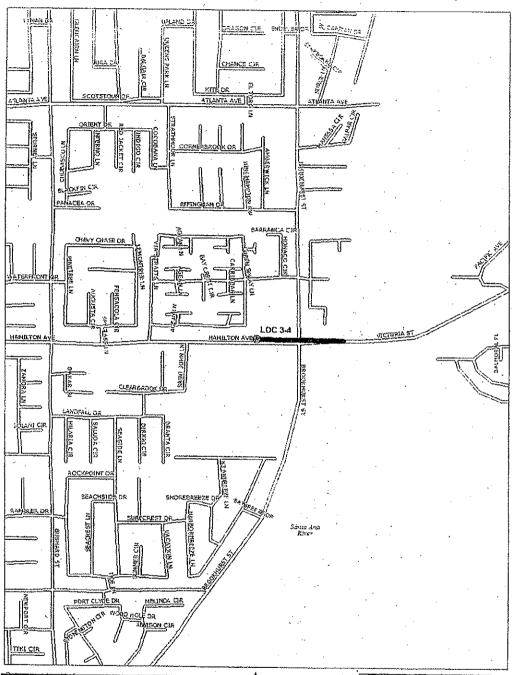
Essential Features of Distribution System

Runoff via the municipal storm water system. Nearest surface water is the Los Angles River, which flows into the Pacific Ocean..



Region: Los Angeles Region (4)

Location: LOC 3-8



Essential Features of Distribution System

Runoff via the municipal stormwater system. Nearest surface water is Santa Ana River, which flows into the Pacific Ocean.

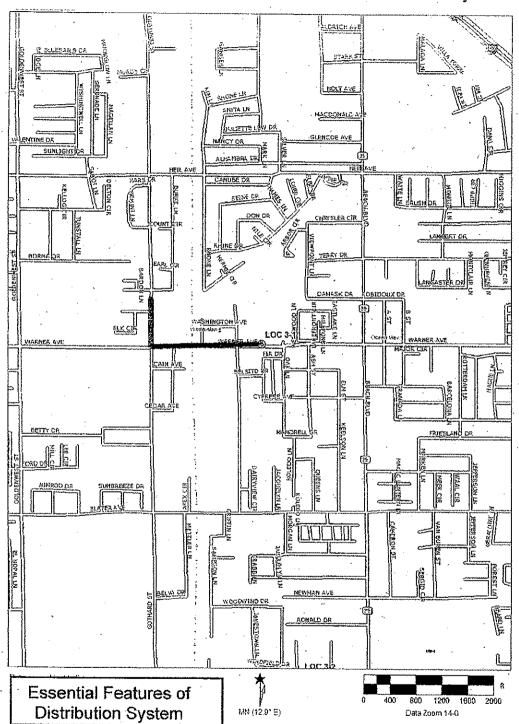






Region: Los Angeles Region (4)

Location: LOC 3-4

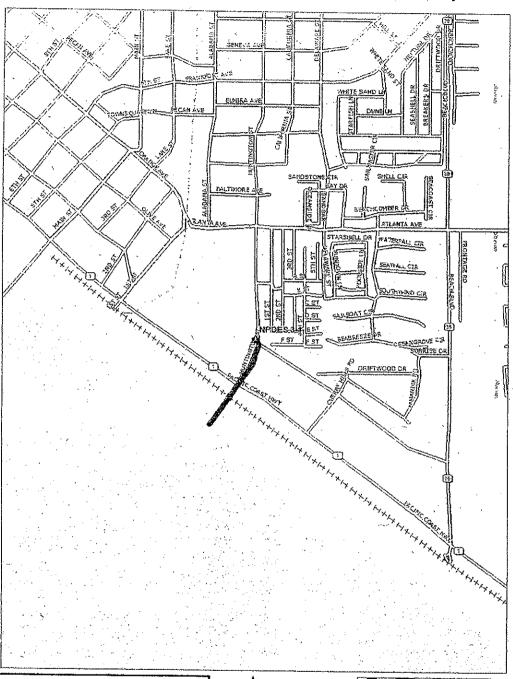


Runoff via the municipal storm water system. Nearest surface water is a flood control channel, which flows in a west by southwest direction into Bolsa Bay and then into the Pacific Ocean.

N (12.9° €) Data Zoom 14-0

Region: Los Angeles Region (4)

Location: LOC 3-1



Essential Features of Distribution System

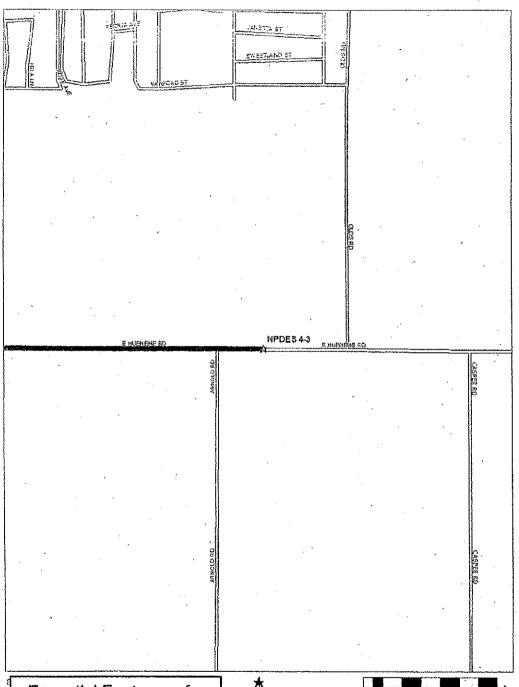
Runoff via the municipal storm water system. Nearest surface water is the Pacific Ocean.





Region: Los Angeles Region (4)

Location: NPDES 3-1



Essential Features of Distribution System

Runoff via the municipal storm water system. Nearest surface water is the Pacific Ocean.





Region: Los Angeles Region (4)

Location: LOC 4-3

ATTACHMENT B - NOTICE OF INTENT FORM

MOTICE OF INTENT (NOI)

WATER QUALITY ORDER NO. 2006-0008-DWQ

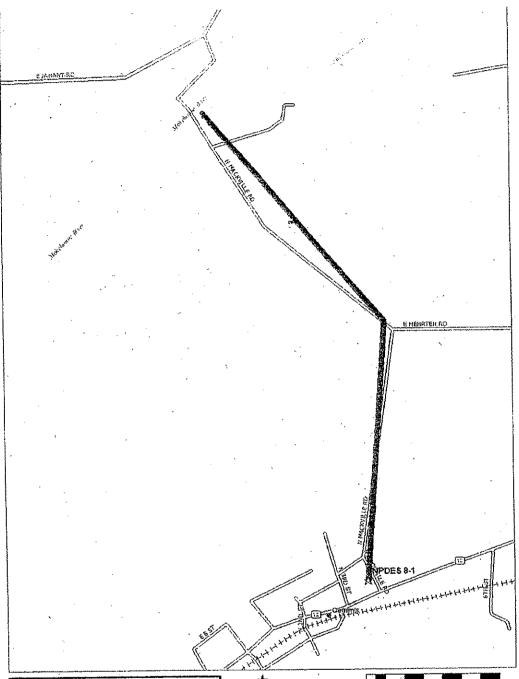
STATEWIDE GENERAL NATIONAL POLLUTANT DISCHARGE ELIMINATION SYSTEM (NPDES)
PERMIT FOR DISCHARGES FROM UTILITY VAULTS AND UNDERGROUND STRUCTURES TO
SURFACE WATERS OF THE UNITED STATES

GENERAL PERMIT NO. CAG990002

I. NOTICE OF INTENT STATUS (See Instructi				
MARK ONLY ONE ITEM 1. New Discharger 2.	(Change of Informat	tion – WDID# 🥿	<i>way</i>	δισαχ
II. OWNER/OPERATOR (If additional owners/operators	and the second second second			
A. Name VERIZON CALIFORNIA TANCRO		Owner/Operato	r Type (Cho 2.∐ Coun	eck One)
B. Mailing Address MANL CODE CAZONA, POBO	× 725	· ;		,
C. City D. County	nyeles :	E. State	F	Zip Code 11708
G. Contact Person Choudhury Envir	<u>anental</u>	Mar	I. Phone	-613-1553
ADDITIONAL OWNERS		<u> </u>		3
III. BILLING ADDRESS (Enter information only if different Send to: A Name		Mariania de la como mara persona esperante por por como de la como	X4************************************	The state of the s
Owner/Operator		3. Title		•
Other C. Mailing Address				
D. City E. County	,	F. State	G	i. Zip Code
IV. RECEIVING WATER INFORMATION	, -		· · · · · · · · · · · · · · · · · · ·	-
A. Receiving water(s): Whow's waters - Water to Choose River, to	the types of receiving	ng waters affected	: 	100. 2000
 C. Regional Water Quality Control Board(s) where discharge s 	ites are located	,	•	part scen
List all regions where discharge of wastewater is proposed,	i.e. Region(s) 1, 2,	3, 4 . (5),6, 7, 8, and	d/or 9: Ĉ <i>⊊</i>	whrai valley
V. LAND DISPOSAL/RECLAMATION				
The State Water Resources Control Board's water rights authowastewater where practical. You must evaluate and rule out the Order.	rity encourages the is alternative prior to	disposal of waster any discharge to	water on la surface w	nd or re-use of ater under this
Is land disposal/reclamation feasible?	X No			
If Yes, you should contact the Regional Water Board. This On explain: Swatterm SMAN John MR		and the second s	-	ace waters. If No.
VI. VERIFICATION		•	U J	
Have you contacted the appropriate Regional Water Board or will not violate prohibitions or orders of that Regional Water Bo	rerified in the appropard?	oriate Basin Plan tl	nat the pro	posed discharge

That Apply) <u>/ </u>			<u> </u>		-		
	Electric	: Natural Gas T	elephone	• Dther:		-		
	· L		The state of the s	,				
VIII. POLI	UTION P	REVENTION	PRACT	TICES	PLAN IN	IFORMA	ATION	
	*	CALIFO	A16457	15%.	B. Contact	Person	budhury	
	7849°	Company Name F、こじら 行み	ستر جا محم				PSEARANN +	
		ddress Where PL		ted	D. Title of			
	E. City	F. County	G. State		Zip Code	I. Phone		
	ROMONA	-	CA		1708		J221-690 .	ē
IV DECC	DIDTION	OF DISCHA	OCE		· · · · · · · · · · · · · · · · · · ·			
IX. DESC								
	Describe the additional s	e discharge(s) pr heets if needed.	INTER	Month	22.72	MAN VC	e discharge. Attach	
		,	ocree	U6Q	MAYER	\$,		
X. VICINI	,							·
•	A. Have yo	u included vicinity	/ map(s) wi	ith this s	ubmittai?(Ye	∌ No		
	12 ' '	icinity maps must	be submit	ted for ea	ach Region	where a pr	oposed discharge	WH
	occur.	u included payme	ant of the fil	lina foo (for first_time	onrollees	only) with this	
		Yes No NA	ant Or tero w	mig ice (ioi instruire	e curoneco	Orny) with this	
		u included your F	LAN?	No				
	(<u>L</u>							
XI. CERT	FICATIO	N						
	" I certify u	nder penalty of la	w that this	docume	nt and all att	achments	were prepared und	ler
•	my directio	n or supervision i	n accordar	ice with	a system de	signed to e	ensure that qualifie	d ·
							sed on my inquiry oble for gathering th	
	information	ersons who man the information	age are sy: submitted i	is frue, a	ccurate, and	i complete	to the best of my	٠ . ا
	knowledge	and belief. I am	aware that	there are	significant	penalties f	or submitting false	Ì
	information	, including the po	ssibility of	fine.and	imprisonme	nt. In addit	tion, I certify that th	
	provisions	of the permit, incl	uding the c	criteria fo	r eligibility a	and the dev	elopment and	
,		ation of Pollution				d, will be co	omphed with.	
••	5 P	MAMe:MASO	012	\overline{RO} \overline{C}	DHNKS	Doto: •	00/00	
	B. Signatu		<u>V U</u>	IM A		. Date: 🕦	25/06	
	D. Inte: E	nvironm	<u>ENT</u>	AI (44.	Macen	<u>ENI</u>	WEST.	لينسب
		HE NOI, FIRS	T ANNUA	AL FEE	E, PL'AN A	AND MAF	TO THE	•
FOLLOW	NG ADDR	E99:	UTILIT	IEC NO	M	•		
		·		S UNIT				
		DIVISIO		-	QUALITY	j.		
	e T	ATE WATER			-		מ	
	ु।	WIE MAIEK	P.O. B			LUCAR		
	•	CAČD/			5812-010	n ·	• •	
STATE U	SE ONLY		AMENIO	, UM 3	JU 14"U 1U			
	WDID:	Regional Boan	i Office	Date N	Ol Receiv	ed: Dat	e NOI Processe	d:
	Ų	unt Received:		Check				
	\$	a.,. , 1000, 100,	1	J., 00K	•			


ORDER NO. 2006-0008-DWQ NPDES NO. CAG990002 VII. TYPE (Check All



Essential Features of Distribution System

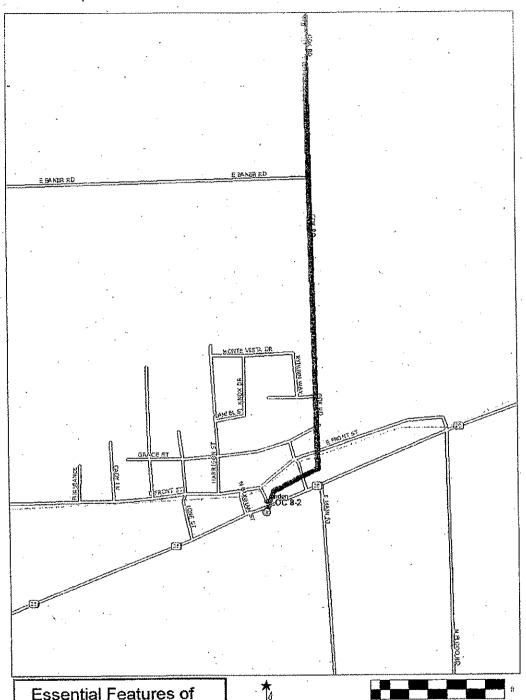
Runoff via the municipal storm water system. Nearest surface water is the Mokelumne River which then flows into the Comanche Reservoir.






Region: Central Valley Region (5)

Location: NPDES 8-1



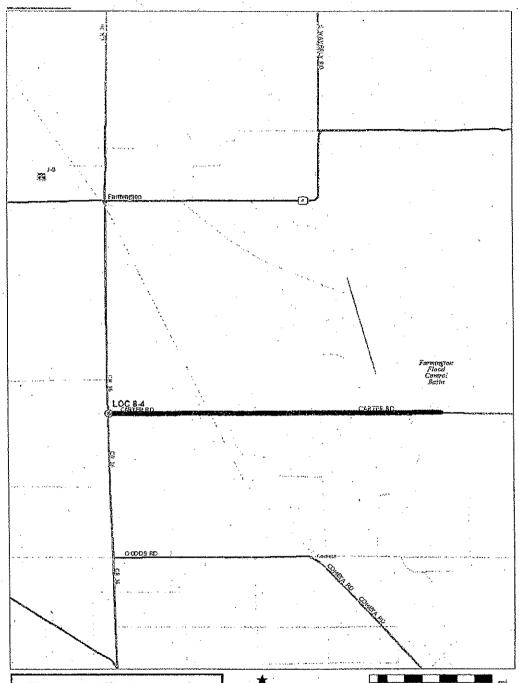
Essential Features of Distribution System

Runoff via the municipal storm water system. Nearest surface water is the Calaveras River, which flows west to the San Joaquin River, which then flows into the Suisin Bay and then into the Pacific Ocean.



Region: Central Valley Region (5)


Location: LOC 8-2



Essential Features of Distribution System

Runoff via the municipal storm water system. Nearest surface water is the Farmington Flood Control Basin.

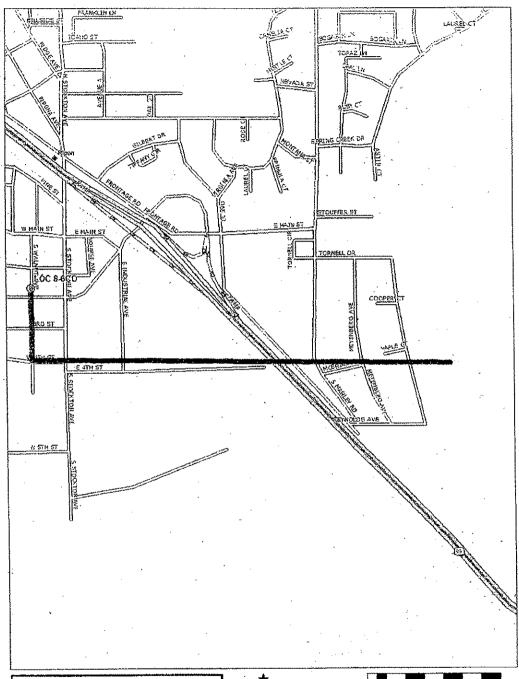




Region: Central Valley Region (5)

Location: LOC 8-4





Essential Features of Distribution System

Runoff via the municipal storm water system. Nearest surface water is the Stanislaus River, which flows into the San Joaquin River, into the Suisin Bay and then into the Pacific Ocean.



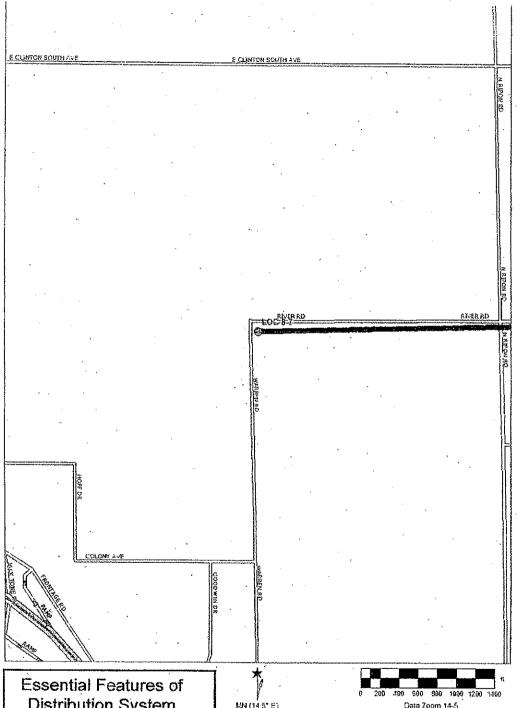
I IaM (14,4° E)



Region: Central Valley Region (5)

Location: LOC 8-6CO





Distribution System

Runoff via the municipal storm water system. Nearest surface water is the Stanislaus River, which flows into the San Joaquin River, into the Suisin Bay and then into the Pacific Ocean.





Region: Central Valley Region (5)

Location: LOC 8-7



ATTACHMENT B - NOTICE OF INTENT FORM

NOTICE OF INTENT (NOI)

WATER QUALITY ORDER NO. 2006-0008-DWQ

STATEWIDE GENERAL NATIONAL POLLUTANT DISCHARGE ELIMINATION SYSTEM (NPDES)

PERMIT FOR DISCHARGES FROM UTILITY VAULTS AND UNDERGROUND STRUCTURES TO

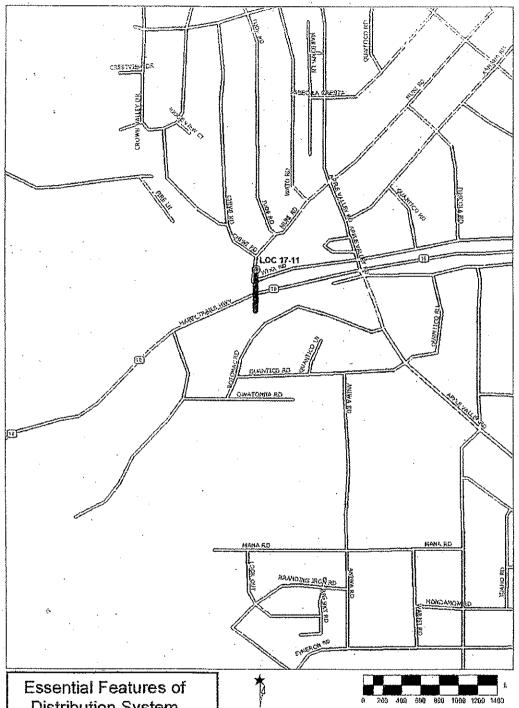
SURFACE WATERS OF THE UNITED STATES

GENERAL PERMIT NO. CAG990002

I. NOTICE OF INTENT STATUS (See Instructions)		
MARK ONLY ONE ITEM 1. ☐ New Discharger 2. ☐ Change of Infor	mation – WDID # (C	Minmous
II. OWNER/OPERATOR (If additional owners/operators are involved, pr	ovide the information in	
A. Name	Owner/Operator T	
B. Mailing Address ALIFORNIA TAYORPOCATED	4. ☐ Gov. Combo	5. A Private
C. gity CA301 H.) POBOX 725	E. State	F. Zip Code
G. Confact Person H. Title	<u> </u>	91708 Phone
ADDITIONAL OWNERS	n Mgr I	903-613-1553
III. BILLING ADDRESS (Enter information only if different from above	e)	
Send to: A. Name Owner/Operator	B. Title	THE COLUMN TWO PERSONS ASSESSMENT OF THE PER
Other C. Mailing Address		
D. City E. County	F. State	G. Zip Code
IV. RECEIVING WATER INFORMATION		
A. Receiving water(s): White Water Rives - Saltim Sen Civer, Lake Sires C. Recional Water Quality Control Board(s) and distance of the salting salti	eiving waters affected:	ARGIN LIBO 190
C. Regional Water Quality Control Board(s) where discharge sites are located List all regions where discharge of wastewater is proposed, i.e. Region(s) 1,		J
V. LAND DISPOSAL/RECLAMATION		
The State Water Resources Control Board's water rights authority encourages to wastewater where practical. You must evaluate and rule out this alternative price Order.	the disposal of wastewal or to any discharge to su	ter on land or re-use of urface water under this
is land disposal/reclamation feasible?	,	
If Yes, you should contact the Regional Water Board. This Order does not appl explain:		
VI. VERIFICATION	es one mery	ean hasis
Have you contacted the appropriate Regional Water Board or verified in the appropriate not violate prohibitions or orders of that Regional Water Board?	propriate Basin Plan that	the proposed discharge

That Apply))	_	AND DESCRIPTION OF THE PARTY NAMED AND DESCRIPTION	· ·					
	Electric	: Natural Gaรุ์ 7	'elephon	e Other			-		
	<u> </u>				==#J				
VIII. POLL	UTION P	REVENTION	I PRAC	TICES	PLAN IN	NFOR	MATIO	N	
	VERIZON CALIFORNIA INC. B. Contact Person MASOOD Shoudhury								
	2849 ^{A.}	Company Name	reet		Envie	anna	204 1	MARROE	.]
		ddress Where PL		ated	D. Title of			3	
-	E. City	F. County	G. State		Zip Code	I. Phon	-	,	
	ROUNDS	LA	CA	19	1708	40.	<u> 1916</u>	J. DO. (*	1
IX. DÈSCE	RIPTION	OF DISCHA	RGE				٠.		•
	Describe th additional s	e discharge(s) pr heets if needed.	oposed. L	ist any p	otential pollu	utants in	the disch	narge. Atta	ch
					MV768			,	
X. VICINIT	Y MAP A	ND FEE							
		u included vicinity							
·	Separate vi occur.	cinity maps must	be submi	tted for e	ach Region	where a	propose	d discharg	e will
	B. Have yo	u included payme	ent of the f	iling fee (for first-time	enrolle	es only) 1	with this	
		u included your F	LAN?	No.	. ,				
•				`					
XI. CERT	FICATIO	N							
	"I certify under penalty of law that this document and all attachments were prepared under my direction or supervision in accordance with a system designed to ensure that qualified personnel properly gather and evaluate the information submitted. Based on my inquiry of the person or persons who manage the system or those directly responsible for gathering the information, the information submitted is true, accurate, and complete to the best of my knowledge and belief. I am aware that there are significant penalties for submitting false information, including the possibility of fine and imprisonment. In addition, I certify that the provisions of the permit, including the criteria for eligibility and the development and implementation of Pollution Rrevention Practices, if required, will be complied with."							fied y of the the y se	
,		Mane:MASO	2000	to v	DHNKS	y. Data	. 1 2 5	100	·
	B. Signatur	nvironim	<u> </u>	A.M	N 0 0 m M	Date:	11/25	100	
1	D. Hue.	IVIRORIM	<u> </u>	11 (73)	NHOFE	<u> </u>	, \ \\\\\	F-7	
PLEASE S		IE NOI, FIRS ESS:	T ANNU	AL FEE	, PLAN A	AND M	AP TO	THE	
				TES NO					
		2000		S UNI					
	CT.	DIVISIO ATE WATER			QUALITY		ABD.		
	31	AIL WAILN		3OX 10			1110		
			MENTO), CA 9	5812-010	0		•	
STATE U	SE ONLY							-	
	<u> </u>	Regional Board	Office	Date N	Ol Receiv	ed: [ate NO	Process	ed:
	Fee Amo	unt Received:		Check	#:			···	


ORDER NO. 2006-0008-DWQ NPDES NO. CAG990002 VII. TYPE (Check All



Distribution System

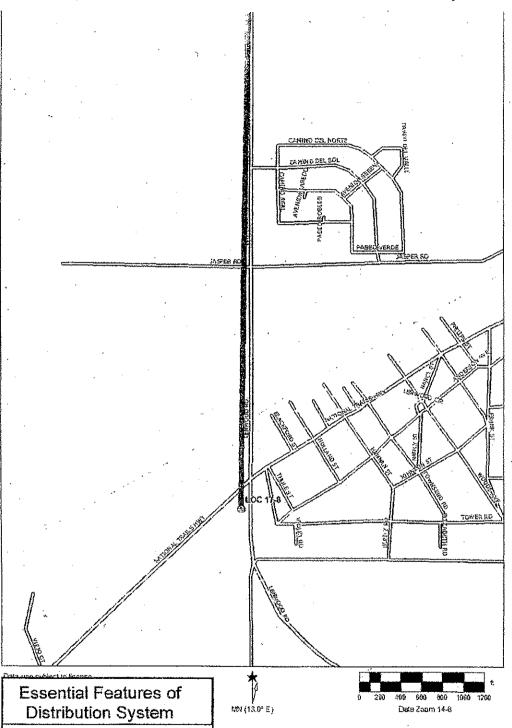
Runoff via street guttersinto a perennial stream, which flows to the Mojave River and into the Mojave River Forks Reservoir.





Lahontan Region (6) Region:

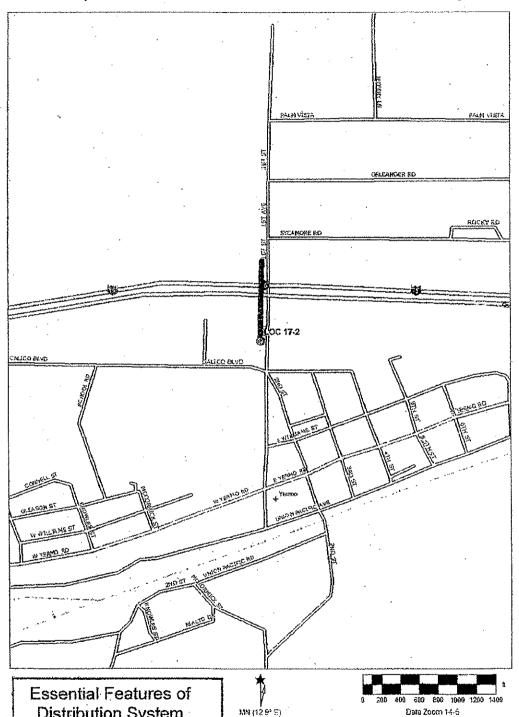
Location: LOC 17-11



Runoff via street gutters to the Mojave River and into the Mojave River Forks Reservoir.

Lahontan Region (6) Region:

Location: LOC 17-8



Distribution System

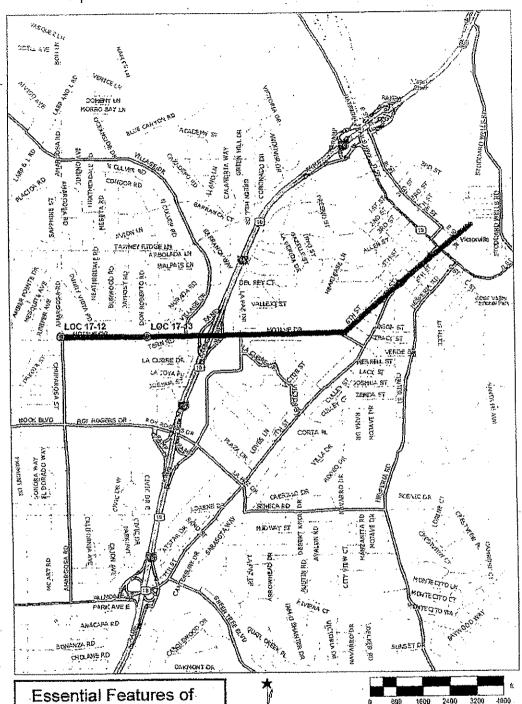
Runoff via street gutters to the Open Water / Flood Control Basin.



Data Zoom 14-5

Region: Lahontan Region (6)

Location: LOC 17-2



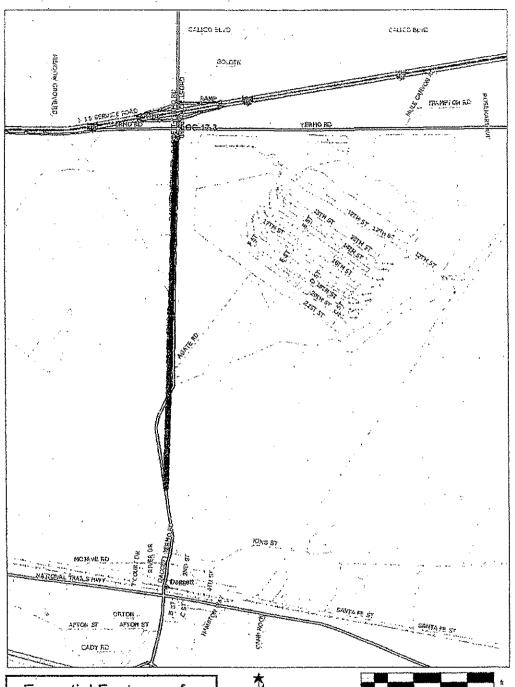
Essential Features of Distribution System

Runoff via street gutters to a perennial stream, which flows into the Mojave River and then into the Mojave River Forks Reservoir.

MH (13.0° E) Data Zoom 13-0


Region: Lahontan Region (6)

Location: LOC 17-12 and LOC 17-13



Essential Features of Distribution System

Runoff via street gutters to a perennial stream, which flows into the Mojave River and then into the Mojave River Forks Reservoir.



Region: Lahontan Region (6)

Location: LOC 17-3

ATTACHMENT B - NOTICE OF INTENT FORM

NOTICE OF INTENT (NOI) WATER QUALITY ORDER NO. 2006-0008-DWQ STATEWIDE GENERAL NATIONAL POLLUTANT DISCHARGE ELIMINATION SYSTEM (NPDES) PERMIT FOR DISCHARGES FROM UTILITY VAULTS AND UNDERGROUND STRUCTURES TO SURFACE WATERS OF THE UNITED STATES GENERAL PERMIT NO. CAG990002

I. NOTICE OF INTENT STAT	NOTICE OF INTENT STATUS (See Instructions)						
MARK ONLY ONE ITEM 1.[☐ New Discharger 2.反(Change of	Information – WD	1D# 7000	<u>0000015</u>			
I. OWNER/OPERATOR (If additional owners/operators are involved, provide the information in a supplemental page.)							
A. Name		Owner/	Operator Type (Check One)			
	. William	1.					
VERIZON CALIFO	RAVIA INCORPORATED	7 4.∏ G	ov. Combo	5.凤 Private			
B. Mailing Address MANL COSE CA3	OIHJ POBOX 72	5					
C. Gity	D. County H. Title	E. State	À	F. Zip Code			
G. Contact Person	MUTU ENVIONME	ntal Ma	R GO				
ADDITIONAL OWNERS	<u> </u>						
III. BILLING ADDRESS (Enter	r information only if different from :	above)		,			
Send to: A. Nar		B. Title		Manager and American Applications and an arrangement of the American Applications and the American American Applications and the American Applications and t			
Owner/Operator	·· ·						
Other C. Mai	ling Address						
D. City	E. County	F. Stat	3	G. Zip Code			
IV. RECEIVING WATER INF	ORMATION						
A. Receiving water(s): B. Describe the types of receiving waters affected: White Water Super Saltunian Relief 1989 Steam (See Y. Change), Day or each							
C. Regional Water Quality Control Board(s) where discharge sites are located List all regions where discharge of wastewater is proposed, i.e. Region(s) 1, 2, 3, 4, 5, 6,7, 8, and/or 9:							
Over the second control of the second contro	V. LAND DISPOSAL/RECLAMATION						
The State Water Resources Control Board's water rights authority encourages the disposal of wastewater on land or re-use of wastewater where practical. You must evaluate and rule out this alternative prior to any discharge to surface water under this Order.							
Is land disposal/reclamation feasible? Yes No							
If Yes, you should contact the Region explain:	nal Water Board. This Order does no SMAN NOWAR CLISCA		-				
VI. VERIFICATION		U	U	J			
Have you contacted the appropriate will not violate prohibitions or orders	Regional Water Board or verified in the of that Regional Water Board?	ne appropriate Bas		proposed discharge			

ORDER NO. 2006-0008-DWQ NPDES NO. CAG990002 VII. TYPE (Check All That Apply)								JI
That Apply)								
Electric Natural Gas Telephone Other:								
VIII. POLLUTION PREVENTION PRACTICES PLAN INFORMATION								
	VELIZON CALIFORNIA INC. A. Company Name 2849 FIGUS STREET			B. Contact Person woodhury Masood Environment Manages				
		treet Address Where PLAN is Located			D. Title of Contact Person			
	E. City	F. County	G. State	Н.	Zip Code	I. Phone		1
	ROMOMA	LA	CA	9	8051	903.	<u> 1820-600</u>	
		·			***************************************			

IX. DESCRIPTION OF DISCHARGE

Describe the discharge(s) proposed. List any potential pollutants in the discharge. Attach additional sheets if needed. This way that some fore-

X. VICINITY MAP AND FEE

A. Have you included vicinity map(s) with this submittal? Yes No
Separate vicinity maps must be submitted for each Region where a proposed discharge will

B. Have you included payment of the filing fee (for first-time enrollees only) with this submittal? Yes No NA

C. Have you included your PLAN? (C) No

XI. CERTIFICATION

"I certify under penalty of law that this document and all attachments were prepared under my direction or supervision in accordance with a system designed to ensure that qualified personnel properly gather and evaluate the information submitted. Based on my inquiry of the person or persons who manage the system or those directly responsible for gathering the information, the information submitted is true, accurate, and complete to the best of my knowledge and belief. I am aware that there are significant penalties for submitting false information, including the possibility of fine and imprisonment. In addition, I certify that the provisions of the permit, including the criteria for eligibility and the development and implementation of Pollution Revention Practices, if required, will be complied with."

A. Printed NAME: MASON CHOUDHURY

B. Signature VI. A. H. DE C. Date: 11 25 06

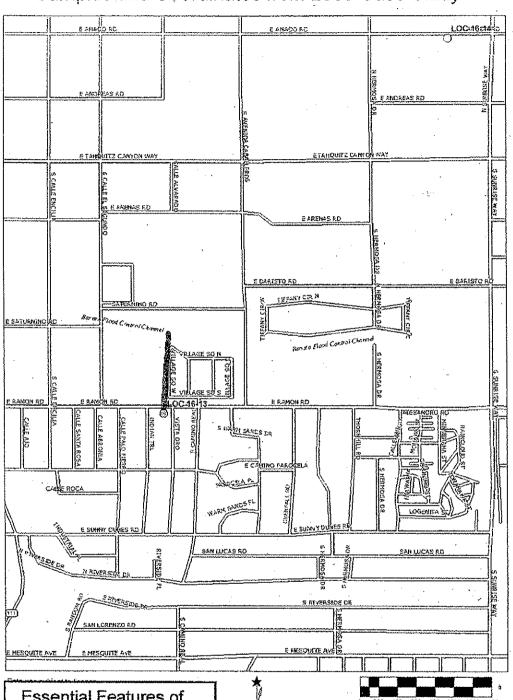
D. Title: ENVIRONMENT MANAGEMENT WEST

PLEASE SUBMIT THE NOI, FIRST ANNUAL FEE, PLAN AND MAP TO THE FOLLOWING ADDRESS:

UTILITIES NOI
NPDES UNIT
DIVISION OF WATER QUALITY
STATE WATER RESOURCES CONTROL BOARD
P.O. BOX 100
SACRAMENTO, CA 95812-0100

STATE USE ONLY

WDID: Regional Board Office	Date NOI Received:	Date NOI Processed:
Fee Amount Received:	Check #:	,
\$		



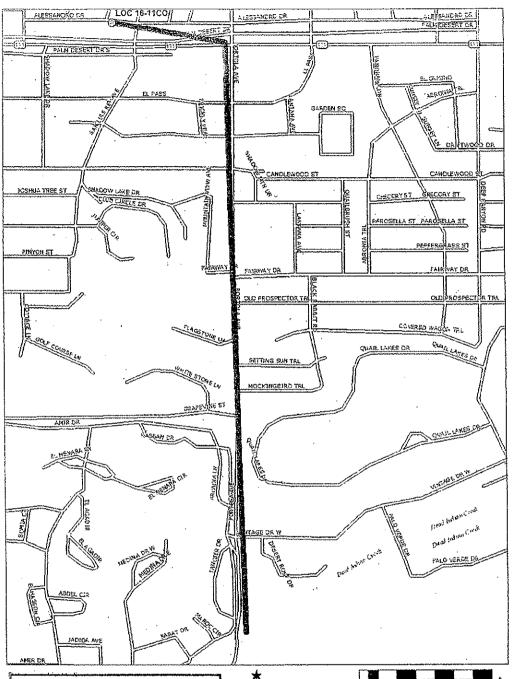
Essential Features of Distribution System

Runoff via street gutters to the Baristo Flood Control Channel. which flows to th Whitewater River and then into the Salton Sea.



Region: Colorado River Basin Region (7)

Location: LOC 16-3



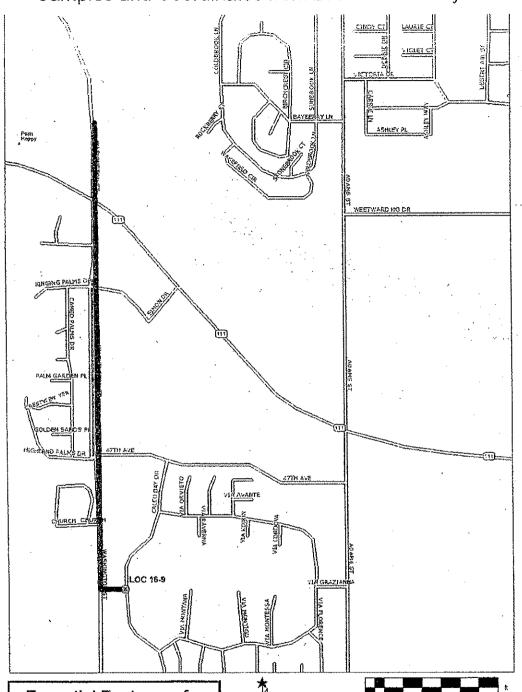
Essential Features of Distribution System

Runoff via street gutters to Dead Indian Creek, which flows into Deep Canyon Stormwater Channel to the Whitewater River and then into the Salton Sea.



Region: Colorado River Basin Region (7)

Location: LOC 16-11CO As Part of 2006 Case Study



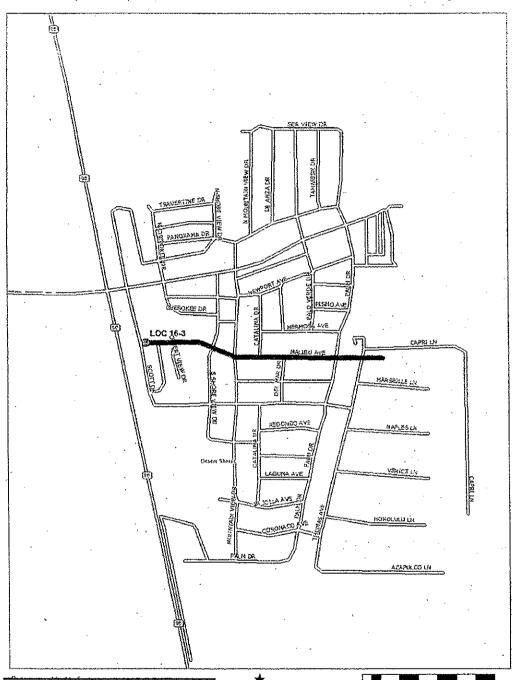
Essential Features of Distribution System

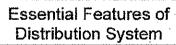
Runoff via street gutters to the . Whitewater River and then into the Salton Sea.



Region: Colorado River Basin Region (7)

Location: LOC 16-9





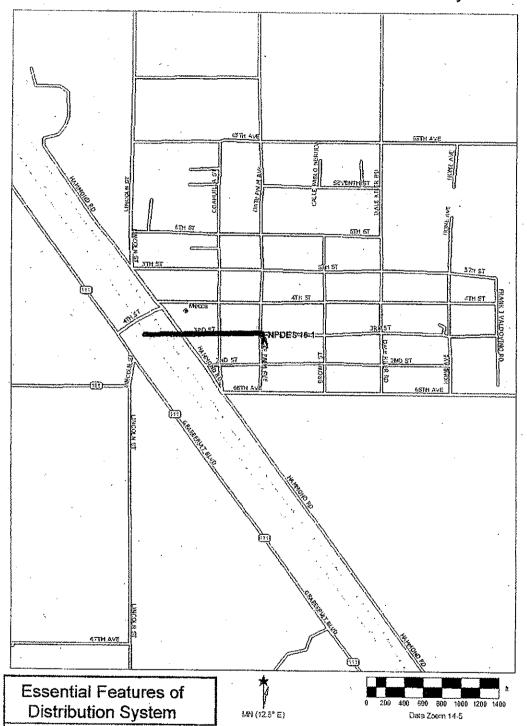
Runoff via street and into the Salton Sea.





Region: Colorado River Basin Region (7)

Location: LOC 16-3



Runoff via street gutters, into a perennial canal, to the White Water River and into the Salton Sea.

Region: Colorado River Basin Region (7) Location: NPDES 16-1

ATTACHMENT B - NOTICE OF INTENT FORM

NOTICE OF INTENT (NOI)

WATER QUALITY ORDER NO. 2006-0008-DWQ
STATEWIDE GENERAL NATIONAL POLLUTANT DISCHARGE ELIMINATION SYSTEM (NPDES)
PERMIT FOR DISCHARGES FROM UTILITY VAULTS AND UNDERGROUND STRUCTURES TO
SURFACE WATERS OF THE UNITED STATES

GENERAL PERMIT NO. CAG990002

I. NOTICE OF INTENT STATUS (See Instructions)						
MARK ONLY ONE ITEM 1. New Discharger 2. Change of Information – WDID # 800000000000000000000000000000000000						
II. OWNER/OPERATOR (If additional owners/operators are involved, provide the information in a supplemental page.)						
A. Name		Type (Check One)				
1 Marian Comment	1. City :	2. ☐ County 3. ☐ State				
VERIZON CALIFORNIA THYORPOSATED	4. Gov. Comt	5.风Private				
B. Mailing Address MAIL CODE CA301HJ, POBOX 725						
C. City D. County LOS ANGELES	E. State	F. Zip Code				
G. Contact Person Choudhury H. Title Environmental	Mar	1. Phone 902-613-1553				
ADDITIONAL OWNERS	-7					
III. BILLING ADDRESS (Enter information only if different from above)						
	B. Title					
Other C. Mailing Address	,					
D. City E. County	F. State	G. Zip Code				
IV. RECEIVING WATER INFORMATION	ACCOUNTS OF THE PROPERTY OF TH					
A. Receiving water(s): B. Describe the types of receiving	ing waters affected	ATTENDED TO THE REAL AND BOTO WE COME TO THE PROPERTY PROPERTY OF THE PROPERTY				
SAMPAGE Liver River We Swear	acreev c	agarel, bay ocean				
C. Regional Water Coality Control board(s) where discharge sites are located	C. Regional Water Quality Control Board(s) where discharge sites are located List all regions where discharge of wastewater is proposed, i.e. Region(s) 1, 2, 3, 4, 5, 6, 7, 8 and/or 9:					
V. LAND DISPOSAL/RECLAMATION						
The State Water Resources Control Board's water rights authority encourages the disposal of wastewater on land or re-use of wastewater where practical. You must evaluate and rule out this alternative prior to any discharge to surface water under this Order.						
Is land disposal/reclamation feasible? Yes No						
If Yes, you should contact the Regional Water Board. This Order does not apply if there is no discharge to surface waters. If No, explain:						
explain: Stort-KETM, SMAN VOLUME discharges on emergency loasis						
VI. VERIFICATION						
Have you contacted the appropriate Regional Water Board or verified in the appropriate Basin Plan that the proposed discharge will not violate prohibitions or orders of that Regional Water Board? Tyes No						

ORDER NO. 2006-0008-DWQ NPDES NO. CAG990002 VII. TYPE (Check All That Apply) Electric Natural Gas Telephone Other: VIII. POLLUTION PREVENTION PRACTICES PLAN INFORMATION VERIZON CALIFORNIA INC. B. Contact Person A. Company Name Environment Manage FIGUS DECRET C. Street Address Where PLAN is Located D. Title of Contact Person E. City F. County G. State H. Zip Code I. Phone CA 90FIP Ronona . A

IX. DESCRIPTION OF DISCHARGE

Describe the discharge(s) proposed. List any potential pollutants in the discharge. Attach additional sheets if needed. エハトセストットル いいいれぞった。

GETER OP WATERS.

X. VICINITY MAP AND FEE

A. Have you included vicinity map(s) with this submittal? (Yes No

Separate vicinity maps must be submitted for each Region where a proposed discharge will occur.

B. Have you included payment of the filing fee (for first-time enrollees only) with this submittal? Yes No WA

C. Have you included your PLAN? (es No

XI. CERTIFICATION

"I certify under penalty of law that this document and all attachments were prepared under my direction or supervision in accordance with a system designed to ensure that qualified personnel properly gather and evaluate the information submitted. Based on my inquiry of the person or persons who manage the system or those directly responsible for gathering the information, the information submitted is true, accurate, and complete to the best of my knowledge and belief. I am aware that there are significant penalties for submitting false information, including the possibility of fine and imprisonment. In addition, I certify that the provisions of the permit, including the criteria for eligibility and the development and implementation of Pollution Rrevention Practices, if required, will be complied with."

A. Printed NAME: MASON CHOUDHURY

B. Signature V. A. H. C. Date: 11 25 06

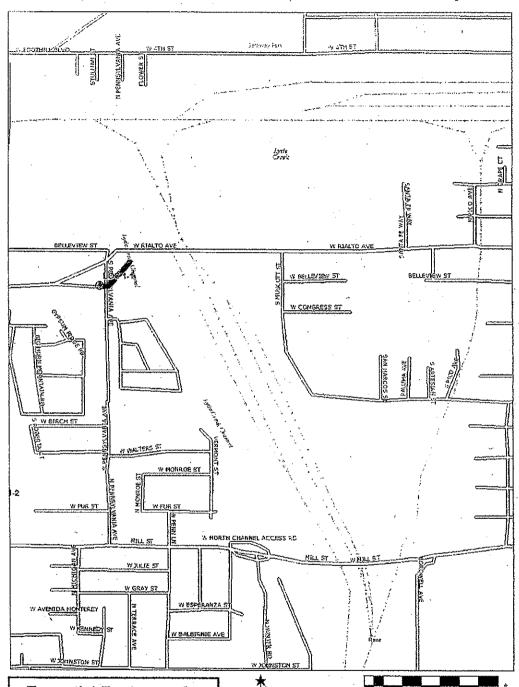
D. Title: Environment Management West

PLEASE SUBMIT THE NOI, FIRST ANNUAL FEE, PLAN AND MAP TO THE FOLLOWING ADDRESS:

UTILITIES NOI
NPDES UNIT
DIVISION OF WATER QUALITY
STATE WATER RESOURCES CONTROL BOARD
P.O. BOX 100
SACRAMENTO, CA 95812-0100

STATE USE ONLY


		1
Fee Amount Received:	Check #:	
\$ ·		



Essential Features of Distribution System

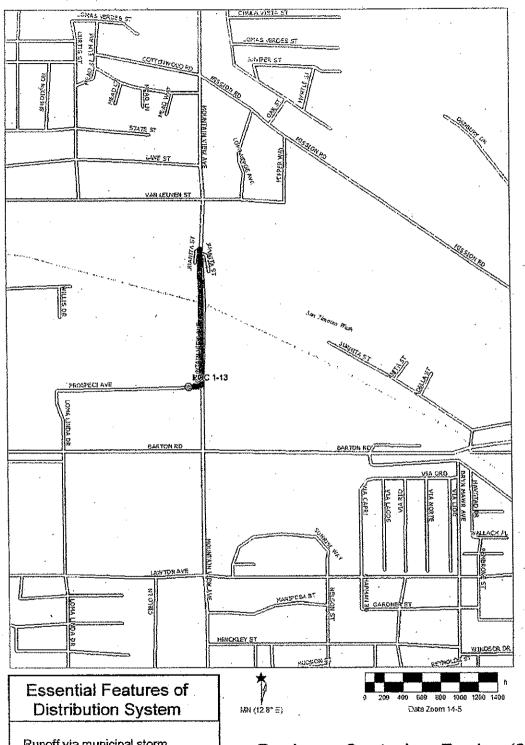
Runoff via municipal storm system, into the Lytle Channel Creek, to Lytle Creek,into the Santa Ana Riverand then to the Pacific Ocean.





Region: Santa Ana Region (8)

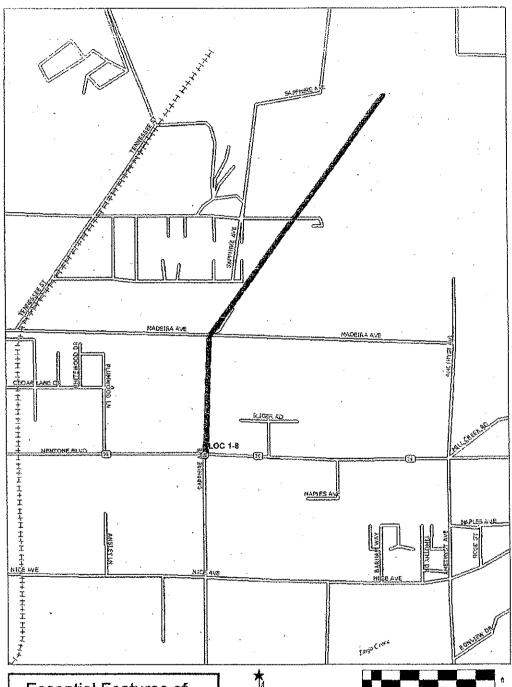
Location: LOC 1-1



Runoff via municipal storm system, into the San Timoteo Wash, then to the Santa Ana River and then into the Pacific Ocean.

Region: Santa Ana Region (8)


Location: LOC 1-13



Essential Features of Distribution System

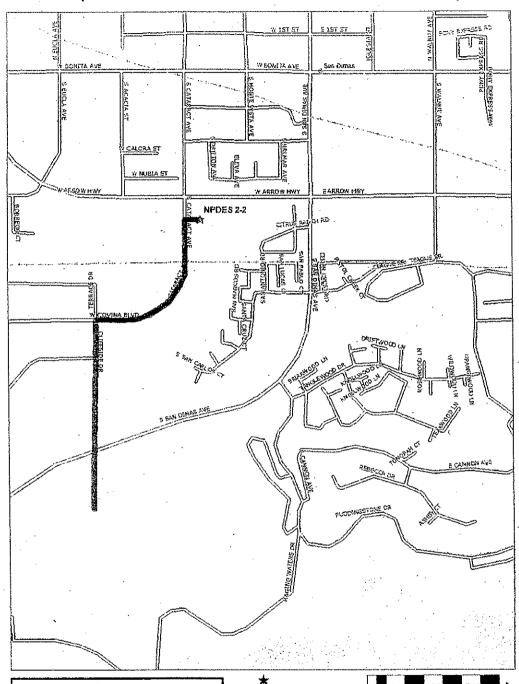
Runoff via municipal storm system, to Mill Creek then to the Santa Ana River and then into the Pacific Ocean.





Region: Santa Ana Region (8)


Location: LOC 1-8



Essential Features of Distribution System

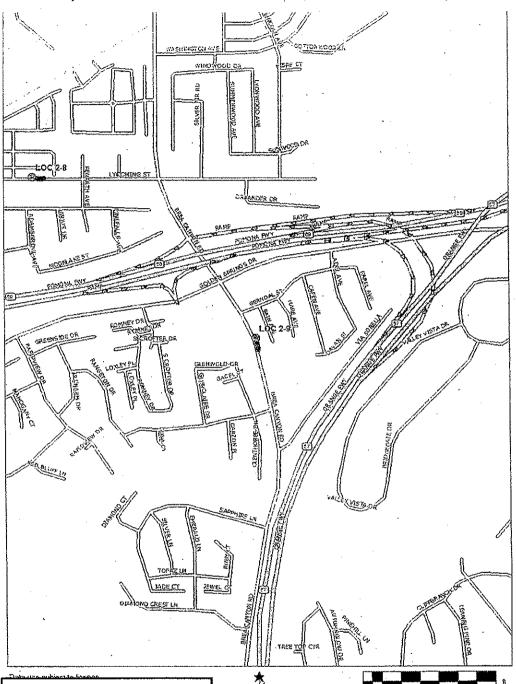
Runoff via municipal storm system, to the Puddingstone Reservoir.





Région: Santa Ana Region (8)

Location: NPDES 2-2



Essential Features of Distribution System

Runoff via municipal storm system, No surface water in the near vicinity - presumed flow into the Santa Ana River and then into the Pacific Ocean.



Region: Santa Ana Region (8) Location: LOC 2-8 and LOC 2-9 As Part of 2006 Case Study

ATTACHMENT B - NOTICE OF INTENT FORM

NOTICE OF INTENT (NOI) WATER QUALITY ORDER NO. 2006-0008-DWQ

STATEWIDE GENERAL NATIONAL POLLUTANT DISCHARGE ELIMINATION SYSTEM (NPDES)
PERMIT FOR DISCHARGES FROM UTILITY VAULTS AND UNDERGROUND STRUCTURES TO
SURFACE WATERS OF THE UNITED STATES
GENERAL PERMIT NO. CAG990002

I. NOTICE OF INTENT	STATUS (See	instructions)				
MARK ONLY ONE ITEM	1. New Disch	narger 2.ြှေ(Change of Informa	ation – WDID# 🔍		£100	
II. OWNER/OPERATO	R (If additional owne	erstoperators are involved, provi	ide the information in	a supplement	al page.)	
A. Name			Owner/Operator	Type (Check C	ne)	
		,	1. City 2	. County	3. ☐ State	
VERIZON LA	LIFORNIA	Caragorated	4. Gov. Combo	9	5.冈 Private	
B. Mailing Address MANL Cope C	1.H105.A.	7000x 725				
C. Çity	*	D. County _a	E. State	F. Zip	Code	
Chino		Los Anceles	CA		708	
G. Contact Person	vongpora	H_TIME " ENVIRONMENTA	Mar	1. Phone	3-1553	
ADDITIONAL OWNER	s		- J			
		-			J	
III. BILLING ADDRES	S (Enter information	n only if different from above)				
Send to:	A. Name	7.0	B. Title			
Owner/Operator				· · · · · · · · · · · · · · · · · · ·		
☐ Other	C. Mailing Address		•			
D. City	· ·	E. County	F. State	G. Zip	Code	
		-			,	
IV. RECEIVING WATE	ER INFORMATI	ON				
A. Receiving water(s):		B. Describe the types of receiv	ing waters affected:			
DAN DIEUN CEC	·eic	LOXE CIKE SIKES	n, creek. Ch	vd. isoom	an mean	
C. Regional Wate Quality C	ontrol Board(s) where	e discharge sites are located			71	
List all regions where dis-	List all regions where discharge of wastewater is proposed, i.e. Region(s) 1, 2, 3, 4, 5, 6, 7, 8, and/o(9)					
V. LAND DISPOSAL/RECLAMATION						
The State Water Resources wastewater where practical. Order.	Control Board's wate You must evaluate a	er rights authority encourages the and rule out this alternative prior	e disposal of wastew to any discharge to	rater on land or surface water i	re-use of under this	
Is land disposal/reclamation	feasible?	res 🛒 No				
If Yes, you should contact th	ne Regional Water Bo	ard. This Order does not apply	if there is no dischar	ne to surface v	untare if Na	
If Yes, you should contact the Regional Water Board. This Order does not apply if there is no discharge to surface waters. If No, explain:						
explain: Syort-lerm, SMAU volume discharges on emergeau Masis:						
VI. VERIFICATION		Ü			-	
Have you contacted the app will not violate prohibitions o	ropriate Regional Wa or orders of that Regio	ter Board or verified in the appro nal Water Board? Tyes	opriate Basin Plan th	at the propose	d discharge	

ORDER NO. 2006-0008-DWQ NPDES NO. CAG990002 VII. TYPE (Check All That Apply)

Electric Natural Gas Telephone Other:

VIII. POLLUTION PREVENTION PRACTICES PLAN INFORMATION

VELTON CALIFORNIA INC. B. Contact Person
MASCOCI SWOOD MANAGES

C. Street Address Where PLAN is Located D. Fille of Contact Person

C. Street Address Where PLAN is Located D. Title of Contact Person

E. City F. County G. State H. Zip Code I. Phone

Romana LA CA 91708 903-103-1552

IX. DESCRIPTION OF DISCHARGE

Describe the discharge(s) proposed. List any potential pollutants in the discharge. Attach additional sheets if needed. TNHERM HEAT, SMAN VOLUME PRESENCE WAYERS.

X. VICINITY MAP AND FEE

A. Have you included vicinity map(s) with this submittal? Yes No
Separate vicinity maps must be submitted for each Region where a proposed discharge will occur.

B. Have you included payment of the filing fee (for first-time enrollees only) with this submittal? Yes No NA

C. Have you included your PLAN? Yes No

XI. CERTIFICATION

"I certify under penalty of law that this document and all attachments were prepared under my direction or supervision in accordance with a system designed to ensure that qualified personnel properly gather and evaluate the information submitted. Based on my inquiry of the person or persons who manage the system or those directly responsible for gathering the information, the information submitted is true, accurate, and complete to the best of my knowledge and belief. I am aware that there are significant penalties for submitting false information, including the possibility of fine and imprisonment. In addition, I certify that the provisions of the permit, including the criteria for eligibility and the development and implementation of Pollution Revention Practices, if required, will be complied with."

A. Printed Mane: MASGOD CHOUDHURY

B. Signature V. A. H. C. Date: 11 25 06

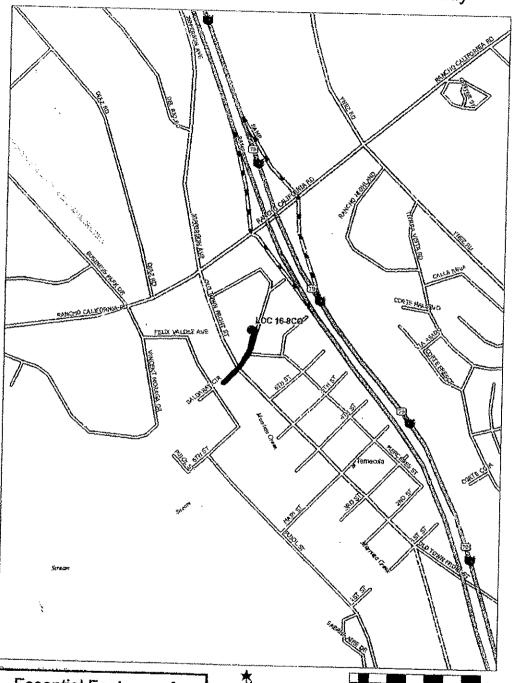
D. Title: Environment Management West

PLEASE SUBMIT THE NOI, FIRST ANNUAL FEE, PLAN AND MAP TO THE FOLLOWING ADDRESS:

UTILITIES NOI
NPDES UNIT
DIVISION OF WATER QUALITY
STATE WATER RESOURCES CONTROL BOARD
P.O. BOX 100
SACRAMENTO, CA 95812-0100

STATE USE ONLY

WDID:	Regional Board Office	Date NOI Received:	Date NOI Processed:
Fee Am	ount Received:	Check #:	
\$			



Essential Features of Distribution System

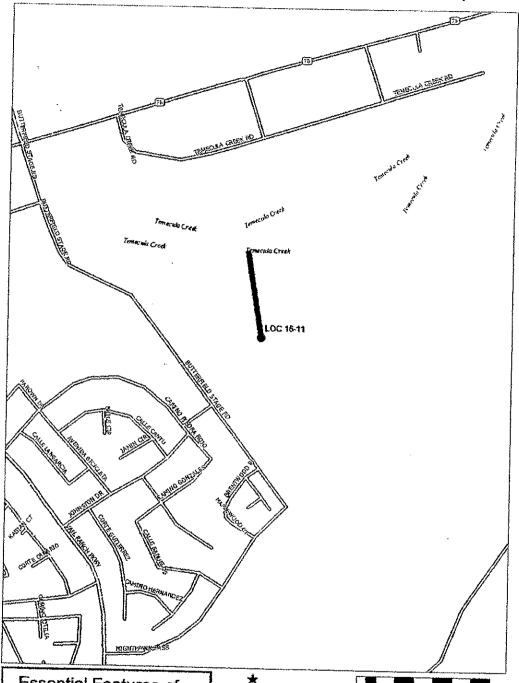
1773

í

Runoff via municipal storm system, Closest surface water is the Murrieta Stream, which flows into Santa Murrieta Creek, then into the Santa Margarita River and then into the Pacific Ocean.



Region: San Diego Region (9) Location: LOC 16-8CO




Essential Features of Distribution System

1/2

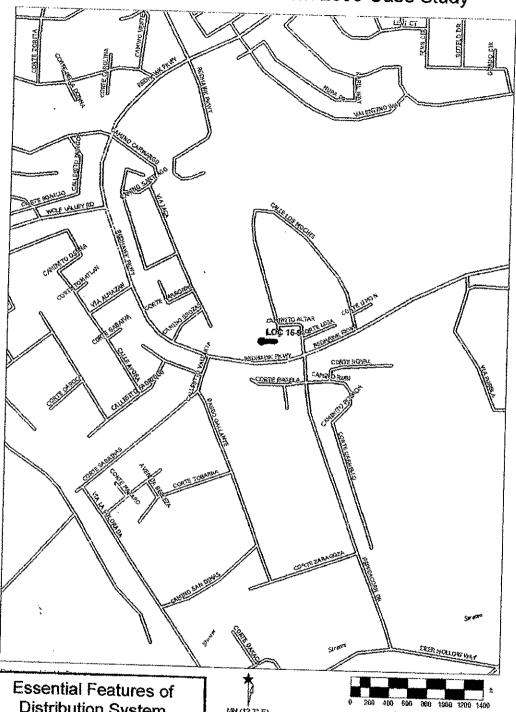
Runoff via municipal storm system, Closest surface water is the Temecula Creek, then into the Santa Margarita River and then into the Pacific Ocean.





Region: San Diego Region (9)

Location: LOC 15-11



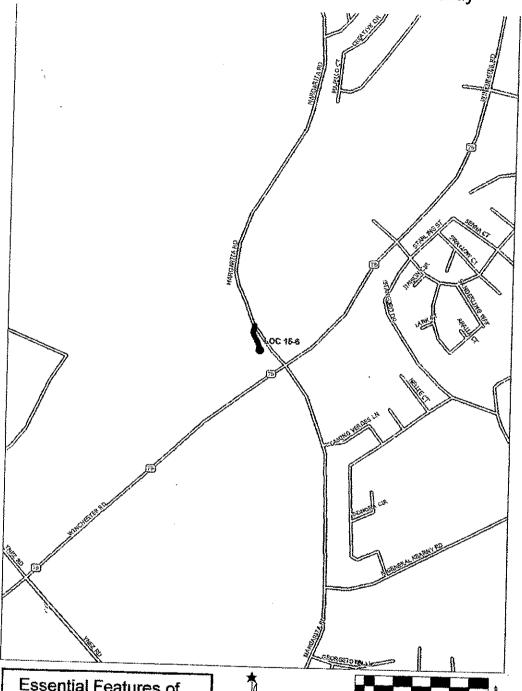
Distribution System

Runoff via municipal storm system, Closest surface water is the Temecula Creek, then into the Santa Margarita River and then into the Pacific Ocean.



Region: San Diego Region (9)

Location: LOC 15-9



Essential Features of Distribution System

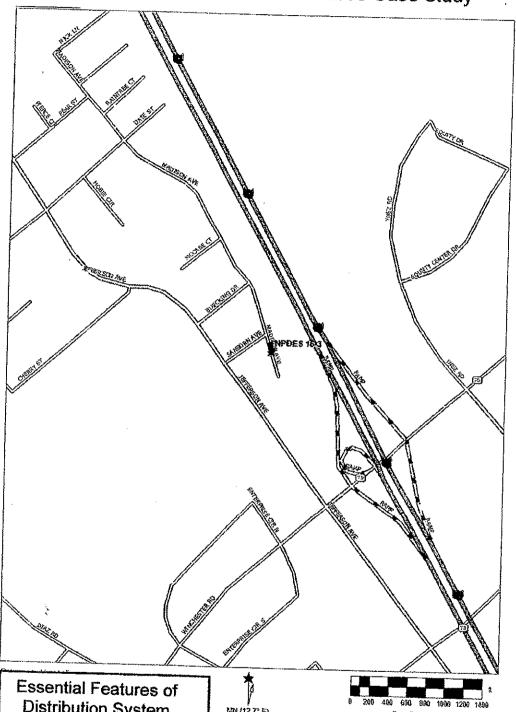
Runoff via municipal storm system, No surface waters are located in the near vicinity...





Region: San Diego Region (9)

Location: LOC 15-6



Distribution System

43

Runoff via municipal storm system, No surface waters are located in the near vicinity...





Region: San Diego Region (9)

Location: LOC 15-3