Figure 1 General Area Map

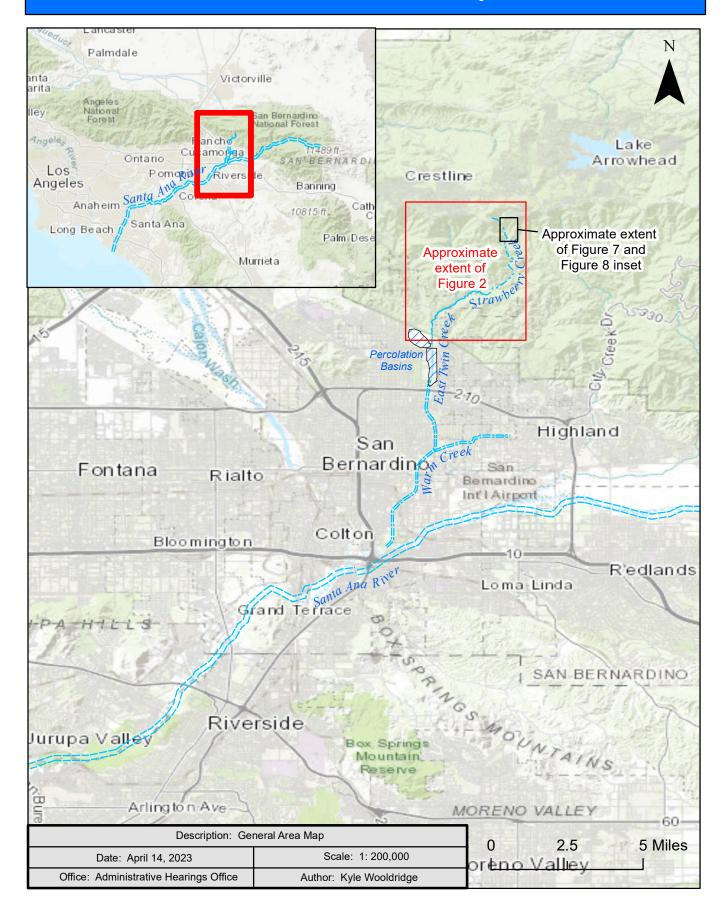
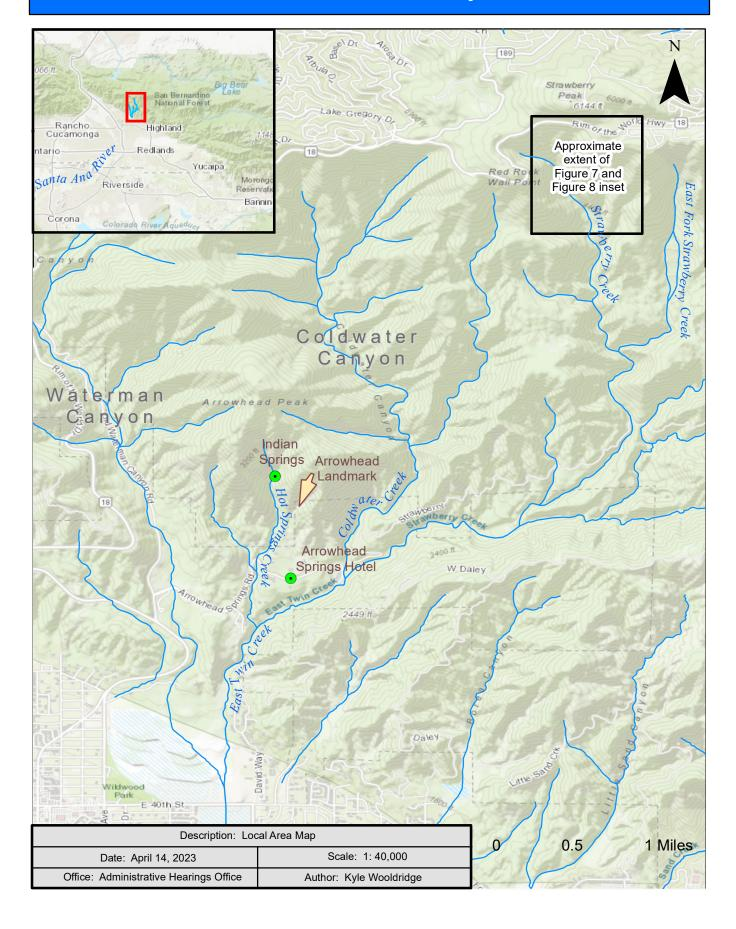
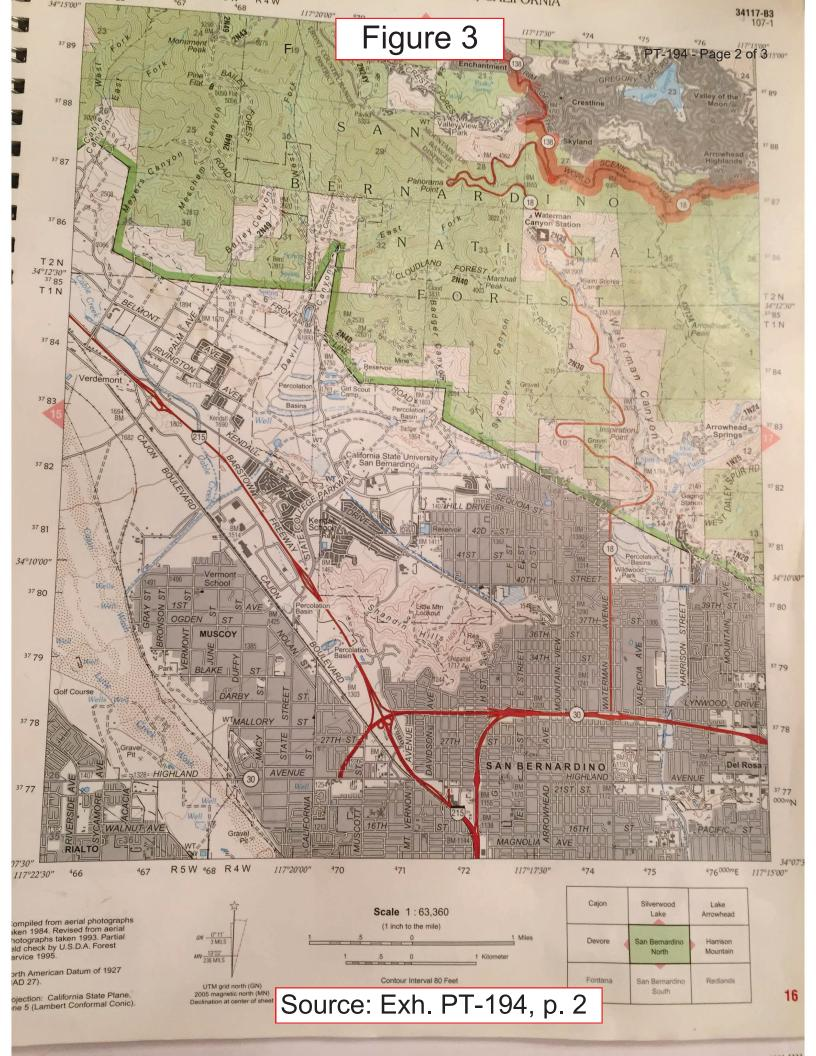


Figure 2 Local Area Map





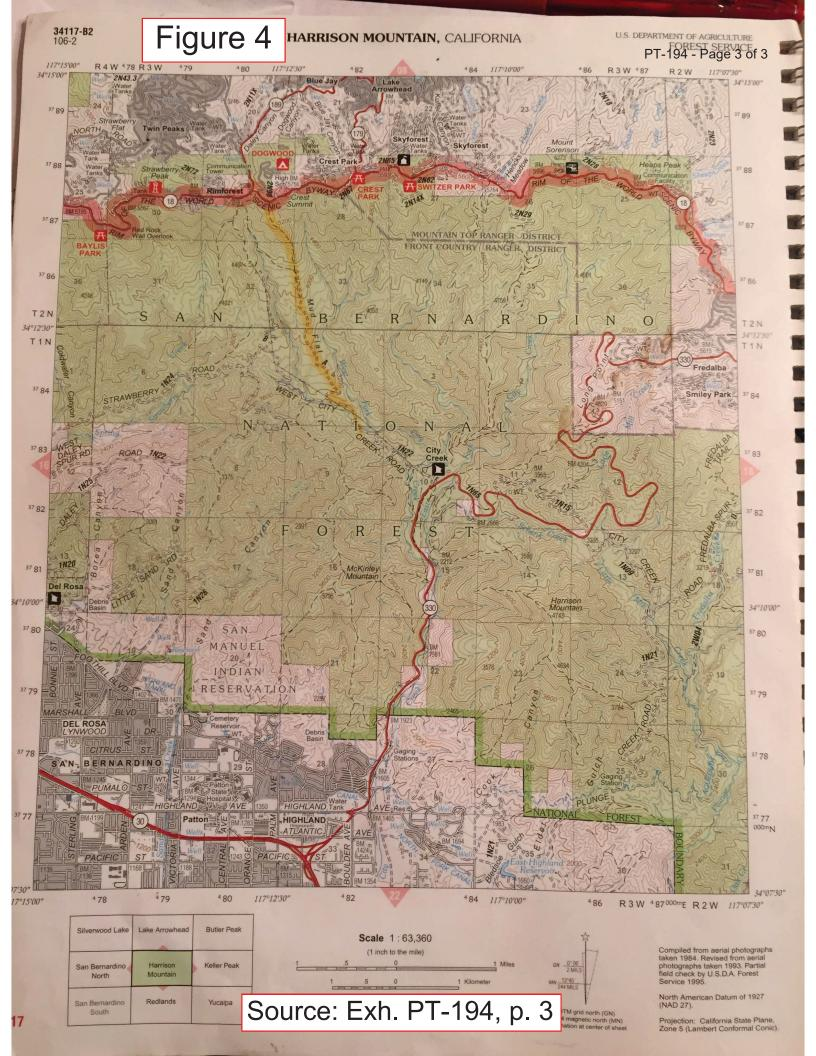
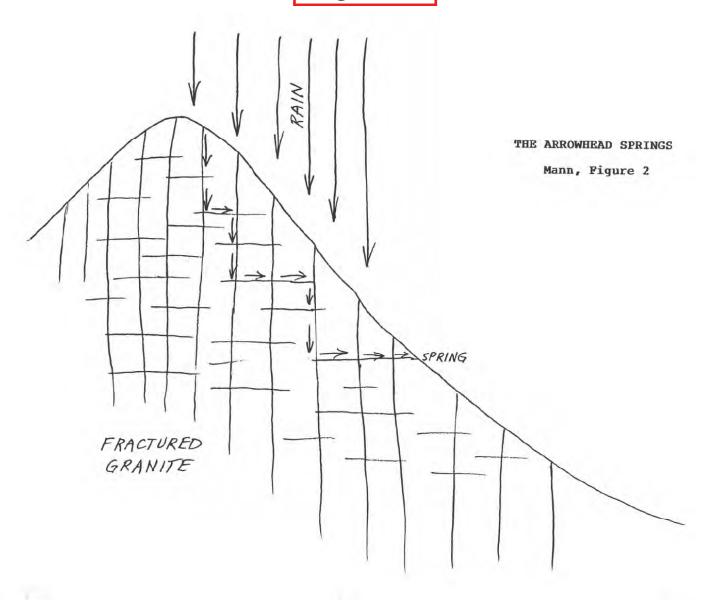


Figure 5

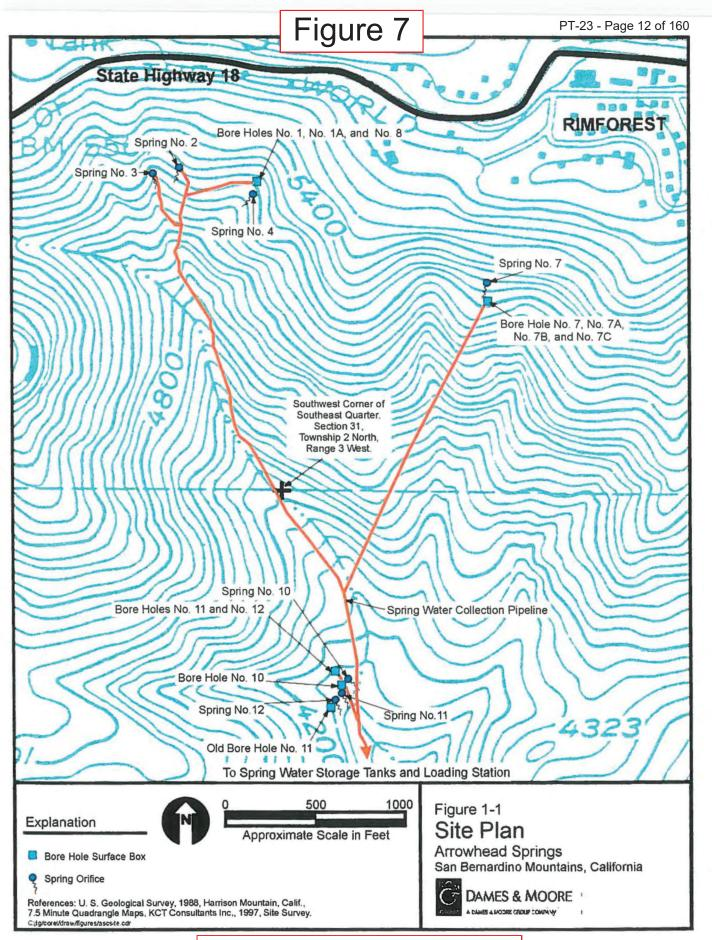


Source: Exh. PT-12, p. 15, from PT-127, p. 11

Figure 6

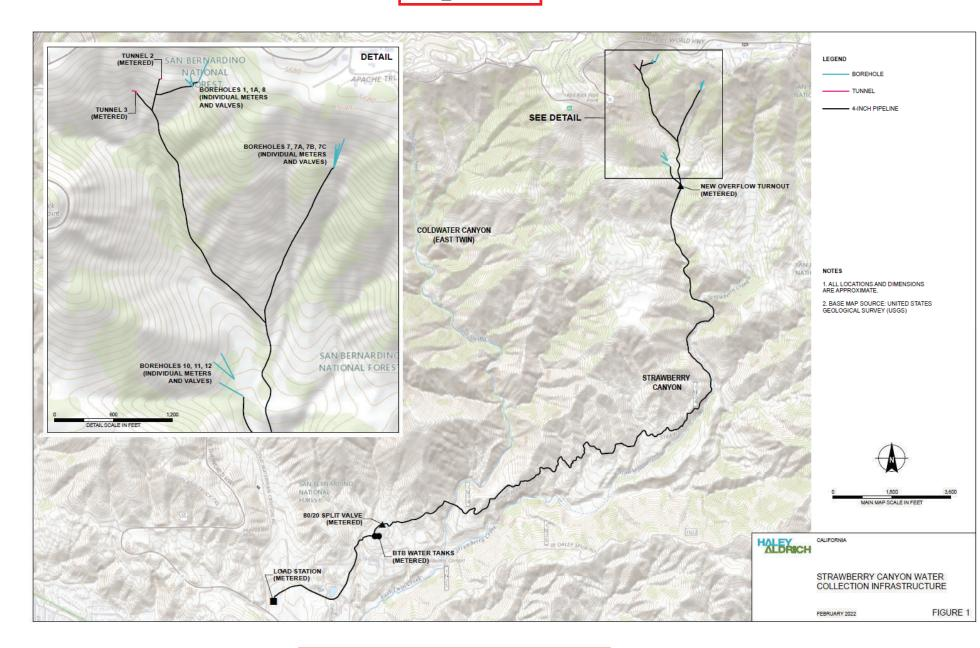


Source: Exh. PT-319, p. 5



Source: Exh. PT-23, p. 12

Figure 8



Source: Exh. BTB-9, p. 3

3