CHRISTOPHER J. MCNEVIN (SBN 109603) AMY E. GAYLORD (SBN 217553) PILLSBURY WINTHROP SHAW PITTMAN LLP 2 Four Embarcadero Center, Suite 2200 San Francisco, CA 94111 3 Telephone: (415) 983-1000 Facsimile: (415) 983-1200 E-mail: amy.gaylord@pillsburylaw.com 5 Attorneys for Petitioner, CHEVRON CORPORATION 6 7 STATE WATER RESOURCES CONTROL BOARD 8 9 10 In the Matter of the California Regional 11 CHEVRON CORPORATION'S Water Quality Control Board – Los Angeles PETITION FOR REVIEW OF 12 Region Cleanup and Abatement Order No. CLEANUP AND ABATEMENT R4-2013-0007 Directed to Chevron ORDER; REQUEST FOR HEARING, AND REQUEST FOR STAY Corporation for Site/Case: Dominguez 13 Channel, South of Carson Street, Carson, 14 California (SCP No. 1264; File No. 11-184) 15 16 17 18 19 20 21 22 23 24 25 26 27

Received MR 2013 Office of the Chief Counsel

1	1. PETITION FOR REVIEW OF CLEANUP AND ABATEMENT ORDER.
2	Pursuant to section 13304 of the California Water Code and section 2050 of Title 23
3	of the California Code of Regulations ("CCR"), Chevron Corporation ("Petitioner")
4	petitions the State Water Resources Control Board ("State Board") to review the February
5	8, 2013 issuance of Cleanup and Abatement Order No. R4-2013-0007 ("Order") by the
6	California Regional Water Quality Control Board, Los Angeles Region ("Regional Board").
7	A true and correct copy of the Order is attached as Exhibit 1 to the declaration of Todd
8	Littleworth, concurrently submitted in support of this Petition (hereafter "Littleworth
9	Decl.").
0	Pursuant to Section 13320 of the California Water Code and Section 2053 of Title
1	23 of the California Code of Regulations, Petitioner also requests that an order be issued
12	staying the effect of the Order as to Petitioner, and requests a hearing on this Petition.
13	A. NAME, ADDRESS, TELEPHONE NUMBER AND EMAIL ADDRESS
4	OF PETITIONER.
5	Petitioner's contact information is as follows:
6	Chevron Corporation
7	Attn: Mr. Todd Littleworth, Esq. Chevron Corporation - Law Department
8	6001 Bollinger Canyon Road San Ramon, California 94583
9	Telephone: (925) 842-9159 Email: TLittleworth@chevron.com
20	Petitioner requests that copies of all communications and documents relating to this
21	Petition also be sent to:
22	Amy E. Gaylord, Esq.
23	Pillsbury Winthrop Shaw Pittman LLP Four Embarcadero Center, Suite 2200
24	San Francisco, CA 94111 Telephone: (415) 983-7262
25	Email: amy.gaylord@pillsburylaw.com
26	
27	
28	

1	B. THE SPECIFIC ACTION OF THE REGIONAL BOARD WHICH
2	THE STATE BOARD IS REQUESTED TO REVIEW.
3	Petitioner requests that the State Board review the Regional Board's issuance of its
4	February 8, 2013 Cleanup and Abatement Order No. R4-2013-0007 relating to Site/Case:
,5	Dominguez Channel, South of Carson Street, Carson, California (SCP No. 1264; File No.
6	11-184) as it is directed to Chevron Corporation.
7	C. THE DATE ON WHICH THE REGIONAL BOARD ACTED.
8	The Regional Board acted on February 8, 2013 when it issued the Order.
9	D. STATEMENT OF REASONS THE REGIONAL BOARD'S ACTION
10	WAS INAPPROPRIATE AND IMPROPER.
11	The Order to Chevron Corporation is improper for two reasons. First, the Order is
12	premised on the fact that two former pipelines, which Chevron Corporation has never
13	owned or operated, traverse a portion of the site which is the subject of the Order. One of
14	those lines is believed to have been inactive since approximately 1969, and the other is
15	believed to be owned currently by Crimson California Pipeline, L.P. The pipelines
16	historically were owned by Union Oil Company of California ("Union Oil") and/or Unocal
17	Pipeline Company, both of which are distinct corporate entities from Chevron Corporation.
18	• Unocal Pipeline Company is an active California Corporation, and is a wholly
19	owned subsidiary of Union Oil Company of California.
20	• Union Oil Company of California is an active corporate entity in good standing
21	with the State of California. Union Oil Company of California is a wholly
22	owned subsidiary of Unocal Corporation, a Delaware Corporation.
23	• Unocal Corporation is a wholly owned subsidiary of Chevron Corporation.
24	Chevron Corporation is not liable for its subsidiaries' historic pipelines.
25	Second, even if the Order had been directed to the correct corporate entity, it is
26	improper because there is no evidence of a discharge from either of the former Union Oil
27	pipelines. Therefore, there is no evidence that any Union Oil entity or Chevron Corporation
28	"caused or permitted" a discharge from those pipelines or any other relevant source, which 704103849v3 - 3 -

- 1 is a required showing for issuance of a Cleanup and Abatement Order ("CAO") under
- 2 Water Code section 13304.

16

17

18

19

20

21

22

23

24

25

26

27

28

A. Brief History of the Order.

3 4 According to the Order, in January 2011, a petroleum sheen was discovered in the 5 Dominguez Channel near its intersection with Carson Street in Carson, California. See 6 Littleworth Decl., Ex. 1 at ¶ 5. The Dominguez Channel is a concrete lined flood control 7 channel owned and operated by the Los Angeles County Flood Control District ("LAFCD"). It was discovered that petroleum hydrocarbons were being released from the 8 9 Channel bottom as well as from the sub-drain pipe system in the Channel's levees. The 10 petroleum constituents have been characterized by the Regional Board as a mixture of a 11 refinery intermediate (partially-refined petroleum product) primarily in the naptha range, 12 with a small crude oil component representing less than five percent of the product in the 13 least weathered samples. See Littleworth Decl., Ex. 1 at ¶ 6 (Order, citing URS) 14 Corporation, 2012). 15

The Regional Board has not yet identified the source(s) of the sheen. The area where the sheen was discovered is one of naturally occurring crude deposits, and significant petroleum production, including two active refineries. It is also an area of significant petroleum transport, as evidenced by the approximately 26 pipelines identified by the Regional Board in the immediate vicinity if the sheen, at least one of which crosses beneath the Dominguez Channel. See Littleworth Decl., Ex. 2 (Draft Order, Tbl. 1). The Regional Board's consultant, URS, has opined that there are "multiple potential sources." Littleworth Decl., Ex. 1 (Order at Ex. A, p. 1-1). In fact, the technical report prepared for the Regional Board which underlies the Order admits that "the sources of the release have yet to be identified." Id. at p. 2-1.

The Order does not specifically define the geographic area to which it applies, vaguely defining the "Site" as "a section of the Dominguez Channel, approximately 400 feet south of the Carson Street bridge in Carson, California, and the surrounding area where discharges of petroleum hydrocarbons in the subsurface have occurred." Littleworth Decl., 704103849v3

- 1 Ex. 1 at ¶ 5 (Order, citing URS Corporation, 2012).
- 2 After discovery of the sheen, the Regional Board issued a series of investigatory
- 3 orders pursuant to Water Code section 13267 to numerous entities in an effort to determine
- 4 the source of the petroleum in the Dominguez Channel. The first round of investigatory
- 5 orders was issued in April 2011. They were directed at service stations, a few pipeline
- 6 operators, and other industrial/commercial facilities ("Investigatory Orders"). Among the
- 7 facilities subject to these orders was a former Union Oil pipeline running parallel to the
- 8 Dominguez Channel on its East side. Littleworth Decl., Ex. 3. The Investigatory Order
- 9 relating to the former Union Oil pipeline was issued to "Chevron Pipeline." *Id.*
- In a responsive letter to the Regional Board dated May 6, 2011 regarding the Union
- Oil (or Unocal) pipeline, it was explained that "Chevron never operated the pipeline in
- 12 question." Littleworth Decl., Ex. 4 (May 6, 2011 letter). The letter to the Regional Board
- 13 further explained that "[t]o the extent it [any release from the former Unocal pipeline] may
- be a Unocal liability ... it is a historic liability now managed by Chevron Environmental
- 15 Management Company ['CEMC']." Id.
- In the meantime, after the Dominguez Channel sheen was discovered, Resources
- 17 Environmental, LLC ("RELLC") undertook work on behalf of its members-including
- 18 Chevron-to address the sheen. RELLC has been undertaking containment and other
- activities since shortly after the discovery of the sheen and Chevron understands that due to
- 20 RELLC's work, the sheen is no longer present. Littleworth Decl. at ¶ 6; see also, id., Ex. 6.
- On May 17, 2011, the Regional Board issued a CAO to LAFCD, as the owner and
- 22 operator of the Dominguez Channel, directing it to "assess, monitor, cleanup the waste, and
- 23 abate the effects of the ongoing discharge of LNAPL and other wastes within the
- 24 Dominguez Channel, approximately 400 feet south of Carson Street in Carson, California."
- 25 A few months later, in February 2012, the Regional Board rescinded the CAO to LAFCD,
- 26 despite stating that "[a]s the owner of this infrastructure, LAFCD is required to contain and
- 27 clean up the discharge in the channel and channel infrastructure, including the subdrain
- 28 piping and containment of any product discharged to the Dominguez Channel." Littleworth

- 1 Decl., Ex. 6. The Regional Board did not name LAFCD in the instant Order. Littleworth
- 2 Decl., Ex. 1.
- In December 2011, the Regional Board issued a second round of investigatory
- 4 orders under Water Code section 13267 addressing numerous pipelines in the vicinity of the
- 5 Dominguez Channel sheen. These orders required the recipients to prepare and submit
- 6 technical reports identifying all pipelines in the vicinity of the Channel ("Technical Report
- 7 Orders"). CEMC received a Technical Report Order, which required the submission of an
- 8 "inventory of all pipelines ever owned or operated by your company or any affiliated
- 9 company that you are able to reasonably obtain records from that are located within one
- 10 mile of the intersection of Carson Street and the Dominguez Channel in Carson,
- 11 California." Littleworth Decl., Ex. 7.
- 12 CEMC complied with the Technical Report Order, and identified three pipelines
- which may have been historically owned or operated by Union Oil-related entities. Two of
- 14 these pipelines have since been determined to be the same pipeline. See Littleworth Decl.,
- 15 Ex. 1 (Ex. B to Order). The product carried by one of the former Union Oil-related
- pipelines was crude oil. The crude line was sold in 1997 to Tosco, and is believed to have
- been sold again to Crimson California Pipeline, L.P. in 2008. The other former Union Oil-
- related pipeline carried wastewater and possibly crude oil. Documents indicate that a 2,687
- 19 foot section of the wastewater pipeline was sold to Shell in 1969, and thereafter a 10 foot
- 20 section of the line was removed. It is therefore believed that the wastewater line has been
- inactive since as early as 1969. Littleworth Decl., ¶ 9, Ex. 8.
- Based on the information provided in the Technical Reports, in June 2012, the
- 23 Regional Board issued a draft CAO to several current and former pipeline owners and
- 24 operators, including: BP plc c/o Atlantic Richfield Company, CEMC, ExxonMobil
- 25 Corporation c/o ExxonMobil Pipeline Company, Phillips 66, Plains All American Pipeline,
- 26 L.P., and Shell Oil Products US. The Regional Board stated that the rationale for issuance
- 27 of the Draft CAO to these parties was:
- [P]ipeline operations at the Site date back at least 100 years, to 1912. Given the

1	century-long pipeline activities at the Site, it is likely that materials transported through the pipelines at and near the Site may have changed over time and that
2	records of such changes and the use of certain products may not exist. Therefore, the Regional board considers all liquid petroleum pipelines at and
3	near the site, even those without documented products compatible with the naptha-range and crude oil materials, to be suspected discharge points.
4	Littleworth Decl. Ex. 2, (Draft Order at p. 5, ¶11 (emphasis added)). The draft CAO
5	named CEMC as the responsible party for the two former Union Oil-related pipelines on
6	the erroneous and inadequate premise that "CEMC's predecessor companies owned and
7	operated pipelines in the vicinity of the Site CEMC's pipelines reportedly transported
8	crude oil and wastewater. Crude oil has been identified at the Site." Id. at 3.
9	On August 17, 2012, CEMC submitted written comments to the Regional Board,
10 11	challenging the Draft CAO. CEMC noted that the Regional Board incorrectly identified
12	CEMC as a successor to Union Oil Company of California. It stated:
13 14	[A]s a point of clarification, the Draft Order erroneously identifies CEMC as a successor to Union Oil Company of California. See Draft Order pp. 4-1. As stated in a May 6, 2011 letter from CEMC to Samuel Unger, CEMC is not a successor to Unocal, but is an independent company which manages certain historic liabilities, including the Unocal pipelines in issue.
15	Littleworth Decl., Ex. 9 (8/17/12 letter at n. 1). The Regional Board stated in its response
16	to comments (which are incorporated into the final Order) that it revised the final Order to
17	
18	more accurately describe CEMC's relationship to the pipelines. Nevertheless, the Regional
19	Board apparently presumed, without basis, that CEMC was responding to the draft order on
20	behalf of "Chevron Corporation." See, Littleworth Decl., Ex. 1. Based on that incorrect
21	presumption, the final Order incorrectly names Chevron Corporation as the party
22	responsible for the former Union Oil-related pipelines. It does so despite the fact that
23	Chevron Corporation was not named in any prior investigatory orders or in the Draft Order,
24	Littleworth Decl. at ¶ 12, and more importantly, despite the fact that Chevron Corporation
25	has no responsibility for the pipelines in question.
	CEMC further challenged the substance of the Draft Order, noting that Union Oil is
26	not properly named as a responsible party under Water Code section 13304 because there is

-7-

27

28

no evidence of a discharge from the Union Oil pipelines:

1 Basing a cleanup and abatement order on ownership or operation of a pipeline, without some evidence of a discharge from that line during the period of the 2 responsible party's ownership or operation, is not envisioned by Water Code § 13304 and is inconsistent with State Water Board decisions on point. The 3 Water Code requires that to issue a cleanup order, there must be "substantial evidence" that the named party has caused or permitted waste to be discharged into the waters of the State ... Although the Draft Order uses the boilerplate 4 language that "[s]ubstantial evidence" indicates that Unocal ... "caused or permitted waste to be discharged into waters of the state" it fails to identify any 5 evidence of causation or permission to discharge by Unocal ... As indicated 6 above, there is no such evidence.

Littleworth Decl., Ex. 9.

7

20

21

22

23

24

25

26

27

28

8 In response, the Regional Board stated that the Order is appropriate based on the 9 (incorrect) facts that "Chevron or its predecessor owned and operated pipelines in the 10 vicinity of the discharges of waste to the Dominguez Channel, that crude oil has been discharged at the Site, and that the pipelines owned by Chevron or its predecessor were 11 12 used to transport crude oil." Littleworth Decl., Ex. 1. But neither Chevron Corporation nor 13 any Chevron predecessor ever owned or operated these pipelines. More importantly, the 14 Regional Board cited no evidence to indicate that there ever was a leak from these two 15 pipelines, and after diligent search and reasonable inquiry by CEMC on behalf of Union 16 Oil, no such evidence has been discovered. Littleworth Decl. at ¶ 13. In short, the 17 Regional Board's position is that the mere ownership or operation of a pipeline in the 18 vicinity of the site which once carried crude oil is sufficient to be named as a discharger, 19 even absent any evidence of a discharge from that pipeline.

On February 8, 2013, the Regional Board issued the final Order to BP (and related entities), Chevron Corporation, Phillips 66, and Shell Oil Products US.

E. THE MANNER IN WHICH THE PETITIONER IS AGGRIEVED.

Chevron Corporation is aggrieved for two reasons. First, it is being ordered to address contamination even though Chevron Corporation never owned or operated the pipelines in issue and did not cause or permit a discharge from them. Second, even if the Order had been addressed to the proper corporate entity, it should be rescinded because it is not based on any evidence – let alone "substantial evidence" – of any discharge from those pipelines.

-8-

1	F. THE SPECIFIC ACTION BY THE STATE OR THE REGIONAL
2	BOARD THAT PETITIONER REQUESTS.
3	Petitioner requests that the State Board rescind the Order directed to Chevron
4	Corporation.
5	Petitioner also requests a Stay as to Chevron Corporation of the due dates in the
6	Order while this petition is pending.
7	G. STATEMENT OF POINTS AND AUTHORITIES IN SUPPORT OF
8	LEGAL ISSUES RAISED IN THE PETITION.
9	The following statement of points and authorities in support of this petition
10	incorporates the recitation of the facts set forth above.
11	1. The Order Must Be Rescinded Because Chevron Corporation Is Not
12	Liable for its Subsidiary Based Solely on its Status as a Parent
13	Corporation.
14	The Order is directed to Chevron Corporation on the following mistaken premise:
15 16 17	Chevron Corporation's ("Chevron's") predecessor companies owned and operated pipelines in the vicinity of the site. These pipelines and their contents are identified in Exhibit B. Chevron's pipelines reportedly transported crude oil and wastewater, Crude oil has been identified at the Site.
18	Littleworth Decl., Ex. 1, at 3. Exhibit B to the Order identifies two former Union Oil-
19	related pipelines for which it names Chevron Corporation as a responsible party. It states
20	that "Chevron Corporation is named as a successor to Union Oil Company of California
21	and Unocal California Pipeline Company which previously owned the pipeline(s)."
22	Littleworth Decl., Ex. 1 at Ex. B. This statement is incorrect. Chevron Corporation is not a
23	successor to Union Oil Company of California ("Union Oil") or Unocal California Pipeline
24	Company. Unocal Pipeline Company is an active California Corporation, and is a wholly
25	owned subsidiary of Union Oil Company of California. Union Oil Company of California
26	is an active California corporation, and is a wholly owned subsidiary of Unocal
27	Corporation, which is a Delaware company. Unocal Corporation, in turn, is a wholly
2 (

1	owned subsidiary	of Chevron	Corporation.	Littleworth Decl. at '	¶ 11.	Chevron	Corporation
---	------------------	------------	--------------	------------------------	-------	---------	-------------

is a parent company to Union Oil, not its successor.

Chevron Corporation is not liable for the actions of Union Oil. As the United States Supreme Court has recognized, "[i]t is a general principle of corporate law deeply 'ingrained in our economic and legal systems' that a parent corporation ... is not liable for the acts of its subsidiaries." *United States v. Bestfoods*, 118 S. Ct. 1876, 1884 (1998)(internal citations omitted). *Bestfoods* involved a claim under the Comprehensive Environmental Response, Compensation, and Liability Act ("CERCLA") against a parent corporation for the environmental contamination caused by a subsidiary. The Supreme Court relied on "hornbook law" of corporations in the environmental context, finding that the mere ownership of one corporation by another does not trigger environmental liability by the parent for the subsidiary's actions.

Id. at 1886. There is no justification for deviating from this well-ingrained principle here, and the Regional Board's Order to Chevron Corporation based solely on its status as a parent company of Union Oil is improper.

2. The Order Must Be Rescinded Because Chevron Corporation Did Not Cause or Permit a Discharge.

The Water Code requires that a cleanup order must be based on "substantial evidence" that the named party has <u>caused or permitted</u> waste to be discharged into the waters of the State:

Any person who has ... caused or permitted, causes or permits, or threatens to cause or permit any waste to be discharged or deposited where it is, or probably will be, discharged into the waters of the state and creates, or threatens to create, a condition of pollution or nuisance, shall upon order of the regional board, clean up the waste or abate the effects of the waste, or, in the case of threatened pollution or nuisance, take other necessary remedial action,

22.

The *Bestfoods* Court found "there is an equally fundamental principle of corporate law, applicable to the parent-subsidiary relationship as well as generally, that the corporate veil may be pierced and the shareholder held liable for the corporation's conduct when, *inter alia*, the corporate form would otherwise be misused to accomplish certain wrongful purposes, most notably fraud, on the shareholder's behalf. *Bestfoods*, 118 S. Ct. at 1885. There is no basis for piercing Chevron Corporation's corporate veil in this instance.

1	including, but not limited to, overseeing cleanup and abatement efforts.
2	Water Code § 13304 (emphasis added). Here, there is no evidence that Chevron
3	Corporation owned or operated the Union Oil pipelines, or otherwise caused or permitted
4	any discharge from them.
5	In fact, the Regional Board does not even contend that Chevron Corporation owned
6	or operated the pipelines in question. Instead, it premises the Order on the mistaken
7	assumption that Chevron Corporation's "predecessor companies owned and operated
8	pipelines in the vicinity of the Site." Littleworth Decl., Ex. 1 at 3. This is not a case where
9	the environmental liabilities of any Union Oil entity or have been transferred to Chevron
10	Corporation by merger, assumption or otherwise - Chevron Corporation is a parent, not a
11	successor. Littleworth Decl. at ¶ 11. Because there is no evidence that Chevron
12	Corporation directly "caused or permitted" a discharge and the Regional Board does not
13	even contend that there is, the Order is improper and must be rescinded.
14	B. There is No Evidence of a Discharge from the Union Oil Pipelines.
15	Separately, the Order fails because there is no evidence in the record that a
16	discharge occurred from the Union Oil pipelines at all.
17	State Board and state court precedent requires that there be "substantial evidence"
1,8	that a named party "caused or permitted" the discharge of waste in order to uphold a CAO.
19	See, In re Stinnes-Western Chemical Corporation, WQ 86-19 ("We concluded that while
20	we can independently review the Regional Board record, in order to uphold a Regional
21	Board action, we must be able to find that the action was based on substantial evidence.")
22	The State Board repeatedly has confirmed this standard:
23	There must be substantial evidence to support a finding of responsibility for
24	each party named. This means credible and reasonable evidence which indicates the named party has responsibility.
25	In re Exxon Company, et al., WQ 85-7, 1985 WL20026 (Cal.St.Wat.Res.Bd.) at *6. See
26	also, TWC Storage, LLC v. SWRCB, 185 Cal. App. 4 th 291 (2010) (applying the substantial
27	evidence standard to analogous language in Water Code section 13350 which provides that
28	any person who "causes or permits a discharge is strictly liable").

1	In Exxon, the State Board rejected a regional board's attempt to issue a cleanup
2	order under Water Code section 13304 because there was insufficient evidence of
3	ownership of the leaking tanks in issue. Id. at *5. In doing so, the State Board expressly
4	concluded that in order to impose liability under Water Code section 13304 there must be
5	substantial evidence that the named party has caused or permitted a discharge

We recognize the difficult position in which this places the Regional Board. In this case the Regional Board was searching to find responsible parties who could effectuate the cleanup. Fewer parties named in the order may well mean no one is able to clean up a demonstrated water quality problem. We also recognize that the Regional Board does not have infinite resources available to it to extensively search through various county files in a quest for additional information. ... However, in order to name parties ... we believe there should be more evidence than we have before us currently.

Id. Accordingly, in Exxon, spotty tax records were deemed insufficient to establish ownership of tanks and the issuance of the CAO was found improper due to lack of substantial evidence of a discharge by the tank owner. In its response to comments, the Regional Board summarily dismisses the Exxon decision, concluding that it does not apply because the issue in Exxon was whether there was substantial evidence of ownership of the underground storage tanks from which a discharge occurred, whereas here, the question is whether there is substantial evidence of a discharge. The Regional Board's strained argument does not fairly address the substantial evidence requirement.

The authority is clear that there must be substantial evidence that the named party caused or permitted a discharge. The State Board has said, "[i]n cases involving several potentially responsible parties, it is appropriate to name in cleanup orders all parties for which there is reasonable evidence of responsibility. There must be substantial evidence to support a finding for each party named." *In re U.S. Cellulose and Louis J. and Shirley D. Smith*, WQ 92-04, 1992 WL 88723 (Cal. St. Wat. Res. Bd.). Not only must there be substantial evidence that the responsible party caused or permitted the discharge, there also must be substantial evidence that the discharge has caused the contamination to be addressed by the order. *In re HR Texton, Inc.*, WQ 94-2, 1994 WL 86342 (Cal. St. Wat. Res. Bd.) (concluding that there was not substantial evidence in the record to "support a 704103849v3

- 1 conclusion that the discharge of waste from the tanks has likely migrated to ground water,
- 2 [and therefore] it was inappropriate for the RWQCB to [issue a CAO] to require a ground
- 3 water investigation.")
- 4 Here, the Order cites no evidence that Chevron Corporation caused or permitted a
- 5 discharge; in fact, it fails to even assert there was a discharge from the Union Oil pipelines.
- 6 Instead, the Order rests on the mere operation of the pipelines: "The transport of refinery
- 7 intermediate and/or crude oil petroleum products documented to have been transported
- 8 through the Responsible Parties' pipelines is the basis for naming the Responsible Parties."
- 9 Littleworth Decl. at Ex. 1. The Regional Board's position is that the operation of pipelines
- which at some point carried crude is sufficient to impose liability even absent substantial
- 11 evidence of a discharge from those pipelines.
- In support of its position, the Regional Board points to State Board Order WQ 89-13
- 13 (In the Matter of the BOC Group, Inc.) for the proposition that mere operation of a pipeline
- 14 is sufficient evidence to justify issuance of the Order. It argues that in BOC Group, the
- 15 State Board found it proper to name the former owner and operator of an underground
- storage tank as a responsible party because that tank contained contaminants of the type
- 17 found at the site. Accordingly, the Regional Board argues that the mere existence of
- 18 pipelines in the vicinity of the discharge, coupled with the nature of the discharge, is
- sufficient evidence to support the Order. But the facts in BOC Group are distinguishable
- 20 from the instant case. In BOC Group, there was no other reasonably identifiable source of
- 21 the contaminants. Therefore the fact that the UST contained the same contaminant which
- 22 was found in surrounding soil was held to be sufficient circumstantial evidence that it was
- 23 the source.
- In contrast to BOC Group, the Order here identifies 18 different possible sources –
- and the underlying record mentions eight others. But it does not identify a release from
- any of them. In fact, the evidence that has been generated suggests there has not been a
- 27 discharge from the Union Oil pipelines. After the sheen was identified, EPA arranged
- 28 trenching in the vicinity of one of the Union Oil lines. This work did not indicate that the

1	line was a source. The Regional Board disregarded this evidence, saying: "The excavation
2	provided a view of impacts at a single location. It did not investigate impacts below the
3	pipelines nor at other locations along the pipeline run." This response misses the point: the
4	EPA testing gave no indication that the Union Oil line may have been a source, and the
5	Regional Board has no other evidence of a discharge from those lines.
6	Despite two prior rounds of investigatory orders to numerous parties in the vicinity
7	of the Dominguez Channel sheen, there is no evidence to justify concluding that the Union
8	Oil pipelines leaked. There is no evidence of a discharge from these pipelines and the
9	threshold liability standard of Water Code section 13304 has not been met.
10	H. THE PETITION HAS BEEN SENT TO THE REGIONAL BOARD
11	AND TO THE DISCHARGER, IF NOT THE PETITIONER.
12	A copy of this Petition has been sent to the Regional Board, and will be transmitted
13	to the other named parties in the Order.
14	I. THE SUBSTANTIVE ISSUES OR OBJECTIONS RAISED IN THE
	I. THE SUBSTANTIVE ISSUES OR OBJECTIONS RAISED IN THE PETITION WERE RAISED BEFORE THE REGIONAL BOARD.
15	
14 15 16 17	PETITION WERE RAISED BEFORE THE REGIONAL BOARD.
15 16	PETITION WERE RAISED BEFORE THE REGIONAL BOARD. The history of Petitioner's communications with the Regional Board with regard to
15 16 17	PETITION WERE RAISED BEFORE THE REGIONAL BOARD. The history of Petitioner's communications with the Regional Board with regard to this Order is set forth above. Petitioner was not named in any prior or draft order and
15 16 17 18	PETITION WERE RAISED BEFORE THE REGIONAL BOARD. The history of Petitioner's communications with the Regional Board with regard to this Order is set forth above. Petitioner was not named in any prior or draft order and therefore Petitioner had no opportunity to provide comment. However, Petitioner's
15 16 17 18 19 20	PETITION WERE RAISED BEFORE THE REGIONAL BOARD. The history of Petitioner's communications with the Regional Board with regard to this Order is set forth above. Petitioner was not named in any prior or draft order and therefore Petitioner had no opportunity to provide comment. However, Petitioner's affiliated company, CEMC, was named in the draft order and provided comments in a letter
115 116 117 118 119 220 221	PETITION WERE RAISED BEFORE THE REGIONAL BOARD. The history of Petitioner's communications with the Regional Board with regard to this Order is set forth above. Petitioner was not named in any prior or draft order and therefore Petitioner had no opportunity to provide comment. However, Petitioner's affiliated company, CEMC, was named in the draft order and provided comments in a letter attached to the Declaration of Todd Littleworth as Exhibit 9.
115 116 117 118 119 220 221 222	PETITION WERE RAISED BEFORE THE REGIONAL BOARD. The history of Petitioner's communications with the Regional Board with regard to this Order is set forth above. Petitioner was not named in any prior or draft order and therefore Petitioner had no opportunity to provide comment. However, Petitioner's affiliated company, CEMC, was named in the draft order and provided comments in a letter attached to the Declaration of Todd Littleworth as Exhibit 9. J. THE PETITIONER REQUESTS A HEARING ON THE ORDER.
115 116 117 118 119 220 221 222 223	PETITION WERE RAISED BEFORE THE REGIONAL BOARD. The history of Petitioner's communications with the Regional Board with regard to this Order is set forth above. Petitioner was not named in any prior or draft order and therefore Petitioner had no opportunity to provide comment. However, Petitioner's affiliated company, CEMC, was named in the draft order and provided comments in a letter attached to the Declaration of Todd Littleworth as Exhibit 9. J. THE PETITIONER REQUESTS A HEARING ON THE ORDER. Petitioner requests a hearing on the Order. In support of this request, it makes the
15 16 17 18	PETITION WERE RAISED BEFORE THE REGIONAL BOARD. The history of Petitioner's communications with the Regional Board with regard to this Order is set forth above. Petitioner was not named in any prior or draft order and therefore Petitioner had no opportunity to provide comment. However, Petitioner's affiliated company, CEMC, was named in the draft order and provided comments in a letter attached to the Declaration of Todd Littleworth as Exhibit 9. J. THE PETITIONER REQUESTS A HEARING ON THE ORDER. Petitioner requests a hearing on the Order. In support of this request, it makes the following points:
15 16 17 18 19 20 21 22 23 24	PETITION WERE RAISED BEFORE THE REGIONAL BOARD. The history of Petitioner's communications with the Regional Board with regard to this Order is set forth above. Petitioner was not named in any prior or draft order and therefore Petitioner had no opportunity to provide comment. However, Petitioner's affiliated company, CEMC, was named in the draft order and provided comments in a letter attached to the Declaration of Todd Littleworth as Exhibit 9. J. THE PETITIONER REQUESTS A HEARING ON THE ORDER. Petitioner requests a hearing on the Order. In support of this request, it makes the following points: A summary of the arguments that Petitioner wishes to make at the hearing is

Petitioner may supplement the testimony or evidence at the hearing.

II. REQUEST FOR STAY.

1

- 2 Petitioner requests a stay of the Order pending resolution of the issues raised in this
- 3 Petition. This stay request is based on the accompanying declarations of Todd Littleworth
- 4 and Rick Horn that demonstrate the legal grounds set forth below.
- 5 Pursuant to section 2053 of the State Board's regulations (23 CCR § 2053), the
- 6 effects of an order shall be stayed if the petitioner shows:
- 7 (1) Substantial harm to petitioner or to the public interest if a stay is not granted;
- 8 (2) A lack of substantial harm to other interested parties and to the public if a
- 9 stay is granted; and
- 10 (3) Substantial questions of fact or law regarding the disputed action exist.
- 11 These requirements are met in this case.

12 A. <u>Petitioner Will Suffer Substantial Harm if a Stay Is Not Granted.</u>

- The Order requires significant investigation and cleanup of a vaguely defined
- 14 "Site," and provides deadlines for the completion of significant and expensive work over
- 15 the next six months, including the following:
- Submission of a work plan for the containment of petroleum wastes from an
- undefined area, as well as a work plan for the removal and disposal of hydrocarbons
- within the Dominguez Channel sub-drain systems by April 30, 2013;
- Submission of a master work plan by May 31, 2013;
- Submission of a workplan for groundwater monitoring by April 2, 2013;
- Submission of a Site Conceptual Model by July 1, 2013 or sooner;
- Submission of an initial groundwater monitoring report by July 31, 2013; and
- Submission of an Interim Remedial Action Plan by August 30, 2013.
- 24 Other significant action items such as preparation of a Human Health Risk Assessment,
- 25 conducting Remedial Action, development of a comprehensive Remedial Action Plan
- 26 ("RAP"), and Implementation of the RAP, are required by the Order but the due dates for
- 27 these activities have not been determined. Littleworth Decl., Ex. 1.

The cost of satisfying the Order's directives is presently incalculable, but given the breadth of the Order and the overly broad definition of "Site", costs to comply could total several millions of dollars. Horn Decl. at ¶3.

The Order puts Petitioner in a prejudicial bind. If Petitioner complies with the Order pending appeal, it will have to spend significant sums with no hope of recouping them except through expensive cost recovery litigation. If Petitioner declines to expend money, time, and resources in an effort to comply with the Order, it becomes exposed to significant daily penalties for non-compliance. Therefore, if a stay is not granted, Petitioner would be faced with a no-win scenario: expend substantial sums to comply with an improperly issued Order, or face substantial monetary penalties for failure to comply. A stay until the State Board rules on the merits of the petition would solve this problem and save Petitioner from significant and substantial monetary harm. Littleworth Decl. at ¶ 14; Horn Decl. at ¶ 4.

B. The Public Will Not Be Substantially Harmed If a Stay Is Granted.

There is no information indicating that the Union Oil pipelines are a source of discharge to the Dominguez Channel. Moreover, RELLC has been addressing the sheen in the Dominguez Channel and the sheen has not reappeared. Littleworth Decl. at ¶ 7. As a result, the public will not be harmed by issuance of a stay with regard to the Order. The Regional Board acknowledged as much in February 2012 when it rescinded its Cleanup and Abatement order to LAFCD; it withdrew the order to LAFCD because RELLC had taken action to address the problem. *Id.* at Ex. 6 (Regional Board rescinded the CAO to LAFCD noting, "RELLC is taking actions to remove hydrocarbons and prevent the possible migration of hydrocarbons within the sub-drain systems"). In fact, in its response to comments, the Regional Board acknowledges the sheen is no longer present, but speculates that it might return in the future. Littleworth Decl. at Ex. 1, p. 6. Future speculative harm is an insufficient basis to deny the stay request.

C. The Petition Raises Substantial Questions of Law and Fact.

2	As discussed above, there are significant questions of law and fact raised by this
3	Petition. As a matter of law, Chevron Corporation is not the proper corporate entity to be
â	named in the Order because it never owned or operated the Union Oil pipelines, and is a
5	parent not a successor-to the former owner/operator. Even if the proper corporate entity
6	had been named, there is not substantial evidence on which to name the owner or operator
7	of the two pipelines because there is no evidence of a discharge from them. The mere
8	operation of pipelines carrying crude oil is an insufficient basis for issuance of the Order,
9'	and the Regional Board's insistence that this is an adequate basis to name a discharger is a
fo	significant misinterpretation of California law.
11	There are significant issues of fact and law that are sufficient to warrant a stay.

By:

12 Dated: March 8, 2013

Respectfully submitted, 13

14

15

-

PILLSBURY WINTHROP SHAW PITTMAN LLP AMY E. GAYLORD Four Embarcadero Center, Suite 2200

San Francisco, CA 94105-2228

Attorneys for Petitioner CHEVRON CORPORATION

17

16

18

19

20

21 22

23

24

25 26

27

1	CHRISTOPHER J. MCNEVIN (SBN 109603) AMY E. GAYLORD (SBN 217553)	
2	PILLSBURY WINTHROP SHAW PITTMAN	LLP
2	Four Embarcadero Center, Suite 2200	•
3	San Francisco, CA 94111 Telephone: (415) 983-1000	
4	Facsimile: (415) 983-1200	
5	E-mail: amy.gaylord@pillsburylaw.com	
6	Attorneys for Petitioner, CHEVRON CORPORATION	
7		
8	STATE WATER RESOUR	CES CONTROL BOARD
9		
10		
11	In the Matter of the California Regional)	DECLARATION OF RICHARD G.
12	Water Quality Control Board – Los Angeles) Region Cleanup and Abatement Order No.)	HORN IN SUPPORT OF CHEVRON CORPORATION'S PETITION FOR
13	R4-2013-0007 Directed to Chevron (Corporation for Site/Case: Dominguez (Case: Dominguez (Ca	REVIEW OF CLEANUP AND ABATEMENT ORDER; REQUEST
	Channel, South of Carson Street, Carson, California (SCP No. 1264; File No. 11-184)	FOR HEARING, AND REQUEST FOR STAY
15	.)	
16		
	· · · · · · · · · · · · · · · · · · ·	
17		
18		
	•	
19		
20.		
21		
22		
23		
24		
25		
26		
27		
28		

- I. Richard G. Horn, declare and state as follows:
- 1. I am the 76 Products Manager for Chevron Corporation's affiliate company,
- 3 Chevron Environmental Management Company ("EMC"). EMC is charged with managing
- 4 remediation of historic liabilities for Chevron Corporation affiliates. This declaration is
- 5 submitted in support of Chevron Corporation's Petition to the State Board challenging the
- 6 February 8, 2013 issuance of Cleanup and Abatement Order No. R4-2013-0007 ("Order")
- 7 by the California Regional Water Quality Control Board, Los Angeles Region ("Regional
- 8 Board"). Unless otherwise stated, I have personal knowledge of the matters stated herein
- 9 and could and would testify competently thereto.
- 10 2. I have worked for EMC since August 2005 during which time my primary
- job function has been the management and oversight of environmental remediation projects
- for historic liabilities. Prior to August 2005, I worked in a similar capacity for Union Oil
- 13 Company of California ("Union Oil"). I have worked in California since 2002, and prior to
- 14 that I worked for Union Oil in various locations throughout the eastern and middle United
- 15 States, managing a portfolio of projects consisting of service stations, terminals and
- refineries. In the past 20 years, I have either directly managed or overseen project
- 17 managers who managed, approximately 1,500 distinct environmental projects. I have first-
- hand knowledge of the costs generally incurred to undertake the directives set forth in the
- 19 Order.

- 20 3. The cost of satisfying the Order's directives is presently incalculable, but
- 21 given the breadth of the Order and the broad definition of "Site," costs to comply could
- 22 total several millions of dollars.
- 23 4. The Order puts Petitioner in a prejudicial bind. If Petitioner complies with
- 24 the Order pending appeal, it will have to spend significant sums with no hope of recouping
- 25 them except through expensive cost recovery litigation. If Petitioner declines to expend
- 26 money, time, and resources in an effort to comply with the Order, it becomes exposed to
- 27 significant daily penalties for non-compliance. Therefore, if a stay is not granted, Petitioner
- 28 would be faced with a no-win scenario: expend substantial sums to comply with an

1	improperly issued Order, or face substantia	al monetary penalties for failure to comply. A
2	stay until the State Board rules on the meri	ts of the petition would solve this problem and
3	save Petitioner from significant and substa	ntial monetary harm.
4	I certify under penalty of perjury un	nder the laws of the State of California that the
-5	foregoing is true and correct.	
6	Dated this $\frac{g}{2}$ th day of March 2013	3, in San Ramon, California.
7		Q1/1.//
8		By Child 6 - Ton
9		Richard G. Horn
10		
11		
12		•
13	·	
14		
15		
16		
17		
18		
19		
20		
21		
22		
23		
24		
25		
26		
2728		
28		

CHRIST(CANT OND (CD	NI 0172CO)	/		
AMY E. ' PILLSRI	GAYLORD (SB	N 217553) P SHAW PITTMA	NIIP		
	parcadero Center		TA DDI		
	cisco, CA 94111				
Telephon	e: (415) 983-10	00	•		
Facsimile	: (415) 983-120	0			
E-mail: a	my.gaylord@pil	llsburylaw.com			
Attornosis	for Potitioner		•		•
THEVRO	s for Petitioner, ON CORPORAT	ION			
	on cold old if	1011			
	3			0	
	STATE V	VATER RESOU	RCES CONTRO	OL BOARD	
	•	•			
			_	,	
	tter of the Califo		,	TION OF TODI	
Vater Qu	ality Control Bo	ard – Los Angeles		RTH IN SUPP	
Region C	leanup and Abat	ement Order No.		CORPORATION DE L'INVENTAGE	
	0007 Directed to on for Site/Case			FOR REVIEW AND ABATEM	
		Street, Carson,		EQUEST FOR I	
v ananner.				QUEST TORI	
				EST FOR STA	Y
		; File No. 11-184)		EST FOR STA	\mathbf{Y}
				EST FOR STA	\mathbf{Y}
				EST FOR STA	Y
				EST FOR STA	Y
				EST FOR STA	Y
				EST FOR STA	Y
				EST FOR STA	Y
				EST FOR STA	Y
				EST FOR STA	Y
				EST FOR STA	Y
	a (SCP No. 1264	; File No. 11-184)	AND REQU	EST FOR STA	Y
		; File No. 11-184)		EST FOR STA	Y
	a (SCP No. 1264	; File No. 11-184)	AND REQU	EST FOR STA	Y
	a (SCP No. 1264	; File No. 11-184)	AND REQU		Y
	a (SCP No. 1264	; File No. 11-184)	AND REQU	EST FOR STA	Y
	a (SCP No. 1264	; File No. 11-184)	AND REQU		Y
	a (SCP No. 1264	; File No. 11-184)	AND REQU		Y
	a (SCP No. 1264	; File No. 11-184)	AND REQU		Y
	a (SCP No. 1264	; File No. 11-184)	AND REQU		
California	a (SCP No. 1264	; File No. 11-184)	AND REQU		
	a (SCP No. 1264	; File No. 11-184)	AND REQU		Y
California	a (SCP No. 1264	; File No. 11-184)	AND REQU		
California	a (SCP No. 1264	; File No. 11-184)	AND REQU		
California	a (SCP No. 1264	; File No. 11-184)	AND REQU		

- I, Todd Littleworth, declare and state as follows:
- 1. I am a licensed attorney employed by Chevron Corporation in San Ramon,
- 3 California. This declaration is submitted in support of Chevron Corporation's Petition to
- 4 the State Board challenging the February 8, 2013 issuance of Cleanup and Abatement Order
- 5 No. R4-2013-0007 ("Order") by the California Regional Water Quality Control Board,
- 6 Los Angeles Region ("Regional Board"). Unless otherwise stated, I have personal
- 7 knowledge of the matters stated herein and could and would testify competently thereto.
- 8 2. A true and correct copy of the Order is attached as Exhibit 1 hereto.
- 9 3. A true and correct copy of the Draft Cleanup and Abatement Order issued by
- the Regional Water Quality Control Board on June 20, 2012 is attached hereto as Exhibit 2.
- 4. A true and correct copy of the investigatory order issued on April 26, 2011 to
- "Chevron Pipeline" is attached hereto as Exhibit 3.
- 5. On May 6, 2011, I submitted a letter to Samuel Unger, Executive Officer of
- 14 the Regional Board responding to the April 26, 2011 order issued to Chevron Pipeline. A
- true and correct copy of that letter is attached as Exhibit 4.
- 6. A true and correct copy of the May 17, 2011 Cleanup and Abatement Order
- 17 to the Los Angeles Flood Control District is attached hereto as Exhibit 5. On August 16,
- 18 2011, the Regional Board rescinded that Order by letter, a copy of which is attached hereto
- 19 as Exhibit 6.
- 20 7. After the Dominguez Channel sheen was discovered, Resources
- 21 Environmental, LLC ("RELLC") undertook work on behalf of its members-including
- 22 Chevron-to address the sheen. RELLC has been undertaking containment and other
- 23 activities since shortly after the discovery of the sheen and I understand that due to
- 24 RELLC's work, the sheen is no longer present.
- 25 8. On December 13, 2011, Chevron Environmental Management Company
- 26 ("CEMC") received a Technical Report Order from the Regional Board, a true and correct
- 27 copy of which is attached hereto as Exhibit 7.

- 1 9. CEMC timely complied with this Technical Report Order, and identified
- 2 three possible, former Union Oil pipelines, two of which have since been determined to be
- 3 the same line. The product carried by one of the former Union Oil-related pipelines was
- 4 crude oil. The crude line was sold in 1997 to Tosco, and is believed to have been sold
- 5 again to Crimson California Pipeline, L.P. in 2008. The other former Union Oil-related
- 6 pipeline (believed to be inactive) carried wastewater and possibly crude oil. Documents
- 7 indicate that a 2,687 foot section of the wastewater pipeline was sold to Shell in 1969, and
- 8 thereafter a 10 foot section of the line was removed. It is therefore believed that the
- 9 wastewater line has been inactive since as early 1969. CEMC's response to the Technical
- 10 Report Order is attached hereto as Exhibit 8.
- 10. On August 17, 2012, CEMC submitted written Comments to the Regional
- 12 Board, challenging the Draft CAO. A true and correct copy of CEMC's August 17, 2012
- response to the Draft CAO is attached hereto as Exhibit 9.
- 14 11. Unocal Pipeline Company is an active California Corporation, and is a
- 15 wholly owned subsidiary of Union Oil Company of California. Union Oil Company of
- 16 California is an active corporate entity in good standing with the State of California. Union
- 17 Oil Company of California is a wholly owned subsidiary of Unocal Corporation, a
- 18 Delaware Corporation. Neither Union Oil entity is a predecessor to Chevron Corporation;
- 19 rather, Unocal Corporation is a wholly owned subsidiary of Chevron Corporation.
- 20 12. Chevron Corporation was not named as a responsible party for the
- 21 Dominguez Channel sheen in any of the prior investigatory orders relating to the
- 22 Dominguez Channel or in the Draft Order.
- 23 13. In response to the various investigatory orders issued with relation to the
- 24 Dominguez Channel, I directed that a diligent search be undertaken for records relating to
- 25 any pipelines owned by any Chevron-related entities in the vicinity of the Dominguez
- 26 Channel. The result of that search was provided to the Regional Board (see, Exhibit 8 to
- 27 this Declaration). We have identified no evidence that the Union Oil-related pipelines
- 28 which were identified ever leaked, and I am not aware of any such evidence.

1	14. If Petitioner complies with the Order pending appeal, it will have to spend
2	significant sums. If Petitioner declines to expend money, time, and resources in an effort to
3	comply with the improper Order, it becomes exposed to significant daily penalties for non-
4	compliance. If a stay is not granted, Petitioner would be faced with a no-win scenario:
5	expend substantial sums or face substantial monetary penalties for failure to comply. A
6	stay until the State Board rules on the merits of the petition would solve this problem and
7	save Petitioner from significant and substantial monetary harm.
8	I certify under penalty of perjury under the laws of the State of California that the
9	foregoing is true and correct.
10	Dated this 1 th day of March, 2013, in San Ramon, California.
11	
12	By Al Litture
13	Todd Littleworth
14	
15	
16	
17	
18	
19	
20	
21	
22	
23	
24	
25	
26	
27	
28	

EXHIBIT 1





CERTIFIED MAIL

Los Angeles Regional Water Quality Control Board

February 8, 2013

Mr. Darrell Fah BP p.l.c., BP Pipelines (North America) Inc., and/or other BP Entity 4 Centerpointe Drive La Palma, CA 90623 CERTIFIED MAIL RETURN RECEIPT REQUESTED 7011 3500 0003 5491 0681

RETURN RECEIPT REQUESTED

7011 3500 0003 5491 0698

Mr. Ben Terry Chevron Corporation c/o Chevron Environmental Management Company 6101 Bollinger Canyon Road San Ramon, CA 94583

Mr. Louis S. Mosconi

Phillips 66

3900 Kilroy Airport Way, Suite 210

Long Beach, CA 90806

CERTIFIED MAIL

RETURN RECEIPT REQUESTED

7012 1640 0000 6228 4830

Mr. Eugene Freed Environmental Services Shell Oil Products US 20945 S. Wilmington Avenue Carson, CA 90810

CERTIFIED MAIL
RETURN RECEIPT REQUESTED
7012 1640 0000 6228 4892

SUBJECT:

CLEANUP AND ABATEMENT ORDER NO. R4-2013-0007

PURSUANT TO CALIFORNIA WATER CODE SECTION 13304

SITE/CASE:

DOMINGUEZ CHANNEL, SOUTH OF CARSON STREET CARSON, CALIFORNIA (SCP NO. 1264; FILE NO. 11-184)

Dear Mr. Fah, Mr. Terry, Mr. Mosconi, and Mr. Freed:

The California Regional Water Quality Control Board, Los Angeles Region (Regional Board) is the public agency with primary responsibility for the protection of ground and surface water quality for all beneficial uses within major portions of Los Angeles County and Ventura County, including the area referred to as the Dominguez Channel, in the vicinity of Carson Street in Carson, California (referred herein as the Site). Regional Board staff recently performed an evaluation of environmental conditions at the Site and identified areas requiring additional delineation and remediation. In accordance with the Regional Board's responsibilities for the protection of water quality and beneficial uses, enclosed is Cleanup and Abatement Order No. R4-2013-0007 (CAO), directing you to assess, monitor, cleanup, and abate the effects of wastes discharged to the soil, soil vapor, groundwater, and surface water at and near the Dominguez Channel (south of Carson Street) in Carson, California. This CAO was prepared pursuant to sections 13267 and 13304 of the California Water Code.

MARIA MEHRANIAN, CHAIR | SAMUEL UNGER, EXECUTIVE OFFICER

A draft of this CAO (Draft CAO No. R4-2012-0103) was provided to you on June 20, 2012, inviting comments. The attached CAO R4-2013-0007 contains changes based upon the comments we received. Our responses to comments received are provided in the enclosed table, *Responsiveness Summary – Draft Cleanup and Abatement Order R4-2012-0103*.

Any person aggrieved by this action of the Regional Water Board may petition the State Water Board to review the action in accordance with Water Code section 13320 and California Code of Regulations, title 23, section 2050 and following. The State Water Board must *receive* the petition by 5:00 p.m., 30 days after the date of this Order, except that if the thirtieth day following the date of this Order falls on a Saturday, Sunday, or state holiday, the petition must be received by the State Water Board by 5:00 p.m. on the next business day. Copies of the law and regulations applicable to filing petitions may be found on the Internet at http://www.waterboards.ca.gov/public_notices/petitions/water_quality or will be provided upon request.

Should you have any questions, please contact Mr. Greg Bishop at (213) 576-6727 or gbishop@waterboards.ca.gov.

Sincerely,

Samuel Unger, P.E.

Executive Officer

Enclosure:

Responsiveness Summary – Draft Cleanup and Abatement Order R4-2013-0007

cc: (via e-mail)

Mr. Larry Alexander, Crimson Pipeline, L.P.

Ms. Mary Jo Anzia, AECOM

Mr. Lalo Bakhoum, South Coast Air Quality Management District

Mr. Hector Bordas, Los Angeles County Department of Public Works/Flood Control District

Mr. Edward Boyes, California Dept. of Fish and Game

Mr. Jason Clark, Air Products and Chemicals, Inc.

Mr. Christian Corbo, California Dept. of Fish and Game

Ms. Adriana Crasnean, Cal Fire

Ms. Donna DiRocco, BP Pipelines

Mr. Matthew Dunne, Exxon-Mobil Corporation

Ms. Patricia Elkins, City of Carson

Mr. John Englehardt, Resource Environmental, LLC

Mr. Mark Fahan, Holguin, Fahan & Associates, Inc.

Mr. Dan Fischman, Phillips 66

Mr. Daniel Gabel, Tesoro Refining and Marketing Company

Ms. Amy Gaylord, Pillsbury Winthrop Shaw Pittman LLP

Mr. Julio Gonzalez, City of Carson

Mr. Bob Gorham, Cal Fire

Mr. Marc Greenberg, Keesal, Young & Logan

Mr. Ngiabi Gicuhi, Plains All American Pipeline, L.P.

Mr. John Hawkinson, Carson Estate Companies

Mr. Gary Hildebrand, Los Angeles County Department of Public Works/Flood Control District

Mr. Corey Kong, California Dept. of Fish and Game

Mr. Joe Liles, URS Corporation

Mr. Todd Littleworth, Chevron Corporation, Chevron Law Group

Mr. Chuck MacDonald, Cal Fire

Mr. Sean Moe, California Dept. of Fish and Game

Mr. George Phair, Resource Environmental, LLC

Mr. Martin Powell, USEPA

Mr. Ron Prowell, Prowell Family Trust

Mr. David Randall, URS Corporation - North Carolina

Mr. Ian Robb, Chevron Environmental Management Company

Ms. Adriane R. Simon, ExxonMobil Corporation c/o ExxonMobil Pipeline Company

Mr. Rob Speer, Chevron Environmental Management Company

Mr. Robert Stechmann, Stechmann Geoscience, Inc.

Mr. Fred Stroud, USEPA

Ms. Michelle Tsiebos, Los Angeles County Department of Environmental Health

Mr. Greg Vogelpohl, Resource Environmental, LLC

Ms. Diane Wachi, City of Carson

Mr. Barry White, City of Carson

Mr. Jerome Zimmerle, URS Corporation

Responsiveness Summary - Draft Cleanup and Abatement Order R4-2012-0103

Submission Author	Shell Oil Products US (Shell), July 12, 2012	City of Carson, August 14, 2012	Pillsbury Winthrop Shaw Pittman LLP (CEMC), August 17, 2012	ExxonMobil Pipeline Company (EMPCo), August 17, 2012	Atlantic Richfield Company (BP), August 17, 2012	Downey Brand Attorneys LLP (Plains), August 17, 2012	
Submissio	1	2	. 3	4	5	9	

Author/ Comment No.	Comment	LARWQCB Response
Shell	First Page, Second Paragraph, Definition of Site: The definition of "Site"	The Regional Board's intent is that the waste constituents present in the Dominguez
-1	Should reference the diagram on Figure 1 and be sufficiently precise and	Channel, its intrastructure, and the surrounding area impacted by the same waste
	geographically limited for the CAO to be legally effective and efficiently administered. The "Site" description can be revised as necessary if and	constituents are addressed by the CAO. We recognize that the full extent of impact is not yet defined, but definition of the plume extent is one of the goals of the CAO.
	when release location(s) which have impacted the Dominguez Channel	
-	41	The definition of "Site" has been revised in the second paragraph of the CAO.
	impacts to the Dominguez Channel, rather than an area-Wide pipeline	The come of the CAO outsude housed clamby shating the imposet to the Demission
	investigation of groundwater cleanup.	The scope of the CAO extends beyond simply abating the impacts to the Dominguez
		Channel, although the Keglonal Board considers the abatement of Impacts to the Dominguez Channel to be a priority.
Shell	Background; Paragraph 1: We understand that the Go Kart World is	The word "former" has been removed.
2	active, not a former business.	
Shell	Background; Paragraph 2: It has yet to be determined that there has	Comment noted. The information available to the Regional Board supports the
3	been a "discharge" from property or equipment owned or operated by	conclusion that the named entities are responsible for at least some of the discharges
	Shell Oil Products US or Shell Oil Company; accordingly, SOPUS objects to	of waste in the area of the Dominquez Channel.
	the inclusion of Shell Oil Products US as a "Discharger" and the statement	
	that it is a Responsible Party in this paragraph. For the same reason,	
	there is no basis for the statement that Shell Oil Products US (as	
	contained within the definition of "Dischargers") has "caused or	
	permitted waste to be discharged or deposited where it is, or probably	
	will be, discharged into the waters of the State" It would be more	
	appropriate to say that the listed companies "may be" Dischargers	
	and/or are "suspected to" have "caused or permitted to be discharged	
	,	
Shell	Background; Paragraph 6: We understand that 26, not 27, pipelines have	This paragraph has been revised to indicate that 26 pipelines exist, with a footnote
4	been identified. Pipelines 1 and 3 refer to the same line.	modification to indicate that Pipelines URS #01 and URS #03 are believed to be the
		same pipeline.

Responsiveness Summary - Draft Cleanup and Abatement Order R4-2012-0103

Author/ Comment No.	Comment	LARWQCB Response
Shell 5	Background; Paragraph 6, Section on Shell Oil Products US: SOPUS requests the Board strike the first paragraph under 6 as it contains	The first paragraph on Shell Oil Products US has been revised to restate the Regional Board's position that the Shell Oil Company inter-refinery pipelines that were located
	multiple allegations that are overbroad ("every type of hydrocarbon	near the Dominguez Channel Site likely contained naptha-range refinery
	produced or used at its refinery"), have not been demonstrated, are not in the administrative record, and are inaccurate. The Board cites as	Intermediates like those detected at the Site. These same lines extend across the WICS site and their contents are documented in the WICS case. The Regional Board
	support a law firm's legal pleading that consists of allegations relating to	believes that the contents of these lines, as alleged in the WICS case, are relevant to
	a contested matter. It is inappropriate to base provisions in this CAO on legal advocacy by Watson Land Company's lawyers (Bright & Best) in an	the Dominguez Channel Site.
	when progressing the State of a legal appeal before the State	This is an important point because the Shell Oil Company inter-refinery pipelines
	water resolutes board. The watson maustral center solutin (witc.) site is not relevant to this matter nor "near" the Site; it is located	present at of near the Dominigues Chamies are the most likely of all the pipelines subject to the CAO to have transported naptha-range refinery intermediates, which
-	approximately one-half mile from the sheen location. Shell did not	are the dominant waste constituent at the Site.
-	operate units that would have generated cracked naphtha until after the	
	pipelines in question were re-routed away from the Dominguez Channel.	We note Shell's acceptance of the final paragraph of this section. The words
	SUPUS IS agreeable With Inclusion of the second paragraph as it	"Iviateriai resembling" nave been inserted Within its final sentence.
	acknowledges the naphtha material is "suspected" and it is generally	
	Collisistent With the One Nepol t. 30003 suggests a wording change to the	
	paragraph to miser the words material thra-range refinery intermediates".	
Shell	Discharger Liability: Paragraph 17: Because of the overbroad definition	The information available to the Regional Board indicates that the use of properties
9	of "Site" these statements cannot be supported throughout the Site. For	in the vicinity of the Site have been affected by the discharge, resulting in likely
	example, it has not been shown that the presence of waste "at the Site"	nuisance conditions. Among the reasons is that discharges of the waste to surface
	as a whole constitutes a "nuisance".	waters has resulted in odor complaints from Site neighbors.
Shell	Discharger Liability, Paragraph 18: It has not been found that SOPUS has	As described in CAO Finding Paragraph 6, the information available to the Regional
,	caused or permitted waste to be discharged or deposited as alleged in this Paragraph. No SOPUS nipeline release has been located to date. The	Board supports the conclusion that Shell Oil Products has operated pipelines in the vicinity of the discharges and that the discharges of waste contain constituents
	record of the Regional Board does not support that SOPUS owned and/or	transported by Shell in those pipelines.
•	operated pipelines in a manner that resulted in the discharges of waste	
	to the Dominguez Channel and in nearby groundwater.	
Shell	Discharger Liability; Paragraph 19: It has not been found, and the record	See Response to Shell Comment 7.
o	discharged or deposited as described in this paragraph.	

Responsiveness Summary – Draft Cleanup and Abatement Order R4-2012-0103

Author/ Comment No.	Comment	LARWQCB Response
Shell 9	Discharger Liability; Paragraph 21: Substantial evidence does not indicate SOPUS caused or permitted waste to be discharged into waters of the state, nor is SOPUS appropriately named as a responsible party for this CAO. SOPUS supports the Board in adding additional parties if they have liability for work under appropriate state law. SOPUS reserves its rights against responsible parties.	Comment noted. See Response to Shell Comment 7.
Shell 10	<u>Discharger Liability</u> ; <u>Paragraph 22</u> : SOPUS is not responsible for the discharge of waste that has caused, or threatens to cause, pollution and nuisance.	Comment noted. See Response to Shell Comment 7.
Shell 11	Required Actions; Paragraph 3: SOPUS requests the Board replace the words "stop the discharge" with "minimize the discharge."	Comment noted. The Regional Board is required to oversee sites consistent with State Water Resources Control Board Resolution 92-49, Policies and Procedures for Investigation and Cleanup and Abatement of Discharges Under Water Code Section 13304. Resolution 92-49 requires, among other things, that the cleanup be consistent with Resolution 68-16, Statement of Policy with Respect to Maintaining High Quality of Waters in California. Preventing degradation of water quality is the primary goal of Resolution 68-16. The CAO has been revised to require prevention of degradation of the surface water.
Shell 12	Required Actions, Paragraph 4: SOPUS requests that the Order Respondents be permitted to submit one or multiple Site Conceptual Models as reflects different potential source areas within the Site, hydrogeological and geological settings, and different involved pipeline owner/operator Respondents.	Separate Site Conceptual Models (SCM) for separate source areas would be permissible. However, Responsible Parties should collectively submit only a single SCM for each source area. The Regional Board is not seeking separate SCMs from each Responsible Party for the same or related source areas.

Responsiveness Summary – Draft Cleanup and Abatement Order R4-2012-0103

•		
Author/ Comment	Comment	LARWQCB Response
No.		
Shell	Required Actions, Paragraphs 4, 5 & 7: To be legally supportable and	See Response to Shell Comment No. 1. Specifically, note that "the scope of the CAO
13	achieve timely abatement of Dominguez Channel sheens, the Site	extends beyond simply abating the impacts to the Dominguez Channel, although the
	Conceptual Model and Delineation work should be focused on the	Regional Board considers the abatement of impacts to the Dominguez Channel to be
	suspected pipeline release sources that have impacted the Channel.	a priority."
	Accordingly, it is overbroad to require an SCM for "lateral and vertical	
	extent of each chemical of concern in groundwater" (4.a.iv); "Completely	Required Actions 1, 2, and 3 in the Dominguez Channel are intended to achieve
	delineate the extent of petroleum hydrocarbons and other constituents	timely abatement of the Dominguez Channel sheens, including requirements for work
	of concern in soil, soil vapor and groundwater," (5); delineation of "full	plans to (1) contain petroleum hydrocarbons and associated wastes discharging to
	lateral (including off-Site) delineation and vertical delineation of waste	the Dominguez channel, (2) remove and legally dispose of petroleum hydrocarbons
	constituents" (5.a.iii); or cleanup and abatement of "any remaining	and associated wastes within both channel sub-drain systems, and (3) provide an
	wastes in soil, soil vapor, and groundwater" (7). SOPUS suggests focusing	IRAP to stop the discharge of petroleum hydrocarbons and associated wastes to the
	these provisions by, e.g., inserting "As necessary to prevent future	surface waters of the Dominguez Channel.
	each paragraph. Additionally, Paragraph 5.a.iii should be revised as	The additional Required Actions are part of the Regional Board's expectation of full
	follows: "Delineation shall include full adequate lateral (including off Site)	assessment and remediation of the waste discharges which remain unassessed, but
	delineation and vertical delineation of waste constituents such that a	which may not be present only where Dominguez Channel waters are directly
	complete 3-dimensional SCM of potential waste discharges to the	impacted.
	Dominguez Channel at the Site can be generated."	
		The language for Paragraph 5.a.iii has been reworded to make the intent more clear.
		Note that due to a typographic error, this item is now Paragraph 5.a.ii in the final
	- 1	CAU.
Shell	Required Actions, Paragraph 7: SOPUS requests the Board insert the	Resolution 92-49 and California Water Code §13304 require cleanup to background
14	words "As necessary to prevent future petroleum discharges to the	levels, or if not feasible, to an alternative level. Therefore, cleanup simply to prevent
	Dominguez Channel, the responsible Dischargers (Responsible Parties)	additional surface water discharge will not be sufficient without a demonstration of
	shall" before "initiate a phased cleanup and abatement program" The	feasibility consistent with Resolution 92-49.
	Board only has legal authority to require cleanup and abatement from	
	persons liable for such work under the California Water Code. Once the	If more specific information about the source(s) of discharge becomes available, the
	source(s) of the discharge(s) are identified, the appropriate Responsible	Regional Board will consider altering the Responsible Parties in the CAO.
	Parties can be identified and should be responsible for implementing this	
	section of the Order.	
Shell	Required Actions, Paragraph 9 and Exhibit D: The attached time schedule	By issuing a single Order to multiple parties, it is the Regional Board's intent that all
15	is very accelerated. It may be achievable if the ordered Respondents use	Responsible Parties will coordinate their efforts and respond as a single coordinated
	a single managing entity such as RELLC to respond. If multiple companies	entity. The parties may choose to have one party conduct the work.
	respond separately, more time would be necessary for the companies to	
	coordinate separate work or to coordinate review and comment on plans	The time schedule has been revised.
•	and reports submitted by joint contractors; in particular additional time	
	would be needed tor a Master Work Plan (5a).	

Responsiveness Summary - Draft Cleanup and Abatement Order R4-2012-0103

Author/	Comment	LARWQCB Response
Comment No.		
Shell	Required Actions, Paragraph 11: Respondents can only provide access	Comment noted. The Regional Board expects that the responsible parties will notify
16	and consent to photograph, sample or monitor with respect to property	the Regional Board if there are difficulties with obtaining access.
	they own or control. SOPUS will provide the required access for its	
	properties and records and will endeavor to obtain access for the Board	
	from third parties from whom access is requested to implement the	
	Work; however, Respondents should not be subject to enforcement for	
	any denial of access by third parties.	
Shell	Required Actions, Paragraph 22: This CAO is directed to multiple	The words "by you" have been inserted. However, note the Regional Board's
17	Respondents Respondents should only be required to submit the	response to Shell Comment No. 15 indicating that it is our expectation that a single
	requested statement for their own submittals (and will only have the	coordinated effort will be performed.
	knowledge necessary to certify for their own plans and reports).	
	Accordingly, SOPUS requests the Board insert the words "by you" after	
	"submitted" in the first sentence of this paragraph.	
Shell	Exhibit B, Table: Basis for Naming Responsible Parties: Shell Oil Products	Comment noted.
18	US, line 17. SOPUS information indicates gasoline was the product type	
	for this line.	
Shell	Exhibit C, Map, General Area Around the Watson Center: SOPUS objects	Exhibit C has been removed.
19	to inclusion of this map, which appears to have been an exhibit in an	
	unrelated contested litigation, and has not been attested as to accuracy	
	or included in the administrative record in this matter.	
City of	The City of Carson adamantly supports the proposed Cleanup and	Comment noted.
Carson	Abatement Order No. R4-2012-0013 and is committed to facilitating a	
←	comprehensive assessment and remedy to the illicit discharges pursuant	
	to California Water Code sections 13267 and 13304.	-
CEMC	Footnote 1, Page 1: Chevron Environmental Management Company	The paragraph under Chevron Environmental Management Company within Item 6,
~	("CEMC") does not challenge the issuance of the Draft Order to it on	Activities and Chemical Usage has been revised to more accurately describe
	behalf of Unocal, however, as a point of clarification, the Draft Order	Chevron's relationship.
	erroneously identifies CEMC as a successor to Union Oil Company of	
	California. See Draft Order pp. 4-1. CEMC is an independent company	The Regional Board notes that CEMC is responding on behalf of Phillips 66 and,
	which manages certain historic liabilities, including the Unocal pipelines	presumably, Chevron Corporation.
	In Issue. CEMIC responds on benail of Phillips be at Phillips request.	

Responsiveness Summary – Draft Cleanup and Abatement Order R4-2012-0103

Author/	Comment	LARWQCB Response
Comment No.		
CEMC	Page 2: CEMC understands that actions taken by RELLC (which CEMC	The RELLC actions and actions taken before them by the Los Angeles County
2	participated in funding) have largely eradicated the sheen on the	Department of Public Works have largely eradicated the surface discharges through
	Channel.	ongoing product recovery in the channel levees. If these actions were to cease, the
-		sneen would likely return.
		Sheen appearing through the bottom of the channel has ceased for unconfirmed
		reasons, but are believed to be due to reduced head pressure in the B-zone confined
•		(or semi-confined) aquifer present below the bottom of the Dominguez Channel.
		heteron of the Domington Changi may also notice to increase and the
		bottorn of the Dominguez Channel may also return due to increased groundwater recharge creating increased head pressure in the B-zone. Note that heavy rains
CEMC	Page 2: Unocal owned two pipelines running north-south along Perry	Comment noted. However, one of the wastes identified in the CAO is crude oil.
က	Street from the Dominguez well-field, and then northeasterly along the	
	access road adjacent to the Dominguez Channel. Pipeline 01 may have	
	carried crude oil. Pipeline 02 was a wastewater line. These pipelines did	
	not carry refined product, nor would they have carried refined product	
	because they ran from the well-field, rather than from a refinery.	
CEMC	Page 2: Pipeline 01 was sold to Tosco in 1997 and CEMC believes it was	Comment noted.
4	thereafter sold to Crimson California Pipeline in 2008.	
CEMC	Footnote 2, Page 2: The Regional Board has inexplicably failed to name	Crimson Pipeline, L.P. was intentionally not named in the Draft Order because its
2	Crimson in the Draft Order or to acknowledge that this line is not	pipelines near the Dominguez Channel Site were never operated by them. Instead,
	presently owned by any of the Chevron entities.	the prior owners, who did operate the lines, and/or the successors of the prior
		owners are named.
CEMC	Pipelines 01 and 03 (using the URS numbering scheme) are the same	See Response to Shell Comment No. 4.
9	pipeline. Therefore, CEMC refers only to Pipeline 01.	
CEMC	Page 3: The hydrocarbon in the Channel and in monitoring wells nearby	These lines carried crude oil, which has also been detected at the Dominguez
. 2	a-range	Channel.
	with smaller fractions of crude oil (less than 5%)." The evidence	
	demonstrates Pipelines 01 and 02 are not a source of the naptha	
	סטאבו עבת ווו נווב סטוווווווווווווווווווווווווווווווווו	
CEMC 8	<u>Page 3:</u> In spring of 2011, potholing activities were performed at the Active RV property to daylight Pipelines 01 and 02. There was no	The potholing was performed by USEPA to investigate whether LNAPL was traveling south along the pipeline corridor via abandoned pipelines or the pipeline trench
	٠,	backfill. The excavation provided a view of impacts at a single location. It did not
	daylighted lines.	investigate impacts below the pipelines nor at other locations along the pipeline run.

Responsiveness Summary - Draft Cleanup and Abatement Order R4-2012-0103

Author/ Comment No.	Comment	LARWQCB Response
CEMC	Page 3: Data collected by URS at varying depth and locations in soil and groundwater in and around the Dominguez Channel demonstrate a	The Regional Board suspects there are multiple releases due to (1) the presence of LNAPL along the western levee of the Dominguez Channel at a very shallow depth. (2)
		the presence of sheen along the eastern side of the Dominguez Channel (including Dorry, Stroot north of Carons, Stroot), and (2) the presence of different materials.
	concentration ratio from samples collected over a large area indicates a	naptha-range hydrocarbons, crude oil, and refined products.
	single naptna-range nydrocarbon source, suggesting a single pipeline source.	
CEMC 10	<u>Page 3</u> : Since Pipelines 01 and 03 did not carry refined product, they cannot be the single source of naptha-range hydrocarbons observed in	Naptha-range hydrocarbons are not the only discharged substance at the Dominguez Channel. Pipeline URS No. 01 (aka URS No. 03) carried crude oil, which has also been
	the subsurface.	detected at the Dominguez Channel.
		It isn't clear to the Regional Board that there is just one release point for the waste
CEMC	Page 3: Basing a CAO on ownership or operation of a pipeline without	The State Water Resources Control Board has issued several Orders interpreting the
11	some evidence of a discharge from that line during the period of the	application of Water Code section 13304 to owners and has made it clear that the
	responsible party's ownership or operation is not envisioned by Water	Regional Boards should be naming persons who own the facilities responsible for the
	a)	discharges of waste. See, e.g., State Water Board Orders WQ 89-13 (In the Matter of
		the BOC Group, Inc.). Chevron or its predecessor pipelines carried crude oil which has
	"substantial evidence" that the named party has <u>caused or permitted</u> waste to be discharged into the waters of the State.	been found at the Site.
CEMC	Page 4: The Draft Order expressly admits that the Regional Board lacks	While the quoted paragraph states the Regional Board's rationale for suspecting all
12	sufficient evidence of a discharge from these pipelines:	pipelines of being discharge points, this suspicion is not the basis for the Regional
		Board naming Responsible Parties and Dischargers. Item 11 in the CAO, Rationale for
	[P]ipeline operations at the Site date back at least 100 years, to 1912.	Naming Responsible Parties, presents the Regional Board's basis for naming
	Given the century-long pipeline activities at the Site, it is likely that materials transported through the pipelines at and near the Site may	Kesponsible Parties.
	have changed over time and that records of such changes and the	However, note that the Regional Board still maintains a perspective that due to a lack
	use of certain products may not exist. Therefore, the Regional Board	0
	considers all liquid petroleum pipelines at and near the Site, even	suspected discharge points. If credible evidence appears that indicates that
	those without documented products compatible with the naptha-	additional Responsible Parties and Dischargers should be named, the Regional Board
	ומווצב מווח כו חתב חון ווומרבו ומוא ירט מב אתאברובת חוארוומו צב אחווונא.	Will consider revising the CAO.

Responsiveness Summary – Draft Cleanup and Abatement Order R4-2012-0103

Author/ Comment No.	Comment	LARWQCB Response
CEMC 13	<u>Page 4</u> : The Board's issuance of the Draft Order based on a mere suspicion of discharge falls woefully short of the Water Code § 13304 requirement that there be "sufficient evidence" of discharge to order a	The Regional Board disagrees with the comment. In this case, the Regional Board has evidence that Chevron or its predecessor owned and operated pipelines in the vicinity of the discharges of waste to the Dominquez Channel, that crude oil has been
	cleanup:	discharged at the Site, and that the pipelines owned by Chevron or its predecessor were used to transport crude oil. In the matter of Exxon Company, et. al., WQ 85-7,
	Generally speaking it is approporiate and responsible for a Regional Board to name all parties for which there is reasonable evidence of	the State Board disagreed with the Regional Board's conclusion that Exxon actually owned the underground tanks that were the source of the discharge. In this case,
	esponsibility. Howev h to name each par	Chevron or its predecessor owned the pipelines.
	There must be substantial evidence to support a finding of responsibility for each party named. This means credible and	
	reasonable evidence which indicates the named party has responsibility.	
	In so Evicon Community of all MO 05 7 1005 WI 20026	
	re Exitori Corribatily, et al., wc. 63-7, 1563 al.St.Wat.Res.Bd.) at *6 (emphasis added). In rejecting a	
	board's attempt to issue a CAO under Water Code § 13304 because there	
	was insufficient evidence of ownership of the leaking tanks which caused the discharge the State Roard in Exxon expressly recognized that the	
	regional board was placed in a tough predicament when trying to	- ·
	effectuate cleanups. But it nevertheless held the regional board to the	
	standard imposed by Water Code § 13304 – there must be substantial evidence that the named party has caused or permitted a discharge.	
CEMC	Page 5: The State Board has been consistent in upholding cleanup orders	The Regional Board disagrees with the application of the cited order to this matter.
14	only where this is "substantial evidence" that the named party met	Chevron- or its predecessor-owned pipelines were used to transport crude oil, which
	discharge. For example, it reasoned that if a party did not use or store	ביני בינינינים מי כור כורה.
	contaminants in issue, it "obviously" could not have caused or permitted	
	a discharge. In re Sanmina Corporation, WQ 93-14, 1993 WL 456494 (Cal.	
	St. Wat. Res. Dat., 1999) (Illuming that Obviously II, as Samining claims, Sanmina did not use or store the VOCs, Sanmina could not have caused	
	or permitted their discharge, and therefore, would not be responsible for their cleanup.")	

Author/ Comment	Comment	LARWQCB Response
No.		
CEMC	Page 5: In contrast, the State Board has upheld cleanup orders based on	The Regional Board agrees that circumstantial evidence may be used to support a
15	circumstantial evidence of discharge only when based on far more	determination to name responsible parties. In this matter, the Regional Board has
	evidence than is present here. For example, a cleanup order was upheld	found that Chevron or its predecessor owned and operated pipelines transporting
	where there was soil contamination of chemicals known to be stored at	crude oil, which has been found at the Site.
	the site, the discharger was actively engaged in processes at the site,	
	historic practices of waste handling supported the conclusion of a	
-	discharge, and there was testimony that spills occurred on the site. See	
	In re Stinnes-Western Chemical Corporation, WQ 86-16, 1986 WL 25523	
,	(Cal. St. Wat. Res. Bd.). Here, there is no direct evidence of release, and	
	the circumstantial evidence does not point to a reasonable conclusion	
	that any of the 26 pipelines identified by the Draft Order is a source.	
CEMC	Page 5, Footnote 4: The Draft Order identified 27 pipelines, but as stated	See Response to Shell Comment No. 4.
16	in note 2, URS has concluded that Pipeline 01 and 02 are the same.	
CEMC	Page 5: The Regional Board named CEMC (on behalf of Unocal) and	The Regional Board agrees that there are multiple potential sources. As noted in
17	Phillips in the Draft Order based on the ownership of inactive pipelines	Regional Board response to CEMC Comment No. 3, the Unocal line(s) carried crude
	that formerly carried crude oil despite the facts that (1) there are	oil, which is a Site contaminant. The Regional Board has not ruled out URS Nos. 01
	numerous other potential sources, (2) Pipeline 01 and 02 did not carry	and 02 as sources.
	naptha-range hydrocarbons, and (3) the evidence points to the	
	conclusion that there has not been a release from Pipelines 01 and 02, let	
	alone during Unocal's or Phillips' ownership.	
CEMC	Page 6: The Draft Order is directed at remediating petroleum	See Response to Shell Comment No. 1.
18	contamination in the Dominguez Channel. It defines the remedial area as	
	the "Site", but uses differing vague definitions for the term which are not	
	appropriately tailored to the contamination which the Order is directed.	
CEMC	Page 6: The scope of the cleanup directed in the Draft Order is not	See Response to Shell Comment No. 1 and Shell Comment No. 13.
19	sufficiently tailored to the discharge in the Dominguez Channel; it	
	overreaches by including the remediation over a geographic scope that is	
·	undefined and overly broad given the failure to identify a source of the	
	release.	

Author/ Comment No.	Comment	LARWQCB Response
CEMC 20	<u>Page 6:</u> The Draft Order requires the named parties to cleanup properties which they do not own, and to which they do not have access, in an undefined radius from the actual release, which may be impacted by other unrelated historical releases. It is inappropriate to order a regional cleanup for a localized problem, especially when the source has not been identified.	State Water Board Resolution 92-49 is the applicable policy the Regional Board implements to oversee investigation and cleanup of sites. Consistent with Resolution 92-49, the Regional Board requires in the CAO that it is appropriate to order the full assessment and remediation of waste constituents in the subsurface resulting in surface water discharge and public nuisance. The Regional Board routinely assists in obtaining property access requests for offsite assessment and remediation and can order a third-party property owner to perform these tasks if they deny access to you. The Regional Board expects the parties to inform the Regional Board in the case of issues regarding access. If additional, unrelated, historical (or current) discharges are identified, the Regional Board will consider revising the CAO or issuing a new order to address the additional discharges.
CEMC 21	<u>Page 6</u> : The Draft Order likewise overreaches by including groundwater within its scope. The Draft Order was issued to address contamination from releases in the Dominguez Channel. That is what has been investigated and is what is properly to be addressed by the Draft Order.	The scope of the CAO intentionally includes remediation of wastes in groundwater because the groundwater assessment performed so far has indicated that groundwater is impacted. See Response to Shell Comment No. 13.
CEMC 22	Page 7: The Draft Order includes evidence of di-isopropyl ether (DIPE) detections in groundwater up to 1,400 ug/L as justification for requiring groundwater remediation. Because no evidence exists that refined product that may have contained DIPE was transported through Pipelines 01 and 02, there is no justification for including groundwater cleanup within the scope of any order directed at CEMC (on behalf of Unocal) or Phillips.	Pipeline URS No. 01 (aka URS No. 03) carried crude oil, which has also been detected at the Dominguez Channel. Note that it is not our working model that all of the substances at the Site resulted from a single discharge.
EMPCo 1	Page 1: The name used in the Draft CAO — "ExxonMobil Corporation" is not the correct name of the corporation, nor the proper name of the ExxonMobil entity for this matter. Rather, the ExxonMobil entity for purposes of this matter is ExxonMobil Pipeline Company (EMPCo).	Comment noted. The CAO has been revised to address the comment.
EMPCo 2	Page 3 (Item A): LARWQCB named EMPCo as a Responsible Party based on Mobil/General Petroleum's former ownership of the pipelines that carried only amine, not evidence of any release of naptha range hydrocarbons or crude oil.	Comment noted.
EMPCo 3 EMPCo 4	Page 3 (Item B): A Regional Board order requires "Substantial Evidence" as to each named discharger. Page 3 (Item C): The evidence demonstrates that ExxonMobil entities owned only two, not four, of the pipelines identified in the Draft CAO.	ExxonMobil Corporation has been removed from the CAO since evidence indicates the ExxonMobil pipelines did not transport crude oil or naptha-range petroleum. Comment noted.

Author	Commons	I ABMING B Decages
Comment		
EMPCo	Page 6: It is apparent that Shell Oil Company bought two amine pipelines	Comment noted.
'n		
	Owner ID "#22 Line" and the other as Owner ID "#21 Line", cut the	
	Owner ID "#21 Line" into two segments (which it designated Owner ID	
	"#21 Line" and Owner ID "#29 Line", and sold the Owner ID "#21 Line" to	
	Tesoro.	
EMPCo	Page 7: The Draft CAO and its Exhibit B incorrectly identify EMPCo as	Comment noted.
Ų	having historical ownership of 4 pipelines (URS #18 {two lines}, URS #19,	
	and URS #20). However, Mobil only owned two 8-inch pipelines in the	
	vicinity of the Site (URS #18), and it quitclaimed them to Shell Oil	
	Company in 1975. The lines were proprietary and carried amine – which	
	is not a liquid petroleum product – in a loop between Mobil's Torrance	
	refinery and Stauffer/Hancock Chemical, a regeneration facility.	
EMPCo	Page 7 (Item D): No credible and reasonable evidence supports the	The Regional Board has opted to omit ExxonMobil Corporation/ExxonMobil Pipeline
9	speculation in the Draft CAO that Mobil's former amine lines could	Company from the CAO.
	possibly have transported and leaked naptha-range hydrocarbons or	
	crude oil.	
ВР	Pages 3 and 4 (Items 1 through 7): BP pipelines in Recreation Road do	The lines within Recreation Road have been removed as a basis for naming BP entities
Т	not appear to be the source of LNAPL in the Dominguez Channel.	in the CAO.
	Contaminants within Recreation Road are predominantly diesel fuel no. 2	
	with some kerosene and gasoline product, without oil-range organics	
	(ORO). These products are inconsistent with current and historical BP	
	pipeline usage (of crude oil). These products are also inconsistent with	
	the naptha-range and crude oil hydrocarbons detected in the Dominguez	
	nel.	
В		The Regional Board concurs.
. 2	groundwater samples in the vicinity of the release area indicates that	
	DIPE presence in BP monitoring well samples is likely due to an area-wide	
	plume and is not a localized release.	
ВР	Page 5: "AECOM [on behalf of BP] concluded that a minimum of three	None of the ARC soil samples referenced were collected within the Dominguez
ന	guez Channel release	Channel. Sampling performed near Pipeline 93D (IRS ID #15), which underlies the
	.) 'Crude Oil A', and (3)	Dominguez Channel and was previously owned and operated by ARCO (a BP entity),
-		did indicate the presence of crude oil.
	soil samples collected adjacent to the br-owned pipelines in the hear. I vicinity of the release area contained no forensic evidence of crude oil."	

Author/ Comment No.	Comment	LARWQCB Response
ВР 4	Page 6, first bullet: BP owned Line 93D from 1957 to 1999 and sold it to Plains in 1999. There are indicators that the line passed hydrotests in 1982 and 1993. The LARWQCB confirmed in an April 4, 2012, e-mail that Line 93D has no integrity test failures, based upon a Plains pipeline summary provided to BP by the LARWQCB.	There are no integrity test results submitted to the Regional Board for the 25-year period of ARCO's operation of Line 93D prior to 1982. There are no reports of integrity tests in the 11 years from 1982 to 1993. It is unclear what the status of the pipeline integrity was during these 36 years of Line 93D's operation by ARCO without reported integrity test results.
		The Regional Board did not confirm in April 4, 2012, correspondence to BP that there have been no integrity test failures on Line 93D. Instead, the Regional Board forwarded a pipeline information table to BP with questions about BP's omission of their ownership of Line 93D in prior pipeline information submittals to the Regional Board. The forwarded table, prepared by Plains, stated that there had not been an integrity test failure on Line 93D (presumably since they took ownership in 1999); however, the Regional Board never confirmed its accuracy.
BP 5	Page 6, first bullet: BP disagrees that the transport of crude oil in Line 93D is sufficient evidence for the Regional Board to name BP as a Discharger.	The Regional Board believes that ARCO's transport of crude oil in a pipeline for 42 years directly below where crude oil has been detected in the subsurface is a reasonable basis for naming BP (ARCO's successor company) as a Discharger.
8P 6	Page 6, second bullet: BP requests that LARWQCB clarify which of BP's lines is intended to be included as URS #21. The URS tables and map should be updated to accurately indicate that the line is abandoned.	The "Pipeline Status" column in URS Tables 1 and 2 both clearly identify the status of the pipeline as being abandoned. The "Notes" column of Table 1 clarifies which pipeline is referenced.
8P 7	Page 6, third bullet: URS Table 1 incorrectly lists BP Line 6 (a.k.a. Line R266-6; URS ID #22) as containing "drained/water". BP records indicate that the line was a crude oil line that was abandoned in 1963.	The Regional Board did not rely upon the report of "drained/water" in naming BP as a discharger. We note BP's transport of crude oil in the line, which is one of the wastes identified in the CAO as a basis for naming BP.
88 8	Pages 6 and 7: BP records identify Line 211 (URS ID #23) as a 12-inch diameter natural gas line that was formerly used for crude oil transport until 1994. The line was idle from 1994 to 1999 and placed in service for natural gas transport in 1999.	The line began operation in 1960. The Regional Board has no records of integrity tests being performed between 1960 and 1983. It is not clear from BP's submittal that Line 211 passed the hydrotests "performed from 1983 through 1999".
	Hydrotests were conducted from 1983 through 1999 with a passed internal line inspection in 2007.	We note that Hydrotests and other integrity tests represent the pipeline condition on the date and specific time when the test was being performed and not at any other time.
BP 9	Page 7, first bullet: URS Line ID #24 may be a 10-inch line formerly used for the transport of crude oil, identified in BP records as Line 1 (a.k.a. Line 266-1). BP requests that LARWQCB clarify which of BP's lines is intended to be included as URS #24.	The "Pipeline ID Used in Reference Materials" column in URS Table 1 identifies the referenced pipelines.
BP 10	Page 7, second bullet: BP requests clarification from the LARWQCB, as URS ID #25 (BP Line 6) appears to duplicate URS ID #22.	URS Table 1 identifies ID #25 as representing a segment of Line 6 that was abandoned below the Dominguez Channel. See the "Pipeline Status" column of Table 1 for both ID #22 and ID #25.

Author/ Comment No.	Comment	LARWQCB Response
BP 11	Page 7, Item 2: Chromatogram patterns of the gasoline-range hydrocarbons in RELLC samples vary, but they appear to be [the] same or	This is consistent with other interpretations presented to the Regional Board.
	similar type of product with dissimilarities likely the result of different degrees of alteration. Also noted is an absence of lead. Of the refined product in the channel, the predominant hydrocarbons are likely an	Also noteworthy is the presence of crude oil in many samples, which BP transported.
	intermediate product stream, such as naptha.	
BP 12	Pages 7 to 8, Item 2: The presense of DIPE and iso-octane in some of the samples (MW-9C-23, in particular) suggests that finished oxygenated	Regional Board staff reviewed data associated with nearby UST locations (specifically the former Texaco at 1209 E. Carson Street, Unocal at 1025 E. Carson Street, and
	gasoline is a minor hydrocarbon component of the refined product in the channel. Therefore, the gasoline-range hydrocarbons are likely a mixture of prodominantly anothing range refined.	former Humble Oil at 1216 E. Carson Street, all in Carson, California). No track to an A-Zone shallow source was identified. However, the Regional Board will consider
	and minor finished oxygenated gasoline. Releases from former	adding additional responsible raties in convincing data effectes that identifies them as a source of the oxygenated gasoline.
	underground storage tanks of other non-pipeline sources, in addition to pipeline releases, could represent a contribution to the release.	
BP 13	lã –	Comment noted regarding the potential timing of a release. Note that, particularly if
Ç	stream product chromatograms of several samples, potentially indicating	making an interpretation of the release age based upon this data would be
	a relatively recent release.	inconclusive. Also note that it is possible that multiple discharges occurred at
		Gillerent times. It is the neglorial board's working model that the discussiges to the Site are historic, on the order of decades old, rather than "relatively" recent.
		See Plains Comment No. 12.
BP 14	Page 8, Item 4: BP questions the finding in Page 8, Item 19 of the draft CAO with regard to deposited wastes probably posing a potential human	The Regional Board notes that the extent of the plume is undefined and, therefore, the potential human health threat has not vet been determined. Relying upon
	health threat. BP cites a June 26, 2012, RELLC/URS report on subslab sampling performed at the Active RV site that had evaluated these risks.	_
-	BP requests detailed information from the LAKWQLB to support the position that hydrocarbons <u>are</u> posing a potential human health threat to building occupants.	Ine cited KELLC/UKS report did not conclude that cancer health risks under a <u>residential</u> scenario are acceptable.
		The statement that BP objected to actually reads " are or probably will pose a
		<u>porential</u> numan health threat to occupants" (emphasis added). One of the tasks of the CAO is to further evaluate whether the threat is actual.
ВР	Page 8, Item 5: The draft CAO states "that LNAPL was observed in a	There are many wells installed adjacent to the Dominguez Channel. Some of them
15	Imited number of wells adjacent to the Dominguez Channel and that	contained LNAPL. Some of them did not contain LNAPL.
	several wells adjacent to the channel contained no LNAPL. By requests that the LARWQCB clarify this sentence.	

Author/ Comment No.	Comment	LARWQCB Response
BP 16	Page 8, Item 6: BP requests that the LARWQCB clarify the following sentence within Item 9C on page 5 of the draft CAO to clearly indicate whether the reported crude oil portion of the "LNAPL observed is an intermediate blending stock used in the refining process".	it is the Regional Board's position that the crude oil portion of hydrocarbons detected in the Dominguez Channel likely originated from a different source than the naptharange intermediate blending stock. With revisions made to the final CAO, BP is named solely on the basis of its former operation of a crude oil pipeline located beneath the Dominguez Channel
ВР 17	Page 9, Item 7: We urge the Regional Board to remove BP from the Order altogether. Alternatively, we urge the board to delay issuance of the order until the State Board issues a decision on pending petitions to prior Regional Board orders.	The Regional Board has no control over when the State Water Board will act on pending petitions and does not think it is appropriate to wait while the discharges of petroleum hydrocarbons continue. The Regional Board intends to keep BP in the final Order, but has revised the basis for doing so. See Response to BP Comment No. 1, 18, and 19.
18 a	Page 9, Item 7, Bullet 1: The draft CAO repeats evidentiary and legal flaws associated with the first three orders. There was and continues to be a lack of evidence that a BP line discharged products in the vicinity of the Site and there is strong evidence to the contrary.	The Regional Board disagrees with the comment. The evidence in the record indicates that ARCO, BP's predecessor, owned and operated pipelines in the vicinity of the discharges of waste to the Dominquez Channel, that those pipelines were used to transport petroleum hydrocarbons, and that the type of petroleum hydrocarbons transported in those pipelines has been found at the Site. Naming BP is consistent
· :		with State Water Board orders interpreting Water Code section 13304, including State Water Board Order WQ 89-13 (In the Matter of the BOC Group, Inc.), which found a former owner and operator of a site that contained an underground storage tank because the tank contained volatile organic chemicals of the type found at the site and that the existence of the tank caused or threatened to cause pollution or nuisance. In this case, the existence of the pipeline (URS ID 15) in the vicinity of the
		discharge and the nature of the discharge supports the conclusion that the pipeline is either the cause of the discharge or threatened to cause the discharge resulting in pollution or nuisance.
19	Page 9, Item 7, Bullet 2: Section 13304 liability attaches only where a party "took affirmative steps directed toward the improper discharge" of was or has either directly spilled or released the contaminants into the environment or affirmatively and knowingly caused or permitted the contamination to migrate. Redevelopment Agency of the City of Stockton v. BNSF Railway Co., 643 F.3d 668, 674-674, 678 (9 th Cir. 2011) (applying the law of nuisance to Water Code 13304). Here there is no evidence that a BP line in the vicinity of the Site "caused or permitted, causes or permits, or threatens to cause or permit any waste to be discharged or denosited"	The Regional Board disagrees that the cited case controls the situation in this matter. The evidence in the Regional Board's record is that ARCO, BP's predecessor, owned and operated the pipelines that are in the vicinity of the discharges and that those pipelines were used to transport waste of the type found at the site. In the case cited, the railroad was found not to be a source of the waste, but rather redirected it and, therefore, was not the cause of the nuisance. In addition, that case addressed nuisance, but not whether an owner/operator of a facility has caused or permitted a discharge of waste that threatens to cause pollution or nuisance under Water Code section 13304. Pursuant to State Water Board Resolution 92-49, the Regional Board considers all evidence in determining whether to require actions under Water Code
		section 13304, including circumstantial evidence, to establish the sources of discharges of waste.

Author/ Comment No.	Comment	LARWQCB Response
BP 20	Page 9, Item 7, Bullet 3: Based on the foregoing, neither BP nor ARCO can be named in a cleanup and abatement order.	See Response to BP Comment Nos. 1 and 17. BP is named in the cleanup and abatement order.
8P 21	Page 9, Item 7, Bullet 3: The draft CAO names BP p.l.c., which is also incorrect.	Comment noted. The Regional Board has requested clarification from BP as to the ownership of pipelines it acquired from ARCO, but has used the available information in determining what BP entity to name in the CAO. The CAO has been revised to name "BP p.I.c., BP Pipelines (North America) Inc., and/or other BP entity".
8P 22	Page 9, Item 7, Bullet 4: We disagree with page 5 of the draft CAO, which states "The Regional Board considers all liquid petroleum pipelines at and near the Site, even those without documented products compatible with the naptha-range and crude oil materials detected, to be suspected discharge points." This finding is contrary to Water Code 13304 and technical data.	See Response to CEMC Comment 12.
BP 23	Page 9, Item 7, Bullet 5: Resolution 92-49 requires that the LARWQCB use the most cost-effective methods for detecting contamination or pollution and ensuring cleanup. The draft CAO is not a cost-effective means for many of the same reasons described in our petition. It imposes unreasonable costs on BP where the evidence supports that parties other than BP should bear those costs.	State Water Resources Control Board Resolution 92-49 sets forth policy and procedures that the Regional Board implements in overseeing sites. Pursuant to the Policy, the Regional Board requires dischargers to investigate sites in a phased manner, to develop work plans, and to propose cleanup actions. The dischargers have the flexibility to conduct these actions in the most cost-effective way so long as the efforts are adequate and have a likelihood of achieving compliance within a reasonable time period. The CAO is a legal document used to compel responsible parties to conduct investigations, submit work plans, and propose and implement cleanup actions. The Regional Board will review and concur with those actions that are adequate and have a reasonable likelihood of achieving compliance.
		The Regional Board will not address what share of the costs associated with complying with the CAO should be borne by BP versus the other Responsible Parties. This is a matter for the Responsible Parties to settle among themselves.
BP 24	Page 10: We urge the Regional Board to omit BP from the draft CAO. We also urge the Regional Board to delay issuance of the order until the State Board issues a decision on the pending petition.	See Response to BP Comment Nos. 1, 17, and 20. The issuance of the CAO is not being delayed until the State Board issues a decision on pending petitions.
Plains 1	Page 2, Item A: The release was discovered in January 2011 and response actions and investigations have taken place. Plains conducted several pressure tests, a nitrogen test, a dye-test, and a hydrostatic test of the pipeline (Plains Line 93), which all demonstrated that the pipeline was holding pressure and had not been compromised.	The Regional Board appreciates the prompt response by Plains to perform these tests when notified of the presence of the sheen near Plains Line 93. We note that the results of these tests are indicative of the condition of Line 93 on the dates they were performed and are not indicative of Line 93's state at any other
		time.

Author/ Comment No.	Comment	LARWQCB Response
Plains 2	Page 2 to 3, Item A: DPW took over operations of containment in the channel after Plains conducted pipeline tests and was released by USEPA	Note that information learned as a result of these investigative orders have identified primarily naptha-range hydocarbons with some crude oil and refined product.
	from responsibility for any active release or further response actions.	
	The Regional Board Issued investigative orders to non-Plains parties stating that petroleum containing primarily gasoline-range hydrocarbons	
	entered the channel through sediments in the channel bottom.	
Plains	Pages 3 to 4, Item B: With reference to In the Matter of the Petition of	The Regional Board has opted to omit Plains from the CAO.
n	Exxon Company, USA et al., WQO NO. 85-7 at LL-L2 and In the Matter of the Petition of Stinnes-Mestern Chemical Cornoration WOO No. 86-16 at	
-	11-12, the Regional Board's decision to designate Plains as a responsible	
	party under the CAO must be based upon substantial, reasonable, and	
	credible evidence.	
Plains	Page 4, Item C: The evidence points to a release from an idle pipeline in	The Regional Board concurs that a discharge likely occurred near R-MW-6 (which is
4	the immediate vicinity of monitoring well R-MW-6. The consistent	near HA-2). However, it is our position that additional source areas exist and that the
	combination of refinery intermediate and crude oil suggests that a single	discharges are not necessarily only from an individual pipeline. Reference the
	pipeline that transported refinery intermediate, crude oil, and refined	Regional Board response to Plains Comment No. 11.
	product is the source of the contamination.	
Plains	Page 4, Item C: The one known source that has been identified is located	See Response to Plains Comment Nos. 4 and 11.
n	In the immediate vicinity of monitoring well K-Mw-5 fied the western laws with from product observed in the cuberdon near D MW 6 at the	
	tevee, with thee product observed in the subsurface field in-things of up	
-	for other tillers. The amount of petroleum containmation decreases away from R-MW-6.	
·Plains	Page 5, Item C: Of the 27 pipelines in the general vicinity of the Site, six	The suggestion that six pipelines were required to result in the combination of
9	reportedly transported some combination of refinery intermediate, crude	materials present at the Site appears to counter the claim in Plains Comment No. 4
	oil, and refined product (URS Nos. 4, 5, 6, 8, 11, and 14). This	that suggests a single pipeline source.
	combination of transported materials corresponds to the contaminants	
	tound in the subsurface at the site.	The Regional Board recognizes that the referenced combination of pipelines could be responsible for the Bomingley Channel impacts, but these are not the only
	Other pipelines may have also carried this combination or a similar	
	combination of products. This hypothesis could apply to pipelines in the	
	area of R-MW-6 (URS Nos. 18, 19, 20, and 27); however, this is unclear because the history of these pipelines could not be fully determined.	The Regional Board accepts that the history of many of the pipelines, including URS Nos. 18. 19. 20. and 27. is unclear.

/ workers A		
Comment No.		Parvices response
Plains		The SSA report suggested that the LNAPL at the Dominguez Channel likely resulted
7		from one or more historic discharges from one or more inactive/idle or abandoned
	released petroleum beneath the Dominguez Channel is a historical	pipelines. This interpretation referred to the naptha-range hydrocarbons, and not
	release from an inactive, idle, or abandoned pipeline.	the crude oil, since documentation of a pipeline transporting naptha-range
-	The pipelines that reportedly transported a combination of refinery	inyulocal bolis was fior idelitified by Oros.
		URS Nos. 19 and 20 are included in the CAO. See Response to Plains Comment Nos. 4
	14) are all inactive, idle, or abandoned. Furthermore, two pipelines	and 11 stating that the Regional Board does not consider the immediate vicinity near
	operated in the immediate vicinity of R-MW-6 (URS Nos. 19 and 20) are	R-MW-6 to be the only source area.
Plains	Page 5, Item D: There is no evidence that a Plains pipeline contributed to	The crude oil impact is not isolated to just R-MW-6, but is present beneath the
∞	the release. The two Plains lines (Line 6 [an inactive crude oil line] and	Dominguez Channel where Plains (formerly ARCO) Line 93 is present.
	Line 93 [an active crude oil line]) are both at least 100 feet away from R-	
	MW-6.	In addition to free product (LNAPL) present near R-MW-6, sheen has been detected
	•	below the Dominguez Channel and to the east of the Dominguez Channel, along the
	Sample results show free product only in the vicinity of R-MW-6.	pipeline corridor through the former Active RV property and north of there in Carson
		Street and Perry Street.
	Petroleum concentrations decrease from R-MW-6 toward Plains Line 93.	
Plains	Page 6, Item D: Line 93 has carried crude oil continuously since Plains	The Regional Board notes that both Line 6 and Line 93 carried crude oil, which is a
6	acquired it in 1999. Line 6 has been inactive for over 8 years and was	minor component of the waste present at the Dominguez Channel site.
	exclusively in crude oil service since Plains acquired it. Neither Line 93	
	nor Line 6 have transported refinery intermediate, which is the principal	
	component of the petroleum contaminant beneath the Dominguez	
	+	
Plains		See Response to CEMC Comment No. 9.
OT	crude oil, the amount of which varies as a function of weathering,	
	Indicates a single source of contamination. This points to a single	
	pipeline source that transported refinery intermediate, crude oil, and	
	refined product; it does not support separate pipeline sources for the	
	crude oil portion, the refinery intermediate portion, and the refined	
	product portion of the contamination.	
	Since the Plains pipelines carried only crude oil, they cannot be the	
	source of the containing atom.	

Author/ Comment No.	Author/ Comment Comment No.	LARWQCB Response
Plains 11	Page 7, Item D: The SSA Report concluded that petroleum contamination may be associated with historical releases from pipelines extending along	The Regional Board agrees that the lines in the western levee, near HA-2, likely are a source. However, we don't consider this area to be the only source area.
-	the western levee, but are not from pipelines crossing the Channel near	
	near HA-2. This conclusion rules out Line 93 as a potential source of the contamination.	
Plains	Page 7, Item D: The time period of the release is not specified in the SSA	See Response to BP Comment No. 13. Based upon the model that the discharges at
12	Report; however, it is implied to be decades old. The weathered nature	the Site are historic, on the order of decades old, rather than "relatively" recent in
	of the petroleum contamination also indicates that the release is not of	the context of Plains ownership and operation of their pipelines in the Site vicinity
	recent origin. It is important to remember in this context that Plains	beginning in 1999 (12 years prior to the surface discharge observed in 2011), the
	began operations in the area in 1999. This chronology further supports	Regional Board concurs that Plains All American Pipelines, L.P. likely did not
	that Plains did not contribute to the petroleum contamination.	contribute to the petroleum discharges at the Site.
Plains	Page 8, Item E: The only evidence cited in the Draft CAO with respect to	Based on the information included in the Regional Board's record, the Regional Board
13	Plains is that Plains has operated crude oil pipelines in the general vicinity	has opted to omit Plains All American Pipelines, L.P. from the CAO.
	of the contamination. This circumstantial evidence does not constitute	
	substantial evidence that Plains is responsible for the contamination or a	
	portion of it. When the mere proximity of the Plains pipelines is weighed	
	against the totality of the other Plains comments, the substantial weight	
	of evidence demonstrates that Plains is not a responsible party.	
Plains	Pages 8 to 9: If substantial, reasonable, and credible evidence that Plains	Comment noted.
14	is a responsible party were to come to light, the Regional Board could	
	add Plains to the Order at that time.	

STATE OF CALIFORNIA REGIONAL WATER QUALITY CONTROL BOARD LOS ANGELES REGION

CLEANUP AND ABATEMENT ORDER NO. <u>R4-2013-0007</u> REQUIRING

BP; CHEVRON CORPORATION; PHILLIPS 66; AND SHELL OIL PRODUCTS US

TO ASSESS, CLEANUP, AND ABATE
WASTE DISCHARGED TO WATERS OF THE STATE
PURSUANT TO CALIFORNIA WATER CODE SECTIONS 13267 AND 13304

AT THE DOMINGUEZ CHANNEL CARSON, CALIFORNIA

(CASE NO. 1264; FILE NO. 11-184)

This Cleanup and Abatement Order No. R4-2013-0007 (Order) is issued to BP; Chevron Corporation; Phillips 66; and Shell Oil Products US (hereinafter, the "Dischargers") based on provisions of California Water Code sections 13304 and 13267, which authorizes the Regional Water Quality Control Board, Los Angeles Region (Regional Board) to issue a Cleanup and Abatement Order and require the submittal of technical and monitoring reports.

This Order requires the Dischargers to cleanup waste and abate the effects of the discharges of waste, specifically petroleum hydrocarbons, to the Dominguez Channel and observed within the sub-drain pipe system located in the Dominguez Channel levees located southeast of East Carson Street in Carson, California and of petroleum hydrocarbons within soil, soil gas, and groundwater near the Dominguez Channel (the Dominguez Channel and impacted areas near it are collectively referred to as the "Site").

The Regional Board herein finds:

BACKGROUND

- 1. Location: Petroleum hydrocarbons have discharged since at least January 2011, and continue to discharge, into a segment of the Dominguez Channel in Carson, California, approximately 400 feet south of East Carson Street, east of Recreation Road (adjacent to the Go Kart World business at 21830 Recreation Road), and west of the former Active RV business (located at 1152 East Carson Street). The Site location is depicted on Figure 1 within Exhibit A.
- 2. **Dischargers:** BP p.l.c., BP Pipelines (North America) Inc., and/or other BP entity (BP); Chevron Corporation; Phillips 66; and Shell Oil Products US [hereinafter collectively called Dischargers or individually called Discharger] are Responsible Parties (RPs) based upon their operation of petroleum pipelines in the vicinity of the Site.

As detailed in this Order, the Dischargers have caused or permitted waste to be discharged or deposited where it is, or probably will be, discharged into the waters of the State which creates, or threatens to create, a condition of pollution or nuisance.

3. **Groundwater Basin:** The Site is located on the Torrance Plain of the West Coast Groundwater Basin (Basin), in the southwestern part of the Coastal Plain of Los Angeles County. Beneath the Site, the first encountered groundwater is at approximately 5 feet below ground surface (bgs). As described in the Basin Plan, the Basin is underlain by a series of aquifers, the deeper of which are used for drinking water production. These aquifers are with increasing depth, the Gage aquifer, Lynwood aquifer, Silverado aquifer, and Sunnyside aquifer.

As set forth in the *Water Quality Control Plan* for the Los Angeles Region (Basin Plan), which was adopted on June 13, 1994, the Regional Board has designated beneficial uses for groundwater, which include municipal, industrial, process, and agricultural supply uses in the Site area, and has established water quality objectives for the protection of these beneficial uses.

- 4. **Surface Water Basin:** This Site is located in the Dominguez Channel, which is a surface water of the state and of the United States that flows to the Port of Los Angeles and the Pacific Ocean. The designated beneficial uses of the Dominguez Channel as set forth in the Basin Plan include contact and non-contact recreation and estuarine, marine, wildlife, and rare and endangered species habitat.
- 5. Site Description: The Site is a section of the Dominguez Channel, approximately 400 feet south of the Carson Street bridge in Carson, California, and the surrounding area where discharges of petroleum hydrocarbons in the subsurface have occurred. The constituents found include light non-aqueous phase liquid (LNAPL) petroleum and dissolved phase petroleum which appear to have originated from petroleum pipelines in the vicinity of the Dominguez Channel.
- 6. Activities and Chemical Usage: The LNAPL petroleum hydrocarbons discharging at the Dominguez Channel have been characterized as a mixture of (1) a refinery intermediate (partially-refined petroleum product) in the naptha range and (2) crude oil, with crude oil representing less than 5 percent in the least weathered samples (URS Corporation, 2012). Based upon its composition, the discharging LNAPL product appears to originate from one or more petroleum pipelines. Twenty-six (26) pipelines have been identified in the vicinity of the Dominguez Channel. A summary of the ownership and operational history of these pipelines is presented within *Pipeline Assessment Update*¹ by URS Corporation (2012); a copy of this report is included as Exhibit A.

¹ Pipeline Assessment Update uses a numbering system ("URS ID") sequentially from 1 to 27 to identify each identified pipeline. This Cleanup and Abatement Order references pipelines using the "URS ID" number defined in the Pipeline Assessment Update report. While Pipeline Assessment Update references pipelines URS #01 through URS #27, Pipelines URS #01 and URS #03 are believed to be the same pipeline.

The pipeline-related activities associated with each Discharger are summarized as follows.

BP

BP p.l.c., BP Pipelines (North America) Inc., and/or other BP entity (BP) and/or its predecessor companies own(ed) and operate(d) pipelines in the vicinity of the Site. The pipeline for which BP is named as a Discharger and Responsible Party and its contents is identified in Exhibit B. BP's pipeline reportedly transported crude oil. Crude oil has been identified at the Site.

Chevron Corporation

Chevron Corporation's (Chevron's) predecessor companies owned and operated pipelines in the vicinity of the Site. These pipelines and their contents are identified in Exhibit B. Chevron's pipelines reportedly transported crude oil and wastewater. Crude oil has been identified at the Site.

Phillips 66

Phillips 66's predecessor companies owned and operated pipelines in the vicinity of the Site. These pipelines and their contents are identified in Exhibit B. Phillips 66's pipelines reportedly transported crude oil. Crude oil has been identified at the Site.

Shell Oil Products US

Shell Oil Company operated a split refinery that consisted of two properties: a Wilmington Unit to the south of the Site and a Dominguez Unit to the north of the Site, approximately 3 miles apart. The split refinery properties were connected by multiple corridors of pipelines, some of which are adjacent to and crossed the Dominguez Channel near the Site. Because these lines connected a split refinery, they likely transported refinery intermediates, including the naptha-range LNAPL detected at the Site.

Shell Oil Products US (Shell) and its predecessor companies own(ed) and operate(d) pipelines in the vicinity of the Site. These pipelines and their contents are identified in Exhibit B. In addition to the suspected naptha-range LNAPL, Shell's pipelines reportedly transported gasoline, crude oil, hot oil, amine, diethanolamine (DEA), and water. Material resembling naptha-range refinery intermediates and crude oil have been identified at the Site.

EVIDENCE OF DISCHARGES OF WASTE AND BASIS FOR ORDER

7. Waste Discharges: Since January 2011, LNAPL has been appearing within the Dominguez Channel in Carson, California, approximately 400 feet south of East Carson Street. The LNAPL has been observed (1) entering into channel waters from sediments within the bottom of the channel and (2) within horizontal, perforated sub-drain pipe systems installed within both the west and east channel levees. The LNAPL within the sub-drain pipe systems has been observed discharging into the channel waters. The discharges occur primarily during low tides.

Samples of petroleum hydrocarbons entering channel waters from sediments below the bottom of the Dominguez Channel and from groundwater monitoring wells near the Dominguez Channel have been determined to contain primarily naptha-range hydrocarbons, with smaller fractions of crude oil (less than 5%). LNAPL has been observed within discharges from the bottom of the Dominguez Channel, in discharges from levee subdrains to the Dominguez Channel, and in groundwater monitoring wells adjacent to the Dominguez Channel.

- 8. Source Elimination and Remediation Status: LNAPL removal from subdrains within the levees of the Dominguez Channel has been occurring on an interim basis. LNAPL removal has also been occurring from one groundwater monitoring well located within the western levee of the Dominguez Channel. The combination of these efforts has been preventing additional LNAPL discharge to the surface of the Dominguez Channel; however, a more permanent and thorough recovery effort is needed to extract additional LNAPL to permanently eliminate the discharge. In addition, absorbent booms are installed across the Dominguez Channel to intercept any LNAPL discharges to the Dominguez Channel should they resume. These activities were previously performed by the Los Angeles County Flood Control District, which owns and operates the Dominguez Channel. They are now performed by Resource Environmental, LLC (RELLC).
- Summary of Findings from Subsurface Investigations: Technical reports submitted by the Prowell Family Trust (Stechmann Geoscience, Inc., 2011), Tesoro Refining and Marketing Company (Orion Environmental, Inc., 2011), BP Pipelines (AECOM Environment, 2011), and RELLC (URS Corporation, 2011) (URS Corporation, 2012) indicate the following subsurface conditions:
 - a. Three separate water-bearing zones have been encountered in the shallow subsurface near the Site during project investigations:

Zone	Top Depth (feet bgs)	Thickness (feet)	Composition	Flow Direction
A-Zone	0	35	Clays and silts with trace	Toward channel (northeast
			fine-grained sand	or southwest)
B-Zone	35	15	Silty fine sands and silts with	South
			some interbedded clays	
C-Zone	70	Unknown	Silty sands	Northwest

bgs - below the ground surface

Depths and thicknesses are approximate and generalized.

Between the C-Zone and the B-Zone, from approximately 50 to 70 feet bgs are interbedded sands, silts, and clays. Based upon flow directions, the A-Zone and B-Zone appear to be hydraulically connected to the Dominguez Channel. Of these zones, the B-Zone is the most laterally continuous and, therefore, appears to have the highest potential for fluid migration directly affecting the Dominguez Channel. All three of these zones are present within the Bellflower aguitard.

- b. The bed of the Dominguez Channel is constructed with a 5-foot-thick engineered clay layer that is believed to be native soil that was excavated, replaced, and compacted when the Dominguez Channel was deepened. The silty fine sands of the B-Zone are present beneath the clay layer.
- c. The LNAPL seeping into the Dominguez Channel is comprised primarily of intermediate hydrocarbon compounds predominantly in the naptha-range (with less than 5% crude oil mixed in), suggesting that the LNAPL observed is an intermediate blending stock used in the refining process with a small fraction of crude oil.
- d. Detections of gasoline constituents, including di-isopropyl ether (DIPE), have been detected in the B-Zone wells, with relatively lower and less-frequent DIPE concentrations detected in the A- and C-Zone wells. DIPE was detected in groundwater at concentrations up to 1,400 µg/L.
- 10. Regulatory Status: Under orders from the Regional Board, site investigation work has been performed by the Prowell Family Trust, Tesoro Refining and Marketing Company, BP Pipelines, and Resource Environmental, LLC (RELLC). RELLC is serving as an agent for both Chevron Corporation and Shell Oil Products US. Chevron Corporation was representing itself and ConocoPhillips Company (now Phillips 66); therefore, by extension through Chevron Corporation, RELLC has also been representing Phillips 66. Crimson Pipeline, L.P., was also issued an order from this Regional Board to perform work; to date Crimson Pipeline, L.P., has not complied with any of the requirements to perform site investigation work.
- 11. Rationale for Naming Responsible Parties: The transport of refinery intermediate and/or crude oil petroleum products documented to have been transported through the Responsible Parties' pipelines is the basis for naming the Responsible Parties. These same materials have been detected at the Site.
- 12. **Sources of Information:** The sources for the evidence summarized herein include but are not limited to: reports and other documentation in Regional Board files; telephone calls and email communication with Responsible Parties, their attorneys and consultants; and Site visits.

AUTHORITY – LEGAL REQUIREMENTS

13. Section 13304(a) of the California Water Code provides that:

"Any person who has discharged or discharges waste into the waters of this state in violation of any waste discharge requirement or other order or prohibition issued by a regional board or the state board, or who has caused or permitted, causes or permits, or threatens to cause or permit any waste to be discharged or deposited where it is, or probably will be, discharged into the waters of the state and creates, or threatens to create, a condition of pollution or nuisance, shall upon order of the regional board clean up the waste or abate the effects of the waste, or, in the case of threatened pollution or nuisance, take other necessary remedial action, including but not limited to, overseeing cleanup and abatement efforts. A cleanup and abatement order issued by the state board or a regional board may require the provision of, or payment for, uninterrupted replacement water service, which may include wellhead treatment, to each affected public water supplier or private well owner. Upon failure of any person to comply with the cleanup or abatement order, the Attorney General, at the request of the board, shall petition the superior court for that county for the issuance of an injunction requiring the person to comply with the order. In the suit, the court shall have jurisdiction to grant a prohibitory or mandatory injunction, either preliminary or permanent, as the facts may warrant."

- 14. Section 13304(c)(1) of the California Water Code provides that:
 - ". . . the person or persons who discharged the waste, discharges the waste, or threatened to cause or permit the discharge of the waste within the meaning of subdivision (a), are liable to that government agency to the extent of the reasonable costs actually incurred in cleaning up the waste, abating the effects of the waste, supervising cleanup or abatement activities, or taking other remedial actions. . ."
- 15. Section 13267(b)(1) of the California Water Code provides that:

"In conducting an investigation specified in subdivision (a), the regional board may require that any person who has discharged, discharges, or is suspected of having discharged or discharging, or who proposes to discharge waste within its region, or any citizen or domiciliary, or political agency or entity of this state who has discharged, discharges, or is suspected of having discharged or discharging, or who proposes to discharge, waste outside of its region that could affect the quality of waters within its region shall furnish, under penalty of perjury, technical or monitoring program reports which the regional board requires. The burden, including costs, of these reports shall bear a reasonable relationship to the need for the report and the benefits to be obtained from the reports. In requiring those reports, the regional board shall provide the person with a written explanation with regard to the need for the reports, and shall identify the evidence that supports requiring that person to provide the reports."

16. The State Water Resources Control Board (hereafter State Water Board) has adopted Resolution No. 92-49, Policies and Procedures for Investigation and Cleanup and Abatement

of Discharges Under Water Code Section 13304. This Policy sets forth the policies and procedures to be used during an investigation or cleanup of a polluted site and requires that cleanup levels be consistent with State Board Resolution 68-16, the Statement of Policy With Respect to Maintaining High Quality of Waters in California. Resolution 92-49 and the Basin Plan establish the cleanup levels to be achieved. Resolution 92-49 requires the waste to be cleaned up to background, or if that is not reasonable, to an alternative level that is the most stringent level that is economically and technologically feasible in accordance with Title 23, California Code of Regulations (CCR) Section 2550.4. Any alternative cleanup level to background must (1) be consistent with the maximum benefit to the people of the state; (2) not unreasonably affect present and anticipated beneficial use of such water; and (3) not result in water quality less than that prescribed in the Basin Plan and applicable Water Quality Control Plans and Policies of the State Water Board.

DISCHARGER LIABILITY

17. The constituents found at the Site as described in Findings 7 and 9 constitute "waste" as defined in Water Code section 13050(d). The Basin Plan states that "Waters shall not contain oils, greases, waxes or other materials in concentrations that result in a visible film or coating on the surface of the water or on objects in the water, that cause nuisance, or that otherwise affect beneficial uses". The discharge of petroleum hydrocarbons has caused a visible film or coating on the surface of the water and has resulted in the presence of odors. The discharge of waste has resulted in pollution, as defined in Water Code section 13050(l). The presence of petroleum hydrocarbons in the Dominguez Channel exceeds Water Quality Objectives for Inland Surface Waters in the Basin Plan, including the water quality objective for oil and grease. The concentration of waste constituents in soil and groundwater exceed water quality objectives contained in the Basin Plan, including maximum contaminant levels (MCLs). The presence of petroleum hydrocarbons is harmful to aquatic life and human health, resulting in impacts to the designated beneficial uses and pollution.

Multiple residents and other individuals in the vicinity of the Dominguez Channel have observed odors and other impacts due to the discharge of waste; therefore, the discharge to the Dominguez Channel may have resulted in a nuisance by impacting the use of the properties in the vicinity of the Dominquez Channel. The presence of waste at the Site constitutes a "nuisance" as defined in Water Code section 13050(m). The waste is present at concentrations and locations that "is injurious to health, or is indecent, or offensive to the senses, or an obstruction to the free use of property, so as to interfere with the comfortable enjoyment of life or property . . . and affects at the same time an entire community or neighborhood, or any considerable number of persons, although the extent of the annoyance or damage inflicted upon individuals may be unequal."

18. Pollution of Waters of the State: As described in Findings of this Order, the Dischargers are subject to an order pursuant to Water Code section 13304 because the Dischargers have caused or permitted waste to be discharged or deposited where it has discharged to waters of the state and has created, and continues to threaten to create, a condition of pollution or nuisance. The condition of pollution is a priority violation and issuance or adoption of a

cleanup or abatement order pursuant to Water Code Section 13304 is appropriate and consistent with policies of the Regional Board.

As described in Findings in this Order, the Dischargers are subject to an order pursuant to Water Code section 13267 to submit technical reports because existing data and information about the Site indicate that waste has been discharged, is discharging, or is suspected of discharging, at the Site. The technical reports required by this Order are necessary to assure compliance with Section 13304 of the Water Code and State Water Board Resolution 92-49, including to adequately investigate and cleanup the Site to protect the beneficial uses of waters of the state, to protect against nuisance, and to protect human health and the environment.

As described in this Order and the record of the Regional Board, the Dischargers owned and/or operated pipelines in a manner that resulted in the discharges of waste to the Dominguez Channel and in nearby groundwater.

- 19. Due to the activities described in this Order, the Dischargers have caused or permitted wastes, including naptha-range petroleum hydrocarbons, crude oil, and other hydrocarbons, to be discharged or deposited where the wastes are, or probably will be discharged into the waters of the State which creates a condition of pollution or nuisance. The Dischargers have caused or permitted naptha-range petroleum hydrocarbons, crude oil, and other hydrocarbons, to be discharged or deposited where the wastes are or probably will pose a potential human health threat to occupants of the building onsite through direct contact exposure to contaminated soil and/or groundwater or through vapor intrusion into indoor air. The Dischargers, as the current owners and/or operators or former owners and/or operators of facilities at and near the Site, are responsible for complying with this Order.
- 20. This Order requires investigation and cleanup of the site in compliance with the Water Code, the applicable Basin Plan, State Water Board Resolution 92-49, and other applicable plans, policies, and regulations.
- 21. The Regional Board is declining to name additional potentially responsible parties (PRPs) for the Site in this Order at this time. Substantial evidence indicates that the Dischargers caused or permitted waste to be discharged into waters of the state and are therefore appropriately named as responsible parties in this Order. The Regional Board will continue to investigate whether additional PRPs caused or permitted the discharge of waste at the Site and whether these or other persons should be named as additional responsible parties to this Order. The Regional Board may amend this Order or issue a separate order or orders in the future as a result of this investigation and as more information becomes available. Although investigation concerning additional PRPs is ongoing, the Regional Board desires to issue this Order as waiting will only delay remediation of the Site.
- 22. **Need for Technical Reports:** This Order requires the submittal of technical or monitoring reports pursuant to Water Code section 13267². The Dischargers are required to submit the

² Water Code section 13267 authorized the Regional Board to require any person who has discharged, discharges, or is suspected of having discharged or discharging, waste to submit technical or monitoring program reports.

reports because, as described in the Findings in this Order, the Dischargers are responsible for the discharge of waste that has caused, or threatens to cause, pollution and nuisance. The reports are necessary to evaluate the extent of the impacts on water quality and public health and to determine the scope of the remedy.

CONCLUSION

- 23. Issuance of this Order is taken for the protection of the environment and as such is exempt from provisions of the California Environmental Quality Act (CEQA) (Pubic Resources Code section 21000 et seq.) in accordance with California Code of Regulations, title 14, sections 15061(b)(3), 15306, 15307, 15308, and 15321. This Order generally requires the Dischargers to submit plans for approval prior to implementation of cleanup activities at the Site. Mere submittal of plans is exempt from CEQA as submittal will not cause a direct or indirect physical change in the environment and/or is an activity that cannot possibly have a significant effect on the environment. CEQA review at this time would be premature and speculative, as there is simply not enough information concerning the Dischargers' proposed remedial activities and possible associated environmental impacts. If the Regional Board determines that implementation of any plan required by this Order will have a significant effect on the environment, the Regional Board will conduct the necessary and appropriate environmental review prior to Executive Officer approval of the applicable plan.
- 24. Pursuant to Water Code section 13304, the Regional Board may seek reimbursement for all reasonable costs to oversee cleanup of such waste, abatement of the effects thereof, or other remedial action.
- 25. Any person aggrieved by this action of the Regional Board may petition the State Water Resources Control Board (State Water Board) to review the action in accordance with Water Code section 13320 and California Code of Regulations, title 23, sections 2050 and following. The State Water Board must receive the petition by 5:00 p.m., 30 days after the date of this Order, except that if the thirtieth day following the date of this Order falls on a Saturday, Sunday, or state holiday, the petition must be received by the State Water Board by 5:00 p.m. on the next business day. Copies of the law and regulations applicable to filing petitions may be found on the Internet at:

http://www.waterboards.ca.gov/public_notices/petitions/water_quality

or will be provided upon request.

This Order is issued by the Executive Officer pursuant to authority delegated by the Regional Board. The Dischargers may seek reconsideration by the Regional Board. Note, however, that if the Dischargers fail to file a petition within 30 days, in accordance with the State Water Board regulations, the Dischargers will lose their right to review of this Order by the State Water Board.

REQUIRED ACTIONS

THEREFORE, IT IS HEREBY ORDERED, pursuant to California Water Code sections 13304 and 13267, that the Dischargers shall cleanup the waste and abate the effects of the discharge of waste forthwith discharging at, from, and associated with the Site. "Forthwith" means as soon as reasonably possible but in any event no later than the compliance dates presented in the following sections. More specifically, the Dischargers shall:

1. Submit a work plan for the containment of petroleum hydrocarbons and associated wastes discharging into the Dominguez Channel³. The work plan shall provide a description of petroleum hydrocarbon containment activities at the channel surface. The work plan shall propose a schedule for submitting status reports on the operation of the containment systems to the Regional Board.

After approval by the Regional Board Executive Officer, implement the work plan and report results in accordance with the approved work plan schedule.

- 2. Submit a work plan to remove and legally dispose of petroleum hydrocarbons and associated wastes within both channel sub-drain systems⁴. The work plan shall be prepared with the goals of (a) preventing petroleum hydrocarbons within the sub-drain piping from entering the channel and (b) preventing migration of product within the sub-drain piping to other locations. The work plan shall include:
 - a. a map indicating where petroleum hydrocarbons have been detected within the subdrains;
 - b. a map showing planned extraction locations;
 - c. a description of how extraction will be performed; and
 - d. a proposed schedule for periodic status report submittals to this Regional Board describing the sub-drain extraction activities.

After approval by the Regional Board Executive Officer, implement the work plan and report results in accordance with the approved work plan schedule.

At your discretion, a single work plan for Items 1 and 2 may be prepared or they may be prepared as separate work plans.

3. Submit an Interim Remedial Action Plan (IRAP) to control the discharge of petroleum hydrocarbons and associated wastes to prevent any degradation of the surface waters of the Dominguez Channel. The work plan shall include a proposed schedule for implementation of the proposed tasks and for submittal of reports for these tasks to the Regional Board. It shall also include a plan for compliance with the public participation requirements of CWC section 13307.5.

³ Containment booms on the channel surface are currently being operated by Resource Environmental, LLC. Pursuant to this CAO, this will be the collective responsibility of the Dischargers.

⁴ Absorbent materials for LNAPL recovery within the levee sub-drain systems are currently being maintained by Resource Environmental, LLC. Pursuant to this CAO, this will be the collective responsibility of the Dischargers.

After approval by the Regional Board Executive Officer, implement the work plan and report results in accordance with the approved work plan schedule.

- 4. **Develop and Update a Site Conceptual Model:** Submit a revised 3-dimensional illustration constituting a Site Conceptual Model (SCM). The SCM shall include a written presentation with graphic illustrations of the release scenario(s) and the distribution of wastes from the Site and vicinity. The SCM shall be constructed based upon actual data collected from the Site and any other relevant nearby sites that add to the accuracy of the SCM.
 - a. SCMs shall be submitted using existing data. At minimum, a SCM shall include information about:
 - i. The Site-specific hydrogeology and hydrostratigraphy with verified field data;
 - ii. The current groundwater monitoring network with screened intervals;
 - iii. The location of all water supply wells within one mile of the Site as well as other receptors that may be affected by the discharge and migration of waste constituents to the subsurface environment; and
 - iv. The lateral and vertical extent of each chemical of concern in groundwater.
 - b. The SCM shall be updated periodically as new information becomes available. Updates to the SCM shall be included in all future technical reports submitted.
- Complete Delineation of Wastes: Completely delineate the extent of petroleum hydrocarbons and other constituents of concern in soil, soil vapor, and groundwater discharged at or from the Site.
 - a. A Master Work Plan shall be submitted to the Regional Board to provide for full assessment.
 - i. The initial Work Plan shall be a Master Work Plan that describes proposed general assessment techniques and initial sampling locations.
 - Subsequent work plans, if necessary, may propose additional sampling locations, referencing the methodologies within the Master Work Plan. This structure is intended to streamline work plan preparation and review efforts.
 - 2. The Master Work Plan and any subsequent work plans shall include a proposed schedule for completing proposed work.
 - 3. Proposed initial sampling locations shall be provided with the Master Work Plan.
 - ii. Delineation shall include adequate lateral (including off-Site) delineation and vertical delineation of waste constituents such that a complete 3-dimensional SCM

can be generated for impacts to the Dominguez Channel and additional areas where the wastes have impacted the surface or subsurface.

b. Additional work plans may be required if delineation efforts result in multiple iterations of work being necessary to complete full delineation.

After approval by the Regional Board Executive Officer, implement the Work Plan and report results in accordance with the approved work plan schedule.

- 6. Prepare a Human Health Risk Assessment: If requested by the Regional Board, prepare a human health risk assessment (HHRA), and if applicable an ecological risk assessment, considering all waste constituents in the soil matrix, soil gas, and groundwater, all exposure pathways and sensitive receptors and applying existing regulatory human health and ecological screening levels and/or acceptable risk assessment models. The due date for any HHRA reports will be provided if and when an HHRA is requested by the Regional Board.
- 7. **Conduct Remedial Action:** Initiate a phased cleanup and abatement program for the cleanup of any remaining wastes in soil, soil vapor, and groundwater, and the abatement of threats to beneficial uses of water and removal of sources of waste as highest priority. Specifically, you shall:
 - a. Develop a comprehensive Remedial Action Plan (RAP) for cleanup of waste in soil, groundwater, and soil vapor originating from the Site and submit it for Regional Board review and approval. The RAP shall include, at a minimum:
 - i. A description and evaluation of the effectiveness of proposed and alternative remediation options.
 - ii. A description of any pilot projects intended to be implemented.
 - iii. A program for preventing the spread of existing waste constituents in groundwater.
 - iv. A program to initiate remediation of off-site impact of petroleum constituents, if applicable.
 - v. Proposed cleanup goals with a protocol and schedule to reach them. The following information shall be considered when establishing preliminary cleanup goals.
 - 1. Preliminary cleanup goals for soil and groundwater shall be in compliance with State Water Board Resolution 92-49 ("Policies and Procedures for Investigation and Cleanup and Abatement of Discharges Under Water Code Section 13304"). Resolution 92-49, Section III.G. requires cleanup to background, unless that is not reasonable. Alternative cleanup levels to background must comply with California Code of Regulations, Title 23, sections 2550.4, and be consistent with maximum benefit to the people of the state, protect beneficial uses, and result in compliance with the Basin Plan. Alternative cleanup levels for groundwater shall not exceed water quality objectives in the Basin Plan, including California's

MCLs and Notification Levels for drinking water as established by the State Department of Public Health. Alternative cleanup levels for soil and soil vapor shall not exceed levels that will result in groundwater exceeding water quality objectives in the Basin Plan, including California's MCLs and Notification Levels for drinking water as established by the State Department of Public Health.

- 2. Soil cleanup levels set forth in the Regional Board's Interim Site Assessment and Cleanup Guidebook, May 1996.
- 3. Human health protection levels set forth in the current USEPA Region IX's RSLs.
- 4. Protection from vapor intrusion and protection of indoor air quality based on the California EPA's January 2005 (or later version) Use of Human Health Screening Levels (CHHSLS) in Evaluation of Contaminated Properties. Soil vapor sampling requirements are stated in the Department of Toxic Substances Control (DTSC) and Regional Board April 2012 Advisory Active Soil Gas Investigations, and the DTSC October 2011 Guidance for the Evaluation and Mitigation of Subsurface Vapor Intrusion to Indoor Air.
- 5. Groundwater cleanup goals shall not exceed applicable water quality objectives or criteria necessary to protect the beneficial uses, including the Regional Board's Basin Plan water quality objectives (e.g., California's MCLs), Notification Levels for drinking water as established by the State Department of Public Health, State Water Board Ocean Plan water quality objectives, and the California Toxic Rule water quality criteria, at a point of compliance approved by the Regional Board.
- vi. A plan for compliance with the public participation requirements of CWC section 13307.5.
- b. Submit quarterly remediation progress reports to this Regional Board. The remediation progress reports shall document all performance data associated with remediation systems. Following one year of remediation activities, a request may be submitted to the Regional Board to reduce the reporting frequency to a semi-annual schedule.
 - i. Reports shall meet the requirements set forth in the Monitoring and Reporting Program (Exhibit C).
- c. After approval by the Regional Board Executive Officer, implement the RAP and report results in accordance with the approved work plan schedule.
- d. Revisions to the RAP or additional RAPs may be required by the Regional Board if the implemented measure does not completely achieve all Site cleanup goals.

The Regional Board will establish due dates for the RAP and remediation progress reports after sufficient assessment has been performed to enable a RAP to be prepared.

- 8. **Conduct Groundwater Monitoring:** Initiate a groundwater monitoring program as set forth in the Monitoring and Reporting Program (Exhibit C).
- 9. Time Schedule: The Dischargers shall submit all required work plans and reports and complete work within the schedule in any approved work plan or RAP and the time schedule listed in Exhibit D attached hereto and incorporated herein by reference, which may be revised by the Executive Officer without revising this Order.
- 10. This Cleanup and Abatement Order applies only to impacts defined herein as the A-Zone and the B-Zone. C-Zone impacts, which appear to be from a gasoline origin, are recognized as having originated separate from the products in the A- and B-Zones. Therefore, investigation and remediation of the C-Zone (and deeper zones) is exempt under the Order, unless further investigation indicates that that A- and B-Zone impacts actually do impact the C-Zone or deeper intervals.
- 11. The Regional Board's authorized representative(s) shall be allowed:
 - a. Entry upon premises where a regulated facility or activity is located, conducted, or where records are stored, under the conditions of this Order;
 - b. Access to copy any records that are maintained under the conditions of this Order;
 - c. Access to inspect any facility, equipment (including monitoring and control equipment), practices, or operations regulated or required under this Order; and
 - d. The right to photograph, sample, and monitor the Site for the purpose of ensuring compliance with this Order, or as otherwise authorized by the California Water Code.
- 12. Contractor/Consultant Qualification: As required by the California Business and Professions Code sections 6735, 7835, and 7835.1, all reports shall be prepared by, or under the supervision of, a California registered professional engineer or geologist and signed by the registered professional. All technical reports submitted by the Discharger shall include a statement signed by the authorized representative certifying under penalty of law that the representative has examined and is familiar with the report and that to his knowledge, the report is true, complete, and accurate. All technical documents shall be signed by and stamped with the seal of the above-mentioned qualified professionals that reflects a license expiration date.
- 13. The Dischargers shall submit a 30-day advance notice to the Regional Board of any planned changes in name, ownership, or control of the Site and shall provide a 30-day advance notice of any planned physical changes to the Site that may affect compliance with this Order. In the event of a change in ownership or operator, the Dischargers also shall provide a 30-day advance notice, by letter, to the succeeding owner/operator of the existence of this Order, and shall submit a copy of this advance notice to the Regional Board.
- 14. Abandonment of any groundwater well(s) at the Site must be approved by and reported to the Regional Board at least 30 days in advance. Any groundwater wells removed must be replaced within a reasonable time, at a location approved by the Regional Board. With written justification, the Regional Board may approve the abandonment of groundwater wells

without replacement. When a well is removed, all work shall be completed in accordance with California Department of Water Resources Bulletin 74-90, "California Well Standards," Monitoring Well Standards Chapter, Part III, Sections 16-19.

- 15. In the event compliance cannot be achieved within the terms of this Order, the Discharger has the opportunity to request, in writing, an extension of the time specified. The extension request shall include an explanation why the specified date could not or will not be met and justification for the requested period of extension. Any extension request shall be submitted as soon as the situation is recognized and no later than the compliance date. Extension requests not approved in writing with reference to this Order are denied.
- 16. Reference herein to determinations and considerations to be made by the Regional Board regarding the terms of the Order shall be made by the Executive Officer or his/her designee. Decisions and directives made by the Executive Officer in regards to this Order shall be as if made by the Regional Board.
- 17. The Regional Board, through its Executive Officer or other delegate, may revise this Order as additional information becomes available. Upon request by the Discharger, and for good cause shown, the Executive Officer may defer, delete or extend the date of compliance for any action required of the Discharger under this Order. The authority of the Regional Board, as contained in the California Water Code, to order investigation and cleanup, in addition to that described herein, is in no way limited by this Order.
- 18. This Order is not intended to permit or allow the Dischargers to cease any work required by any other Order issued by this Regional Board, nor shall it be used as a reason to stop or redirect any investigation or cleanup or remediation programs ordered by this Regional Board or any other agency. Furthermore, this Order does not exempt the Discharger from compliance with any other laws, regulations, or ordinances which may be applicable, nor does it legalize these waste treatment and disposal facilities, and it leaves unaffected any further restrictions on those facilities which may be contained in other statutes or required by other agencies. Continue any remediation or monitoring activities until such time as the Executive Officer determines that sufficient cleanup has been accomplished and this Order has been rescinded.
- 19. Consistent with Water Code sections 13304 and 13365, reimburse the Regional Board for reasonable costs associated with oversight of the investigation and cleanup of the waste at or emanating from the Site. Provide the Regional Board with the name or names and contact information for the person(s) to be provided billing statements from the State Water Resources Control Board.
- 20. A Public Participation Plan shall be prepared and/or updated when directed by the Executive Officer as necessary to reflect the degree of public interest in the investigation and cleanup process.
- 21. The State Water Board adopted regulations requiring the electronic submittals of information over the Internet using the State Water Board GeoTracker data management system. You are required not only to submit the reports required in this Order, but also to comply by uploading

all reports and correspondence prepared to date and additional required data formats to the GeoTracker system if they have not already been uploaded. Information about GeoTracker submittals, including links to text of the governing regulations, can be found on the Internet at the following link:

http://www.waterboards.ca.gov/water issues/programs/ust/electronic submittal

- 22. The Regional Board, under the authority given by Water Code section 13267(b)(1), requires you to include a perjury statement in all reports submitted by you under this Order. The perjury statement shall be signed by a senior authorized representative (not by a consultant). The perjury statement shall be in the following format:
 - "I, [NAME], certify under penalty of law that this document and all attachments were prepared by me, or under my direction or supervision, in accordance with a system designed to assure that qualified personnel properly gathered and evaluated the information submitted. Based on my inquiry of the person or persons who manage the system, or those persons directly responsible for gathering the information, the information submitted is, to the best of my knowledge and belief, true, accurate, and complete. I am aware that there are significant penalties for submitting false information, including the possibility of fine and imprisonment for knowing violations."
- 23. Failure to comply with the terms or conditions of this Order may result in imposition of civil liabilities, imposed either administratively by the Regional Board or judicially by the Superior Court in accordance with Sections 13268, 13308, and/or 13350, of the California Water Code, and/or referral to the Attorney General of the State of California.
- 24. None of the obligations imposed by this Order on the Dischargers are intended to constitute a debt, damage claim, penalty or other civil action which should be limited or discharged in a bankruptcy proceeding. All obligations are imposed pursuant to the police powers of the State of California intended to protect the public health, safety, welfare, and environment.

Ordered by: Samuel Ung. Samuel Unger, P.E.

Executive Officer

Date: February 8, 2013

WORKS CITED

- AECOM Environment. (2011, October 20). BP Pipelines (North America) Inc. Subsurface Investigation Report Dominguez Channel (approximately 400 feet south of Carson Street) Carson, California.
- Orion Environmental, Inc. (2011, October 20). Technical Report of Soil and Groundwater Investigation.
- Stechmann Geoscience, Inc. (2011, June 11). Additional Limited Phase II Environmental Site Assessment: 1152, 1202, and 1220 E. Carson Street.
- URS Corporation. (2011, October 20). Light Non-Aqueous Phase Liquid Release Assessment Report, Dominguez Channel South of Carson Street, Carson, California.
- URS Corporation. (2012, April 12). Pipeline Assessment Update, Dominguez Channel South of Carson Street, Carson, California.
- URS Corporation. (2012, April 30). Supplemental Site Assessment, Dominguez Channel South of Carson Street, Carson, California.

EXHIBIT A

Pipeline Assessment Update Report Dominguez Channel South of Carson Street Carson, California

by

URS Corporation

April 12, 2012

REPORT

PIPELINE ASSESSMENT UPDATE DOMINGUEZ CHANNEL SOUTH OFCARSON STREET CARSON, CALIFORNIA

Prepared for

Resource Environmental LLC 4700 LA Highway 22, Suite 520 Mandeville, Louisiana 70471

URS Project No. 29868904

April 12, 2012

URS

2020 East First Street, Suite 400 Santa Ana, CA 92705 714-835-6886 Fax: 714-667-7147

PIPELINE ASSESSMENT UPDATE REPORT DOMINGUEZ CHANNEL SOUTH OF CARSON STREET CARSON, CALIFORNIA

This Pipeline Assessment Update Report for the Dominguez Channel south of E. Carson Street in Carson, California, was prepared by URS Corporation on behalf of Resource Environmental LLC in a manner consistent with the level of care and skill ordinarily exercised by professional engineers, geologists, and environmental scientists. This report was prepared under the technical direction of the undersigned.

URS CORPORATION

Joseph R. Liles, PG, CHO

Project Manager

Taras B. Kruk, PG, CF

Principal

Table of Contents

1.1 Objectives	Section 1	Introduction	1-1
Section 2 Site Description and Background 2-1 2.1 Site Description 2-1 2.2 Background 2-1 3-1 Background 3-1 Interim Pipeline Assessment (December 8, 2011) 3-1 3.1.1 Maps and Plans 3-1 3.1.1 Agency Maps and Plans 3-1 3.1.1 Agency Maps and Plans 3-1 3.1.2 Documents and Secondary Resources 3-2 3.1.2.1 Work Plans, Response Letters, Report, Site Assessment, and Quitclaim 3-2 3.1.2 Petitions 3-3 3.1.3 Agencies Contacted 3-3 Agencies Contacted Agenci		1.2 Scope of Work	1-1
2.1 Site Description 2-1 2.2 Background 2-1 2.2 Background 2-1 2-1 3.1 Interim Pipeline Assessment (December 8, 2011) 3-1 3.1.1 Maps and Plans 3-1 3.1.1.2 Facility Maps and Plans 3-1 3.1.1.2 Facility Maps and Plans 3-2 3.1.2 Documents and Secondary Resources 3-2 3.1.2.1 Work Plans, Response Letters, Report, Site Assessment, and Quitclaim 3-2 3.1.2.2 Petitions 3-3 3.1.3 Agencies Contacted 3-3 3.2 Pipeline Assessment Update 3-4 3.2 2.2 2.2 2.3 3.2 2.3 2.3 2.3 3.2 2.3 3.	Section 2		
2.2 Background 2-1	Occident 2		
3.1 Interim Pipeline Assessment (December 8, 2011). 3-1 3.1.1 Maps and Plans 3-1 3.1.1.1 Agency Maps and Plans 3-1 3.1.1.2 Facility Maps and Plans 3-2 3.1.2 Documents and Secondary Resources 3-2 3.1.2.1 Work Plans, Response Letters, Report, Site Assessment, and Quitclaim 3-2 3.1.2.2 Petitions 3-3 3.1.3 Agencies Contacted 3-3 3.1.3 Agencies Contacted 3-3 3.1.3 Agencies Contacted 3-2 Pipeline Assessment Update 3-4 4.1 URS #01—#02 (Chevron, Unocal, ConocoPhilips, Tosco) 4-1 4.1 URS #01—#02 (Chevron, Unocal, ConocoPhilips, Tosco) 4-1 4.2 URS #03 (Crimson, Unocal) 4-1 4.3 URS #04—#14, #16—#18, and #20 (Shell, Mobil) 4-1 4.4 URS #19 (Tesoro, Shell) 4-3 4.5 URS #21, and #23—#26 (ARCO/BP) 4-3 4.6 URS #15 and #22 (Plains, ARCO/BP) 4-4 4.7 URS #27 (APCI) 4-4 4-7 URS #27 (APCI) 4-5 4-7 4-		_	
3.1 Interim Pipeline Assessment (December 8, 2011). 3-1 3.1.1 Maps and Plans 3-1 3.1.1.1 Agency Maps and Plans 3-1 3.1.1.2 Facility Maps and Plans 3-2 3.1.2 Documents and Secondary Resources 3-2 3.1.2.1 Work Plans, Response Letters, Report, Site Assessment, and Quitclaim 3-2 3.1.2.2 Petitions 3-3 3.1.3 Agencies Contacted 3-3 3.1.3 Agencies Contacted 3-3 3.1.3 Agencies Contacted 3-2 Pipeline Assessment Update 3-4 4.1 URS #01—#02 (Chevron, Unocal, ConocoPhilips, Tosco) 4-1 4.1 URS #01—#02 (Chevron, Unocal, ConocoPhilips, Tosco) 4-1 4.2 URS #03 (Crimson, Unocal) 4-1 4.3 URS #04—#14, #16—#18, and #20 (Shell, Mobil) 4-1 4.4 URS #19 (Tesoro, Shell) 4-3 4.5 URS #21, and #23—#26 (ARCO/BP) 4-3 4.6 URS #15 and #22 (Plains, ARCO/BP) 4-4 4.7 URS #27 (APCI) 4-4 4-7 URS #27 (APCI) 4-5 4-7 4-	Section 3		
3.1.1 Maps and Plans 3.1.1 Agency Maps and Plans 3.1.1.2 Facility Maps and Plans 3.1.2 Tacility Maps and Plans 3.1.2 Documents and Secondary Resources 3.2 3.1.2.1 Work Plans, Response Letters, Report, Site Assessment, and Quitclaim 3.2 3.1.2.2 Petitions 3.3 3.1.3 Agencies Contacted 3.3 3.2 Pipeline Assessment Update 3.4			
3.1.1.1 Agency Maps and Plans		3.1.1 Maps and Plans	3-1
3.1.2 Facility Maps and Plans			
3.1.2 Documents and Secondary Resources 3.1.2.1 Work Plans, Response Letters, Report, Site Assessment, and Quitclaim 3.2 3.1.2.2 Petitions 3.1.3 Agencies Contacted 3.3 3.2 Pipeline Assessment Update 3.4 Interim Pipeline Assessment Results (December 8, 2011) 4.1 URS #01—#02 (Chevron, Unocal, ConocoPhilips, Tosco) 4.1 URS #03 (Crimson, Unocal) 4.2 URS #03 (Crimson, Unocal) 4.3 URS #04—#14, #16—#18, and #20 (Shell, Mobil) 4.4 URS #19 (Tesoro, Shell) 4.5 URS #21, and #23—#26 (ARCO/BP) 4.6 URS #15 and #22 (Plains, ARCO/BP) 4.7 URS #27 (APCI) 4.8 Pipeline Assessment Update Results 5.1 Response #01 (APCI) 5.2 Response #02—#05 (Shell) 5.3 Response #06 (ExxonMobil) 5.4 Response #07 (Crimson) 5.5 Response #08—#09 (Chevron EMC) 5.5 Response #08—#09 (Chevron EMC) 5.6 Response #10—#11 (Plains) 5.7 Response #10—#11 (Plains) 5.8 Response #10 (ConocoPhillips) 5.9 Response #17 (Tesoro) 5.4 Limitations 5.4 Limitations 5.4 Limitations 5.4 Limitations 5.5 Response #17 (Tesoro) 5.5 Response #17 (Tesoro) 5.6 Limitations 5.7 Limitations 5.8 Limitations 5.9 Limitations 5.9 Limitations 5.1 Limitations 5.2 Limitations 5.3 Limitations 5.4 Limitations 5.5 Limitations 5.6 Limitations 5.7 Limitations 5.7 Limitations 5.8 Limitations 5.9 Limi			
Assessment, and Quitclaim 3-2 3.1.2.2 Petitions 3-3 3.1.3 Agencies Contacted 3-3 3.2 Pipeline Assessment Update 3-4 Section 4 Interim Pipeline Assessment Results (December 8, 2011) 4-1 4.1 URS #01—#02 (Chevron, Unocal, ConocoPhilips, Tosco) 4-1 4.2 URS #03 (Crimson, Unocal) 4-1 4.3 URS #04—#14, #16—#18, and #20 (Shell, Mobil) 4-1 4.4 URS #19 (Tesoro, Shell) 4-3 4.5 URS #21, and #23—#26 (ARCO/BP) 4-3 4.6 URS #15 and #22 (Plains, ARCO/BP) 4-4 4.7 URS #27 (APCI) 4-4 Section 5 Pipeline Assessment Update Results 5-1 5.1 Response #01 (APCI) 5-1 5.2 Response #02—#05 (Shell) 5-1 5.3 Response #06 (ExxonMobil) 5-2 5.4 Response #07 (Crimson) 5-2 5.5 Response #08—#09 (Chevron EMC) 5-3 5.6 Response #10—#11 (Plains) 5-3 5.7 Response #10—#11 (Plains) 5-3 5.8 Response #16 (ConocoPhillips) 5-4 5.9 Response #17 (Tesoro) 5-4 Section 6 Summary of Findings 6-1			
3.1.2.2 Petitions 3.3.3 3.3 3.3 3.3 3.2 Pipeline Assessment Update 3.4 3.4 Section 4 Interim Pipeline Assessment Results (December 8, 2011) 4.1 URS #01—#02 (Chevron, Unocal, ConocoPhilips, Tosco) 4.1 4.2 URS #03 (Crimson, Unocal) 4.1 4.3 URS #04—#14, #16—#18, and #20 (Shell, Mobil) 4.1 4.4 URS #19 (Tesoro, Shell) 4.5 URS #21, and #23—#26 (ARCO/BP) 4.6 URS #15 and #22 (Plains, ARCO/BP) 4.7 URS #27 (APCI) 4.4 4.7 URS #27 (APCI) 5.1 Response #01 (APCI) 5.2 Response #02—#05 (Shell) 5.3 Response #06 (ExxonMobil) 5.2 5.4 Response #06 (ExxonMobil) 5.2 5.5 Response #08—#09 (Chevron EMC) 5.3 Response #10—#11 (Plains) 5.3 8.8 Response #10—#11 (Plains) 5.3 8.8 Response #16 (ConocoPhillips) 5.4 8.9 Response #17 (Tesoro) 5.4 Section 6 Summary of Findings 6.1 Section 7 Limitations 7.1			
3.1.3 Agencies Contacted 3-3-3 3.2 Pipeline Assessment Update 3-4 Section 4 Interim Pipeline Assessment Results (December 8, 2011) 4-1 4.1 URS #01—#02 (Chevron, Unocal, ConocoPhilips, Tosco) 4-1 4.2 URS #03 (Crimson, Unocal) 4-1 4.3 URS #04—#14, #16—#18, and #20 (Shell, Mobil) 4-1 4.4 URS #19 (Tesoro, Shell) 4-3 4.5 URS #21, and #23—#26 (ARCO/BP) 4-3 4.6 URS #15 and #22 (Plains, ARCO/BP) 4-4 4.7 URS #27 (APCI) 5-1 5.1 Response #01 (APCI) 5-1 5.2 Response #02—#05 (Shell) 5-1 5.3 Response #06 (ExxonMobil) 5-2 5.4 Response #07 (Crimson) 5-2 5.5 Response #08—#09 (Chevron EMC) 5-3 5.6 Response #10—#11 (Plains) 5-3 5.7 Response #10—#11 (Plains) 5-3 5.8 Response #16 (ConocoPhillips) 5-4 5.9 Response #17 (Tesoro) 5-4 Section 6 Summary of Findings 6-1 Section 7 Limitations 7-1		Assessment, and Quitclaim	3-2
3.2 Pipeline Assessment Update 3-4 Section 4 Interim Pipeline Assessment Results (December 8, 2011) 4-1 4.1 URS #01—#02 (Chevron, Unocal, ConocoPhilips, Tosco) 4-1 4.2 URS #03 (Crimson, Unocal) 4-1 4.3 URS #04—#14, #16—#18, and #20 (Shell, Mobil) 4-1 4.4 URS #19 (Tesoro, Shell) 4-3 4.5 URS #21, and #23—#26 (ARCO/BP) 4-3 4.6 URS #15 and #22 (Plains, ARCO/BP) 4-4 4.7 URS #27 (APCI) 4-4 Section 5 Pipeline Assessment Update Results 5-1 5.1 Response #01 (APCI) 5-1 5.2 Response #02—#05 (Shell) 5-1 5.3 Response #06 (ExxonMobil) 5-2 5.4 Response #07 (Crimson) 5-2 5.5 Response #10—#11 (Plains) 5-3 5.7 Response #16 (ConocoPhillips) 5-3 5.8 Response #16 (ConocoPhillips) 5-4 5.9 Response #17 (Tesoro) 5-4 Section 6 Summary of Findings 6-1 Section 7 Limitations 7-1			
Section 4 Interim Pipeline Assessment Results (December 8, 2011) 4-1 4.1 URS #01—#02 (Chevron, Unocal, ConocoPhilips, Tosco) 4-1 4.2 URS #03 (Crimson, Unocal) 4-1 4.3 URS #04—#14, #16—#18, and #20 (Shell, Mobil) 4-1 4.4 URS #19 (Tesoro, Shell) 4-3 4.5 URS #21, and #23—#26 (ARCO/BP) 4-3 4.6 URS #15 and #22 (Plains, ARCO/BP) 4-4 4.7 URS #27 (APCI) 4-4 Section 5 Pipeline Assessment Update Results 5-1 5.1 Response #01 (APCI) 5-1 5.2 Response #02—#05 (Shell) 5-1 5.3 Response #06 (ExxonMobil) 5-2 5.4 Response #07 (Crimson) 5-2 5.5 Response #08—#09 (Chevron EMC) 5-3 5.6 Response #10—#11 (Plains) 5-3 5.7 Response #16 (ConocoPhillips) 5-4 5.9 Response #17 (Tesoro) 5-4 Section 6 Summary of Findings 6-1 Section 7 Limitations 7-1 </td <td></td> <td></td> <td></td>			
4.1 URS #01—#02 (Chevron, Unocal, ConocoPhilips, Tosco) 4-1 4.2 URS #03 (Crimson, Unocal) 4-1 4.3 URS #04—#14, #16—#18, and #20 (Shell, Mobil) 4-1 4.4 URS #19 (Tesoro, Shell) 4-3 4.5 URS #21, and #23—#26 (ARCO/BP) 4-3 4.6 URS #15 and #22 (Plains, ARCO/BP) 4-4 4.7 URS #27 (APCI) 4-4 Section 5 Pipeline Assessment Update Results 5-1 5.1 Response #01 (APCI) 5-1 5.2 Response #02—#05 (Shell) 5-1 5.3 Response #06 (ExxonMobil) 5-2 5.4 Response #07 (Crimson) 5-2 5.5 Response #09 (Chevron EMC) 5-3 5.6 Response #10—#11 (Plains) 5-3 5.7 Response #12—#15 (BP) 5-3 5.8 Response #17 (Tesoro) 5-4 Section 6 Summary of Findings 6-1 Section 7 Limitations 7-1		3.2 Pipeline Assessment Update	3-4
4.2 URS #03 (Crimson, Unocal) 4-1 4.3 URS #04—#14, #16—#18, and #20 (Shell, Mobil) 4-1 4.4 URS #19 (Tesoro, Shell) 4-3 4.5 URS #21, and #23—#26 (ARCO/BP) 4-3 4.6 URS #15 and #22 (Plains, ARCO/BP) 4-4 4.7 URS #27 (APCI) 5-1 5.1 Response #01 (APCI) 5-1 5.2 Response #02—#05 (Shell) 5-1 5.3 Response #06 (ExxonMobil) 5-2 5.4 Response #07 (Crimson) 5-2 5.5 Response #08—#09 (Chevron EMC) 5-3 5.6 Response #10—#11 (Plains) 5-3 5.7 Response #12—#15 (BP) 5-3 5.8 Response #16 (ConocoPhillips) 5-4 5.9 Response #17 (Tesoro) 5-4 Section 6 Summary of Findings 6-1 Section 7 Limitations 7-1	Section 4	Interim Pipeline Assessment Results (December 8, 2011)	4-1
4.2 URS #03 (Crimson, Unocal) 4-1 4.3 URS #04—#14, #16—#18, and #20 (Shell, Mobil) 4-1 4.4 URS #19 (Tesoro, Shell) 4-3 4.5 URS #21, and #23—#26 (ARCO/BP) 4-3 4.6 URS #15 and #22 (Plains, ARCO/BP) 4-4 4.7 URS #27 (APCI) 5-1 5.1 Response #01 (APCI) 5-1 5.2 Response #02—#05 (Shell) 5-1 5.3 Response #06 (ExxonMobil) 5-2 5.4 Response #07 (Crimson) 5-2 5.5 Response #08—#09 (Chevron EMC) 5-3 5.6 Response #10—#11 (Plains) 5-3 5.7 Response #12—#15 (BP) 5-3 5.8 Response #16 (ConocoPhillips) 5-4 5.9 Response #17 (Tesoro) 5-4 Section 6 Summary of Findings 6-1 Section 7 Limitations 7-1		4.1 URS #01—#02 (Chevron, Unocal, ConocoPhilips, Tosco)	4-1
4.3 URS #04—#14, #16—#18, and #20 (Shell, Mobil) 4-1 4.4 URS #19 (Tesoro, Shell) 4-3 4.5 URS #21, and #23—#26 (ARCO/BP) 4-3 4.6 URS #15 and #22 (Plains, ARCO/BP) 4-4 4.7 URS #27 (APCI) 5-1 5.1 Response #01 (APCI) 5-1 5.2 Response #02—#05 (Shell) 5-1 5.3 Response #06 (ExxonMobil) 5-2 5.4 Response #07 (Crimson) 5-2 5.5 Response #08—#09 (Chevron EMC) 5-3 5.6 Response #10—#11 (Plains) 5-3 5.7 Response #12—#15 (BP) 5-3 5.8 Response #16 (ConocoPhillips) 5-4 5.9 Response #17 (Tesoro) 5-4 Section 6 Summary of Findings 6-1 Section 7 Limitations 7-1			
4.4 URS #19 (Tesoro, Shell) 4-3 4.5 URS #21, and #23—#26 (ARCO/BP) 4-3 4.6 URS #15 and #22 (Plains, ARCO/BP) 4-4 4.7 URS #27 (APCI) 4-4 Section 5 Pipeline Assessment Update Results 5-1 5.1 Response #01 (APCI) 5-1 5.2 Response #02—#05 (Shell) 5-1 5.3 Response #06 (ExxonMobil) 5-2 5.4 Response #07 (Crimson) 5-2 5.5 Response #08—#09 (Chevron EMC) 5-3 5.6 Response #10—#11 (Plains) 5-3 5.7 Response #12—#15 (BP) 5-3 5.8 Response #16 (ConocoPhillips) 5-4 5.9 Response #17 (Tesoro) 5-4 Section 6 Summary of Findings 6-1 Section 7 Limitations 7-1			
4.6 URS #15 and #22 (Plains, ARCO/BP) 4-4 4.7 URS #27 (APCI) 4-4 Section 5 Pipeline Assessment Update Results 5-1 5.1 Response #01 (APCI) 5-1 5.2 Response #02—#05 (Shell) 5-1 5.3 Response #06 (ExxonMobil) 5-2 5.4 Response #07 (Crimson) 5-2 5.5 Response #08—#09 (Chevron EMC) 5-3 5.6 Response #10—#11 (Plains) 5-3 5.7 Response #12—#15 (BP) 5-3 5.8 Response #16 (ConocoPhillips) 5-4 5.9 Response #17 (Tesoro) 5-4 Section 6 Summary of Findings 6-1 Section 7 Limitations 7-1		4.4 URS #19 (Tesoro, Shell)	4-3
4.7 URS #27 (APCI) 4-4 Section 5 Pipeline Assessment Update Results 5-1 5.1 Response #01 (APCI) 5-1 5.2 Response #02—#05 (Shell) 5-1 5.3 Response #06 (ExxonMobil) 5-2 5.4 Response #07 (Crimson) 5-2 5.5 Response #08—#09 (Chevron EMC) 5-3 5.6 Response #10—#11 (Plains) 5-3 5.7 Response #12—#15 (BP) 5-3 5.8 Response #16 (ConocoPhillips) 5-4 5.9 Response #17 (Tesoro) 5-4 Section 6 Summary of Findings 6-1 Section 7 Limitations 7-1	•		
Section 5 Pipeline Assessment Update Results .5-1 5.1 Response #01 (APCI) .5-1 5.2 Response #02—#05 (Shell) .5-1 5.3 Response #06 (ExxonMobil) .5-2 5.4 Response #07 (Crimson) .5-2 5.5 Response #08—#09 (Chevron EMC) .5-3 5.6 Response #10—#11 (Plains) .5-3 5.7 Response #12—#15 (BP) .5-3 5.8 Response #16 (ConocoPhillips) .5-4 5.9 Response #17 (Tesoro) .5-4 Section 6 Summary of Findings .6-1 Section 7 Limitations .7-1			
5.1 Response #01 (APCI) 5-1 5.2 Response #02—#05 (Shell) 5-1 5.3 Response #06 (ExxonMobil) 5-2 5.4 Response #07 (Crimson) 5-2 5.5 Response #08—#09 (Chevron EMC) 5-3 5.6 Response #10—#11 (Plains) 5-3 5.7 Response #12—#15 (BP) 5-3 5.8 Response #16 (ConocoPhillips) 5-4 5.9 Response #17 (Tesoro) 5-4 Section 6 Summary of Findings 6-1 Section 7 Limitations 7-1			
5.2 Response #02—#05 (Shell) 5-1 5.3 Response #06 (ExxonMobil) 5-2 5.4 Response #07 (Crimson) 5-2 5.5 Response #08—#09 (Chevron EMC) 5-3 5.6 Response #10—#11 (Plains) 5-3 5.7 Response #12—#15 (BP) 5-3 5.8 Response #16 (ConocoPhillips) 5-4 5.9 Response #17 (Tesoro) 5-4 Section 6 Summary of Findings 6-1 Section 7 Limitations 7-1	Section 5		
5.3 Response #06 (ExxonMobil) 5-2 5.4 Response #07 (Crimson) 5-2 5.5 Response #08—#09 (Chevron EMC) 5-3 5.6 Response #10—#11 (Plains) 5-3 5.7 Response #12—#15 (BP) 5-3 5.8 Response #16 (ConocoPhillips) 5-4 5.9 Response #17 (Tesoro) 5-4 Section 6 Summary of Findings 6-1 Section 7 Limitations 7-1	·	5.1 Response #01 (APCI)	5-1
5.4 Response #07 (Crimson) 5-2 5.5 Response #08—#09 (Chevron EMC) 5-3 5.6 Response #10—#11 (Plains) 5-3 5.7 Response #12—#15 (BP) 5-3 5.8 Response #16 (ConocoPhillips) 5-4 5.9 Response #17 (Tesoro) 5-4 Section 6 Summary of Findings 6-1 Section 7 Limitations 7-1			
5.5 Response #08—#09 (Chevron EMC) 5-3 5.6 Response #10—#11 (Plains) 5-3 5.7 Response #12—#15 (BP) 5-3 5.8 Response #16 (ConocoPhillips) 5-4 5.9 Response #17 (Tesoro) 5-4 Section 6 Summary of Findings 6-1 Section 7 Limitations 7-1			
5.6 Response #10—#11 (Plains) 5-3 5.7 Response #12—#15 (BP) 5-3 5.8 Response #16 (ConocoPhillips) 5-4 5.9 Response #17 (Tesoro) 5-4 Section 6 Summary of Findings 6-1 Section 7 Limitations 7-1			
5.7 Response #12—#15 (BP) 5-3 5.8 Response #16 (ConocoPhillips) 5-4 5.9 Response #17 (Tesoro) 5-4 Section 6 Summary of Findings 6-1 Section 7 Limitations 7-1		5.5 Response #08—#09 (Chevron EMC)	5-3 5-3
5.8 Response #16 (ConocoPhillips) 5-4 5.9 Response #17 (Tesoro) 5-4 Section 6 Summary of Findings 6-1 Section 7 Limitations 7-1			
5.9 Response #17 (Tesoro)			
Section 6 Summary of Findings6-1 Section 7 Limitations			
Section 7 Limitations	Section 6	- · · · · · · · · · · · · · · · · · · ·	
	Section 7		

List of Tables

- 1 Pipeline Assessment Data Matrix
- 2 Submitted Pipeline Information Matrix

List of Figures

- 1 Site Vicinity Map
- 2 Assessment Area and Identified Petroleum Pipelines
- 3 Assessment Area and Submitted Pipeline Information

aka also known as

APCI Air Products and Chemicals, Inc.
ARCO Atlantic Richfield Company
BP BP Pipelines (North America), Inc.

CDWR California Department of Water Resources

Chevron Corporation

Chevron EMC Chevron Environmental Management Company

Conoco Inc.

ConocoPhillips Company
Crimson Crimson Pipeline, L.P.
dba doing business as
DEA diethanolamine

DOGGR California Department of Conservation, Division of Oil, Gas &

Geothermal Resources

DOT U.S. Department of Transportation ExxonMobil ExxonMobil Pipeline Company

LACDPW Los Angeles County Department of Public Works

LACDR Los Angeles County Department of Roads
LACFCD Los Angeles County Flood Control District

LARWQCB California Regional Water Quality Control Board, Los Angeles Region

LNAPL light non-aqueous phase liquid Mobil ExxonMobil Corporation

NPMS National Pipeline Mapping System

OSFM California Department of Forestry and Fire Protection, Office of the State

Fire Marshal

PE Professional Engineer
PG Professional Geologist

Phillips Petroleum Company
Plains Plains All American Pipeline, L.P.

PHMSA U.S. Department of Transportation Pipeline and Hazardous Materials

Safety Administration

RELLC Resource Environmental, L.L.C.

Shell Oil Products US

SWRCB California Environmental Protection Agency, State Water Resources

Control Board

Tesoro Corporation/Tesoro Refining and Marketing Company

Tosco Tosco Corporation
Unocal Union Oil of California
URS URS Corporation

WOGA Western Oil & Gas Association

Presented in this document are the updated results and findings of an assessment of historical and existing pipelines in the vicinity of the Dominguez Channel just south of the E. Carson Street Bridge in Carson, California. Light non-aqueous phase liquid (LNAPL) has been appearing within the Dominguez Channel approximately 400 feet south of E. Carson Street since January 2011. The release area is within a Los Angeles County Flood Control District (LACFCD) channel with multiple potential sources and preferential pathways. The California Regional Water Quality Control Board, Los Angeles Region (LARWQCB) has been working in collaboration with other agencies, under U.S. Environmental Protection Agency (USEPA) lead, to facilitate the assessment and remedy of the release.

A Pipeline Assessment Interim Report dated December 8, 2011, providing detailed information regarding historical and existing pipelines in the area that may be potential sources for the LNAPL, was prepared by URS Corporation (URS) on behalf of Resource Environmental LLC (RELLC) and submitted to the LARWQCB. Following submittal of the Interim Report, the LARWQCB issued Orders to the pipeline owners and operators in the vicinity of the channel on December 13, 2011, requiring submittals of information about pipeline operations due on January 31, 2012. The LARWQCB subsequently extended the deadline to February 15, 2012. The new information presented in this Pipeline Assessment Update Report incorporates the additional materials received from the pipeline owners and operators with respect to the area of investigation initially addressed in the Interim Report. Information submitted for pipelines outside the area of investigation are not included in this report.

1.1 OBJECTIVES

Overall objectives of the pipeline assessment are as follows:

- Identify all pipelines near the LNAPL release observed in the channel
- Identify the current and historical ownership of the pipelines, and
- Identify the status (i.e., abandoned, removed, idle, or in-service) and contents of the pipelines.
- Identify the service history (e.g., historical contents, integrity testing, modifications, and repairs) of the pipelines.

1.2 SCOPE OF WORK

The ongoing scope of work implemented for this assessment included:

- Reviewing publicly available agency and facility maps and plans and other available documents and secondary resources
- Contacting and interviewing agencies for knowledge of any pipeline information adjacent to the LNAPL release
- Compiling and reviewing information provided by the pipeline companies to the LARWOCB
- Reassessment of the Pipeline Assessment Interim Report dated December 8, 2011
- Preparing an update report including an updated pipeline information matrix.

1.3 REPORT FORMAT

This Pipeline Assessment Update Report contains the following sections:

- Section 1 presents an Introduction and summary of the Objectives, Scope of Work, and Report Format
- Section 2 presents a Site Description and Background Information
- Section 3 presents a discussion of the Investigative Methods
- Section 4 presents a discussion of the Interim Pipeline Assessment Results
- Section 5 presents a discussion of the company submittals for this Pipeline Assessment Update
- Section 6 presents a Summary of Findings
- Section 7 describes the Limitations to this assessment
- Section 8 lists References cited in the document.

2.1 SITE DESCRIPTION

The observed LNAPL release area is located in the Dominguez Channel approximately 400 feet south of the E. Carson Street Bridge in Carson, California (Figure 1). The assessment area and identified pipelines within the vicinity are shown on Figures 2 and 3.

2.2 BACKGROUND

The LARWQCB has issued Orders pursuant to section 13267 of the Clean Water Act that requires potential responsible parties to complete assessments of the contaminants of concern impacting soil, soil vapor, and groundwater at the Dominguez Channel and determine the extent to which their facilities may have contributed to the release. The Investigative Orders dated May 26, 2011, were issued to ConocoPhillips Company (ConocoPhillips), Crimson Pipeline, L.P. (Crimson), Shell Oil Products US (Shell), Tesoro Corporation, Prowell Family Trust, Chevron Environmental Management Company (Chevron EMC) and Chevron Pipeline (Chevron-Pipeline), and BP Pipelines. In an effort to respond to the LARWQCB with a regional approach, rather than in potential source-specific manner, RELLC contacted all of the parties identified in the respective Orders, and has been authorized by Chevron and Shell to act on their behalf in all future matters before regulatory agencies with regard to this effort.

According to the information provided in the 13267 Orders issued by the LARWQCB, LNAPL has been appearing within the Dominguez Channel in Carson, California, approximately 400 feet south of Carson Street since January 2011. The LNAPL suspected to be of petroleum origin has been observed (1) entering into channel waters from sediments within the bottom of the channel and (2) within horizontal, perforated sub-drain pipe systems installed within both the west and east channel levees. As the channel operator, the LACDPW initially performed containment operations using booms and absorbent pads in the channel. RELLC has assumed the containment operations since January 2012. In addition to the recovery of LNAPL from channel waters, RELLC has been removing LNAPL from the sub-drain system (using product socks) on both sides of the channel and off the groundwater table (product skimming of Well R-MW-6 installed along the western levee).

The LARWQCB has reported that samples of LNAPL entering channel waters from sediments in the bottom of the channel contain primarily gasoline-range hydrocarbons, with smaller fractions of heavier-end diesel and oil-range hydrocarbons. LNAPL examined from the western sub-drain system was observed to be approximately 0.25 inch thick on one occasion with a clear and colorless appearance. LNAPL examined from the eastern sub-drain system was observed to be dark-brown to black and translucent. Based upon the variation in the visual appearance of the LNAPL, the LARWQCB suspects that multiple releases of petroleum may be involved.

Additional investigations performed by URS (2011) have indicated that LNAPL collected off groundwater near the Dominguez Channel is an intermediate naphtha mixed with some crude oil (less than 5%) likely associated with pipelines. It did not appear that there were major components of gasoline, diesel, or jet fuel in any of the product samples collected for forensic analysis near the channel. The sources of the release have yet to be identified, but appear to be associated with locally active or abandoned underground petroleum pipelines.

The following sections describe the investigative methods and available resources used to implement the ongoing pipeline assessment. Section 3.1 includes a description of resources reviewed in preparing the Pipeline Assessment Interim Report dated December 8, 2011, and Section 3.2 summarizes documents reviewed that were submitted in response to the LARWQCB December 13, 2012 Oder and incorporated into this Pipeline Assessment Update.

3.1 INTERIM PIPELINE ASSESSMENT (DECEMBER 8, 2011)

Documents and other resources reviewed for the Pipeline Assessment Interim Report dated December 8, 2011 are summarized below.

3.1.1 Maps and Plans

For purposes of assessing pipelines in the vicinity of the LNAPL release, publicly available agency and facility maps and plans were reviewed. The pipeline information was cross referenced between the various maps and plans to determine the size, alignment, status, and ownership of the pipeline.

3.1.1.1 Agency Maps and Plans

The following agency maps and plans associated with the pipeline assessment were reviewed:

- Land Records Substructure Map No. W-222 was obtained from the LACDPW. The map identifies various utility pipelines, their size, ownership, and in some cases, a date of abandonment. The last correction date on the map was April 20, 1960.
- Levee Side Subdrain System Dominguez Channel, Carson, California Figures 2-5 were obtained from the Geology Investigations Unit of the LACDPW Geotechnical and Materials Engineering Division. The maps were used for identifying various sampling locations along the Dominguez Channel. However, various utilities within the Dominguez Channel and its berms from Sta. 318+68.78 to 359+00 were identified. A date of June 2011 appeared in the title block of the plan.
- Dominguez Channel Wilmington Ave. to Avalon Blvd. Channel Excavation, Clay Lining and Stone Revetment Plan and Profile Sheets 4-6 were obtained from LACFCD. The plans of the channel were identical to the Levee Side Subdrain System Dominguez Channel described above. The stationing of the plans was from Sta. 318+68.78 to 348+00 and the date of May 1963 appeared in the title block of the plan.
- Pipeline Map No. W-222 was obtained from the City of Carson Engineering Department.
 The map was a replica of the Land Records Substructure Map No. W-222 described above.
- The National Pipeline Mapping System (NPMS), Public Map Viewer of the U.S. Department of Transportation Pipeline and Hazardous Materials Safety Administration (PHMSA) was observed online. The NPMS, Public Map Viewer provided general information and location of gas and hazardous liquid transmission pipelines under PHMSA jurisdiction. However, due to PHMSA's security policy, the view of the public map is limited to a 1:24,000 scale (approximately 0.2 miles). In addition, pipelines status

shown for the investigation area is limited to in-service or idle pipelines. The abandoned or removed pipelines were not identified in the public map.

3.1.1.2 Facility Maps and Plans

The following facility maps and plans associated with the investigative activities were reviewed:

- Long Beach Wilmington Harbor Area Oil Handling Facility Map was produced by Western Oil & Gas Association (WOGA). The map is no longer produced and the last revision date on the map was January 1973. The map identifies various pipelines, its owner, size, and commodity carried (oil, natural gasoline, or refined product).
- Dominguez Hill Crude Trunk Line Drawing Y-1413 was obtained from Shell. The map identifies the 6" Dominguez Hill Crude Line from Perry Street to Edgar Street. The last revision date on the map was November 27, 1968.
- Abandoned Inter-Refinery Pipelines Wilmington & Dominguez Refineries Drawings Y-5166-H, Y-5166-J, and Y-5166-K were obtained from Shell. The three maps identify the (12") No. 15 Line (URS#06), (12") No. 17 Line (URS#05), (10") No. 2 Line (URS#14), and (8") No. 1 Line (URS#04) from Perry Street to Edgar Street. The last revision dates on the maps were July 1977 (for Y-5166-H), February 1994 (for Y-5166-J), and February 1975 (for Y-5166-K).
- Ventura Product Line Drawings Y-3080 (Key Map) and Y-4023 were obtained from Shell. The maps identify the 4" Ventura Gas Line from Perry Street to Edgar Street (URS#13). The last revision dates on the maps were June 1997 (for Y-3080) and November 1968 (for Y-4023).
- Carson-Van Nuys PDX Line, 6" Product Line D.W.P. R/W Alignment Drawing Y-3085 was obtained from Shell. The map identifies product lines crossing the Dominguez Channel near 213th Street and the (8") Lines 21 (URS#19) and 22 (URS#20) along the western levee of the Dominguez Channel. The last revision date on the map was January 30, 2006.
- Mobil Torrance Pipeline Project 10" H₂ Pipeline Alignment Drawings 2137-A-112 and 113 were obtained from Air Products and Chemicals. The map identifies the 10" H₂ Pipeline (URS#27) along the western levee of the Dominguez Channel. The stationing of the plans was from Sta. 98+00 to 121+00, and the last revision date on the map was July 15, 2002.

3.1.2 Documents and Secondary Resources

Available documentation was reviewed for historical descriptions, status, and ownership of the pipeline.

3.1.2.1 Work Plans, Response Letters, Report, Site Assessment, and Quitclaim

The following documentations were collected and reviewed as part of the pipeline assessment:

 Well Installation Work Plan (for Chevron Texaco Heritage Site No. 21-1316), dated October 4, 2002, by Harding ESE, Inc.

- Work Plan for Investigation and Remediation of Perry Street Pipeline Investigation Area, Perry Street and 215th Place, Carson, California, dated April 30, 2001, by Montgomery Watson.
- Response letter to Greg Bishop of LARWQCB regarding Requirement for Technical Report Dominguez Channel, Carson, California, dated May 6, 2011, by Larry Alexander, President of Crimson.
- Response letter to Wendy Liu of LARWQCB regarding Tosco Perry Street Pipeline Request for Pipeline Information, dated November 7, 2011, by Daniel Carrier, Senior Geologist, Real Estate & Remediation Services of Unocal.
- Pipeline Abandonment Report, Perry Street Investigation, Shell Oil Company, dated November 9, 2001, by C₂REM.
- Phase I Environmental Site Assessment: Vince's Automotive Specialties, 1209 East Carson Street, Carson, California, dated June 19, 1998, by PHR Environmental Consultants.
- Quitclaim Deed and Agreement (from Mobil to Shell), dated May 15, 1975.

3.1.2.2 Petitions

The following petitions were downloaded from the California Environmental Protection Agency, State Water Resources Control Board (SWRCB) Water Quality Petitions website:

- Petition File A-2163(a) BP Pipelines (North America) Inc. [13267 Order Regarding Dominguez Channel Site].
- Petition File A-2163(b) ConocoPhillips Company [13267 Order Regarding Dominguez Channel Site] Part 1 and 2. Petition appears to be the same petition for Chevron with the exception of the following footnote 1:
 - "This site is subject to a contract agreement between Chevron EMC [Environmental Management Company] and ConocoPhillips, whereby going forward, Chevron EMC will be responsible for remediation of the historical releases at the site, including the existing LUST case and any actions required by this Order. See Declaration of Amy E. Gaylord, paragraph 3."
- Petition File A-2163(c) Chevron Environmental Management Company [13267 Order Regarding Dominguez Channel Site] Part 1 and 2.
- Petition File A-2163(d) Crimson Pipeline, L.P. [13267 Order Regarding Dominguez Channel Site].
- Petition File A-2163(e) Tesoro Refining and Marketing Company [13267 Order Regarding Dominguez Channel Site] Part 1, 2 and 3.

3.1.3 Agencies Contacted

The following agencies were contacted and interviewed for knowledge regarding pipeline information in the vicinity the LNAPL release:

- City of Carson, Engineering Department
- California Department of Forestry and Fire Protection, Office of the State Fire Marshal (OSFM), Sacramento Office
- California Department of Forestry and Fire Protection, OSFM, Lakewood Office
- U.S. Department of Transportation PHMSA, NPMS, and
- State of California Department of Conservation, Division of Oil, Gas & Geothermal Resources (DOGGR).

3.2 PIPELINE ASSESSMENT UPDATE

Per Orders by LARWQCB sent on December 13, 2011, pipeline owners and operators were required to submit technical information on pipelines owned or operated within a 1-mile radius of the LNAPL release. The requested technical information includes: identification number, owner identification, current owner, ownership history, size, material, product, oxygenates, status, integrity test failures, contact, notes, and source. In addition, a scaled map identifying the location of each pipeline, and Shapefiles (in GCS NAD_83 system) for use with geographic information system (GIS) mapping, were requested. All of the companies have responded to the Order as follows:

- Air Products and Chemicals, Inc. (APCI)
- BP Pipelines (North America), Inc. (BP)
- Chevron Environmental Management Company (Chevron EMC)
- ConocoPhillips Company (ConocoPhillips)
- Crimson Pipeline, LP (Crimson)
- ExxonMobil Pipeline Company (ExxonMobil)
- Plains All American Pipeline, LP (Plains All American)
- Shell Oil Products US (Shell)
- Tesoro Refining and Marketing Company (Tesoro)

The documents submitted by these companies were reviewed and the findings incorporated into this Pipeline Assessment Update.

This section includes a discussion of the status, current ownership, and location of pipelines in the vicinity of the LNAPL release based on publicly available agency and facility maps, plans, and documents, secondary sources, and agency contacts. These results were included in the Pipeline Assessment Interim Report dated December 8, 2011, and are provided with updated information in this section. A summary of the findings is presented in Table 1 (Pipeline Assessment Data Matrix), illustrated on Figure 2 (Assessment Area and Identified Petroleum Pipelines), and described below. For reference purposes, each pipeline identified in this phase of assessment has been assigned a URS identification number (URS #). The following sections are organized by reported pipeline ownership.

4.1 URS #01—#02 (CHEVRON, UNOCAL, CONOCOPHILIPS, TOSCO)

Two 6" pipelines, which run in a north-south orientation within the Perry Street right-of-way then traverse along the northeasterly access road of the Dominguez Channel, are identified on Figure 2 as URS #01 and URS #02. The two pipelines have appeared on various maps identified as two 6" *Union Oil* pipelines. Union Oil Company of California, dba Unocal merged with Chevron Corporation in 2005 and became a wholly-owned subsidiary.

In a response letter by Daniel Carrier, Senior Geologist, Real Estate & Remediation Services of Unocal to Wendy Liu of LARWQCB, regarding a 6" diameter wastewater pipeline and a crude oil pipeline located along Perry Street between 213th Street and Carson Street, Unocal stated that they sold the crude oil pipeline in 1997 as part of 76 Products (76 Products is an oil refining and marketing arm of Unocal) to Tosco. In addition, the response letter also stated that in a separate letter from 76 Products (now Tosco), the portion of wastewater pipeline (URS #02) from 213th Street to Del Amo Boulevard was leased by Shell. Unocal has found no records of what Shell transported through the pipeline (Unocal, 2001). Tosco was later acquired by Phillips Petroleum who later merged with Conoco to form ConocoPhillips in 2002.

4.2 URS #03 (CRIMSON, UNOCAL)

An additional 6" pipeline, identified as 6" Union Oil, was observed on the LACFCD's Dominguez Channel Plan (Sheet 6). The 6" Union Oil pipeline is identified on Figure 2 as URS #03, which is shown to intersect URS #01 near the Dominguez Channel and traverse along the northerly access road of the Dominguez Channel.

It has been stated in a response letter by Larry Alexander, President of Crimson, to Greg Bishop of LARWQCB that "Crimson does own an idle crude oil pipeline which parallels and is adjacent to the Dominguez Channel in the vicinity of the Site. The pipeline is known as the Dominguez Gathering pipeline. It is a 6-inch diameter crude oil pipeline originally constructed by Unocal" (Crimson, 2011). However, it was unclear as to which 6" Union Oil pipeline within the access road belongs to Crimson.

4.3 URS #04—#14, #16—#18, AND #20 (SHELL, MOBIL)

Shell reportedly abandoned six pipelines (URS #04, URS #05, URS #06, URS #08, URS #11, and URS #14) that run in a north-south orientation within the Perry Street right-of-way, cross the Dominguez Channel in a westerly direction along Carson Street, and then continue along

Recreation Road. The pipelines were operated from the late 1920s and early 1930s until the early 1970s. The Shell pipelines reportedly carried crude oil, refined products, and partially-refined products. Documentation pertaining to the pipeline abandonment details is apparently not available; however, Shell abandoned the pipelines in place in the early 1970s. Reportedly, the pipelines have not transported fluids since they were abandoned (Montgomery Watson, 2001).

Two additional pipelines (URS #10 and URS #16) abandoned by Shell are located along Carson Street. A 6" steel pipeline (URS #10) was a crude oil pass-through pipeline starting at the intersection of a replaced 6" *Dominguez Hill Fuel Line* segment (URS #08) at Perry Street, crossing the channel along Carson Street, and continuing south along Recreation Road. A second 6" pipeline (URS #16) was a short north-south segment of pipe that appears located at the intersection of Carson and Perry Streets. There was no product content listed for URS #16. According to the LACDPW (Land Records Substructure Map No. W-222), the two pipelines (URS #10 and URS #16) were abandoned in 1973 and 1960, respectively.

According to C₂Rem's Pipeline Abandonment Report, portions of the Shell 4" Ventura Gas Line (URS #12) and Shell 6" Dominguez Hill Fuel Line (URS #09) within Perry Street only were relocated and replaced in 1962. The decision to replace these two pipelines was based on the proximity of these pipelines to the edge of the pipeline right-of-way, conflict with any future potential development, and to facilitate pipeline maintenance (C₂Rem, 2001).

In addition, a 12" butadiene pipeline (URS #07) shown on the LACDPW Land Records Substructure Map No. W-222 was never constructed. According to C₂Rem's Pipeline Abandonment Report, in 1971 Shell management contemplated the construction of a 12" 11.5-mile long pipeline between the Torrance Synthetic Rubber Plant and the Mormon Island Terminal. A Los Angeles County Department of Roads (LACDR) permit was applied for and acquired; however, according to both the information provided by Shell employees and field observations during subsurface utility work, construction of the butadiene pipeline did not occur (C₂Rem, 2001).

The LACFCD's Dominguez Channel Plan (Sheet 6) shows 4" and 6" Shell pipelines (URS #17) traveling in a north-south direction across the Dominguez Channel, with the pipelines crossing the channel having been removed and capped near both sides of the channel. The linear distance of removed pipeline, however, is unknown (consequently, shown as dashed lines on Figure 2). The southerly portions of the abandoned pipelines continue into Lauder Street.

Update to URS #17: Additional documentation provided by the LACDPW includes copies of a permit and completion notice from the LACFCD for the removal of a "utility bridge crossing" permitted to Shell Oil Company that extended over the Dominguez Channel just south of Carson Street. LACDPW also provided a copy of a letter from Shell Oil Company to the LACFCD confirming that removal of the "pipeline crossing" was completed on October 21, 1960. A 1954 aerial photo of Carson Street and the Dominguez Channel shows the crossing located at URS #17 (Figure 1). Based on these documents, it is likely that the Shell pipelines were not buried beneath the channel and were abandoned no later than 1960 when the "pipeline crossing" was removed.

Two 8" amine pipelines (URS #18), which travel in a parallel direction within the southwesterly access road of the Dominguez Channel, are identified as Mobil lines in the LACFCD's

Dominguez Channel Plan (Sheets 4-6). However, the two parallel pipelines were released and quit claimed from Mobil to Shell in 1975 (Mobil, 1975). The H₂ Pipeline Alignment Drawings 2137-A-112 and 113 by Air Products and Chemicals, Inc. (APCI) addressed the pipelines as abandoned.

The NPMS, Public Map and the research at the OSFM both confirmed an 8" pipeline (URS #20) identified as *Line 22* traversing in a parallel direction within the southwesterly access road of the Dominguez Channel. The NPMS and OSFM both stated the status of the pipeline as out of service or idle. The NPMS lists the pipeline product as water.

4.4 URS #19 (TESORO, SHELL)

Tesoro operates an 8" jet fuel pipeline (URS #19), which travels along the southwesterly access road of the Dominguez Channel. The NPMS Public Map and research at the OSFM both identified the pipeline as *Line 21*, with the pipeline in service. Tesoro reportedly purchased the pipeline from Shell in 2007.

4.5 URS #21, AND #23—#26 (ARCO/BP)

A 10" pipeline (URS #21) identified as *Line 1* by BP, travels along the northeasterly access road of the Dominguez Channel, then crosses approximately 8 feet below the bottom of the Dominguez Channel north of Carson Street and continues into Recreation Road. It has been stated in emails between Donna M. DiRocco, LA Basin Environmental Coordinator of BP and Greg Bishop of LARWQCB regarding ownership of the pipeline, that *Line 1* was originally an Atlantic Richfield Company (ARCO) pipeline. ARCO was later purchased by BP in 2000. An abandoned segment of pipeline (URS #24) within the Dominguez Channel appeared in the APCI drawing and was identified as abandoned and re-routed to the current location of URS #21; however, no other mentioned of this abandonment could be found.

The NPMS Public Map confirmed an active 12" BP natural gas pipeline (URS #23) identified as 211 Stocker Carson REF. The pipeline traverses along the northeasterly access road of the Dominguez Channel, then crosses approximately 15 feet below the bottom of the Dominguez Channel north of Carson Street and continues into Recreation Road. An abandoned segment of pipeline (URS #26) within the Dominguez Channel appeared in the APCI drawing and was identified as abandoned and re-routed to the current location of URS #23; however, no other mention of this abandonment could be found.

The WOGA map shows a pipeline labeled *R-266*. Ownership of the pipeline is discussed in an email response from Donna M. DiRocco, LA Basin Environmental Coordinator of BP to Greg Bishop of LARWQCB. BP states that "The R-266 is a designation from the old WOGA (Western Oil and Gas) maps (maps no longer produced). The "R" designation stood for Atlantic Richfield. Each pipeline company was given their own letter designation. The 266 was a sequential WOGA number designation given to two Richfield lines – an 8" oil and a 10" oil. In this case it is referring to 10" Line 1 (URS #21) and 8" Line 6 (URS #22). As far as we know Line 1 and Line 6 have always been in Crude service and cross under the Dominguez Channel. Line 1 is now BP's pipeline. Line 6 was sold to Plains All American in approximately 1999. Further research has discovered an old abandoned section of 8" Line 6 (URS #25) that crosses the Dominguez Channel in the same general area, but was abandoned prior to 1964" (BP

Petition, 2011). In a follow-up email by Donna M DiRocco, she states that the abandoned portion of the pipeline remains BP's asset, even though it has not been in service since approximately 1964 (BP Petition, 2011).

4.6 URS #15 AND #22 (PLAINS, ARCO/BP)

Research at the OSFM indicates that the 8" Line 6 (URS #22) pipeline referenced above is owned by Plains and the status of the pipeline is "out of service". As stated above, the pipeline was sold to Plains in 1999 by ARCO/BP. Research at the OSFM also identified an active 16" crude oil pipeline (URS #15) within Perry Street which then crosses beneath the Dominguez Channel and continues into Lauder Street. The pipeline has also been referred to in various documents as the 16" Four Corners Crude Oil (in reference to ARCO/Four Corners Crude) and is owned by Plains.

4.7 URS #27 (APCI)

A Record Drawing dated July 5, 2002, prepared for APCI, indicates the presence of a10" hydrogen pipeline that travels along the southwesterly access road of the Dominguez Channel. The pipeline is listed in the NPMS and designated as an "in service" hydrogen gas line operated by APCI.

This section includes a discussion of the information provided by the pipeline owners and operators pursuant to the Orders issued by the LARWQCB on December 13, 2011.

A summary of the submitted information specific to the LNAPL release area is presented in Table 2 (Submitted Pipeline Information Matrix). The supplied documentation for each pipeline has been organized by response number (Response #) included on Figure 3 (Assessment Area and Submitted Pipeline Information). A pipeline response number (Response #) and corresponding URS identification number (URS #) for each pipeline (assigned as part of the Interim Pipeline Assessment) are included in Table 2. In addition, pipelines addressed in Table 2 are shaded in Table 1 as a cross-reference. A summary of the pipeline responses by company are provided below along with a comparison of the findings described in the Interim Pipeline Assessment Results.

5.1 RESPONSE #01 (APCI)

Air Products and Chemicals, Inc. (APCI) provided information for an active 10" carbon steel pipeline (Response #01), which travels parallel along the westerly access road of the Dominguez Channel. The provided alignment of the pipeline correlates with previous research (URS #27), with hydrogen gas transport as the only pipeline use. APCI states that they installed the pipeline 11 years ago (2001) and that there has been no other owner or operator.

5.2 RESPONSE #02—#05 (SHELL)

Information provided by Shell Oil Products US (Shell) confirmed with the previous research for the *Dominguez Hills Crude Line* #6 (Response #02), *Carson Plant Line* #21 (Response #03), *Carson Plant Line* #22 (Response #04), and *Ventura Field to Wilmington Inter-Refinery* 4" *Gasoline Line* #18 (Response #05).

According to Shell, the *Dominguez Hills Crude Line #6* (Response #02) is an abandoned 6" carbon steel pipeline that transported crude oil. The abandoned segment crossing the Dominguez Channel was reportedly removed and the remaining ends and capped on each side of the channel. The provided alignment of the pipeline also compares with previous research (URS #10), with ownership by Shell.

Shell has identified Tesoro as the current owner of the *Carson Plant Line #21* (Response #03), an 8" carbon steel pipeline. Alignment and provided information up to 2007 (pipeline was sold to Tesoro in 2007) correlates with previous research (URS #19). Shell also indicated that the pipeline was used to transport lean diethanolamine (DEA) and jet fuel during Shell's ownership. Based on information provided by Tesoro (Response #17) it is reasonable to conclude that Response #03 and Response #17 are the same 8" pipeline.

The Carson Plant Line #22 (Response #04) is an idle 8" carbon steel pipeline that transported fat DEA and water. The provided information and alignment of the pipeline correlate with previous research (URS #20), with ownership by Shell.

According to Shell, the *Ventura Field to Wilmington Inter-Refinery 4" Gasoline Line #18* (Response #05) is an abandoned 4" carbon steel pipeline that once transported gasoline. Shell also stated in their notes that "[in] 1974 – abandoned segments in the Dominguez Channel

[were] removed and remaining pipeline ends capped on either side of channel right-of-way" (Shell Submission 2012). The Shapefiles provided by Shell show the 4" pipeline capped at the southerly right-of-way of the channel and terminates at the intersection of Lauder Street and S. Edgar Street. A pipeline segment north of the channel was not indicated in the Shapefiles. Previous research also indicated an abandoned and capped 6" pipeline located along the 4" pipeline (URS #17). However, no alignment or information was provided for the 6" pipeline. Shell has been identified as the only owner of both the pipelines.

In addition to the Shell submittal, the LACDPW provided copies of a permit and completion notice from the LACFCD for the removal of a "utility bridge crossing" permitted to Shell Oil Company that extended over the Dominguez Channel just south of Carson Street. LACDPW also provided a copy of a letter from Shell Oil Company to the LACFCD confirming that removal of the "pipeline crossing" was completed on October 21, 1960. A 1954 aerial photo of Carson Street and the Dominguez Channel shows the crossing located at URS #17 (Figure 1). Based on these documents, it is likely that the Shell pipelines (4" gasoline pipeline described in Response #05 and the 6" pipeline identified as part of URS #17) were not buried beneath the channel and were abandoned no later than 1960 when the "pipeline crossing" was removed.

5.3 RESPONSE #06 (EXXONMOBIL)

ExxonMobil Pipeline Company (ExxonMobil) has identified Shell as the current owner of the *Amine Lines #7 and #8* (Response #06), which are two 8" steel pipelines with current operating status unknown. Alignment and provided information up to 1975 (pipelines were sold to Shell in May 15, 1975) compares with previous research (URS #18). However, Shell did not acknowledge ownership of the pipelines in its submittals. Shapefiles for the pipelines' alignment were not provided. Location of the amine lines were identified in an exhibit by ExxonMobil as traveling within the westerly access road of the Dominguez Channel.

5.4 RESPONSE #07 (CRIMSON)

Crimson Pipeline, LP (Crimson) provided information for the *Norwalk #1 – Dominguez Gathering Line* (Response #07). The pipeline is an inactive 6" steel line, which travels in a north-south orientation within the Perry Street right-of-way and then traverses along the easterly access road of the Dominguez Channel.

Previous research based on the LACFCD's Dominguez Channel Plan (Sheet 6), shows two 6" *Union Oil*¹ pipelines (URS #01 and URS #03) as intersecting near the Dominguez Channel and then traversing in parallel along the easterly access road of the Dominguez Channel. Based on the information provided, it is reasonable to conclude that the two 6" *Union Oil* pipelines (URS #01 and URS #03) shown in the LACFCD's plan is the single *Norwalk #1 – Dominguez Gathering Line* (Response #07).

In addition, information provided by Chevron EMC (Response #08) and ConocoPhillips (Response #16) both identified Crimson as the current owner of the 6" *Union Oil* pipeline. It is reasonable to conclude that Response #07, Response #08, and Response #16 are the same 6"

_

¹ Union Oil Company, dba Unocal merged with Chevron Corporation in 2005 and became a wholly-owned subsidiary.

gathering line; and are the same line initially identified as two lines (URS #01 and URS #03) in the Interim Pipeline Assessment.

5.5 RESPONSE #08—#09 (CHEVRON EMC)

Chevron Environmental Management Company (Chevron EMC) has identified Crimson as the current owner of the 6" *Dominguez No. 2* pipeline (Response #08). As described earlier, it is reasonable to conclude that Response #07, Response #08, and Response #16 are referring to the same 6" *Union Oil* pipeline (URS #01 and URS #03).

According to Chevron EMC, a 6" Lease to Field Dept. for Wastewater Line (Response #09) is an inactive 6" steel pipeline that once transported crude oil and then wastewater. The pipeline has also been identified to be the same 6" Union Oil pipeline (URS #02) with ownership by Unocal.

5.6 RESPONSE #10—#11 (PLAINS)

Plains All American Pipeline, L.P. (Plains) provided information for *Line 093D* (Response #10). The pipeline is an active 16" carbon steel pipeline currently used to transport crude oil. The provided information and alignment of the pipeline correlates with previous research (URS #15) passing beneath the channel, with Plains as the current owner.

Plains also provided information for *Line 006A* (Response #11). The pipeline is an inactive 8" carbon steel pipeline that was used to transport crude oil. The provided specifications for the pipeline compare with previous research (URS #22), with Plains as the current owner. However, the pipeline alignment obtained from the Shapefiles provided by Plains differs from the alignment reported in the Interim Pipeline Assessment. Previous research has shown the pipeline crossing the Dominguez Channel at the north side of the Carson Street Bridge (Figure 2), whereas the Shapefile shows the pipeline crossing beneath the Carson Street Bridge (Figure 3).

Plains has reportedly owned the pipelines since 2006. From 1999 to 2006, ownership is reported as Pacific Pipeline System, LLC. Prior to 1999, ownership is reported as ARCO/BP.

5.7 RESPONSE #12—#15 (BP)

Information provided by BP Pipelines (North America), Inc. (BP) includes *Line 211* (Response #12), *Line 1R* (Response #13), *Line 1* (aka R266-1) (Response #14), and *Line 6* (aka R66-6) (Response #15).

Line 211 (Response #12) is an active 12" carbon steel pipeline that originally transported crude oil and since 2000 has been transporting natural gas. The pipeline specifications correlate with previous research (URS #23), with ownership by ARCO/BP since 1994. The portion of pipeline alignment from Shapefiles provided by BP differs from AECOM's² exhibit (part of BP submission) and previous research; the discrepancy noted is the section of pipe beneath Carson Street. Previous research indicated an abandoned segment of pipeline (URS #26) that was rerouted to its current location of Response #12; however, no mention of this abandonment could be found in the BP submission.

-

² Atlantic Richfield Company is the entity that manages remediation activities for BP, who in turn obtained petroleum forensics review services from AECOM.

According to BP, Line 1R (Response #13) is an abandoned 10" carbon steel pipeline that once transported crude oil. BP also stated in their notes that "1R refers to the portion of Line 1 that had to be replaced and rerouted in 1963 due to the widening of the Dominguez Channel. 1R also includes the remainder of the line within the one-mile radius. 1R was subsequently abandoned in 1994 due to the Northridge earthquake. It was subsequently purged with Nitrogen" (BP Submission 2012). A Shapefile for the pipeline alignment was not provided by BP. However, AECOM's exhibit and previous research show Line 211 and Line 1R along parallel alignments. The pipeline specifications correlate with previous research (URS #21), with ownership by ARCO/BP since 1994.

According to BP, *Line 1* (aka *R266-1*) (Response #14) is an abandoned 10" carbon steel pipeline that once transported crude oil. The pipeline was reportedly abandoned in 1963 due to widening of the channel. A Shapefile for the pipeline alignment was not provided by BP. However, AECOM's exhibit and previous research confirm the alignment of the abandoned pipeline, which terminates at S. Edgar St. (south of I-405) to the south. In addition, the provided information correlates with previous research (URS #24), with ownership by ARCO/BP since 1994.

The portion of an 8" carbon steel pipeline identified as *Line* 6 (aka *R266-6*) (Response #15) by BP was noted as abandoned in 1963 due to widening of the channel. BP also noted that the "remainder [of the pipeline] was sold to Pacific Pipelines (Plains) in 1999" (BP Submission 2012). A Shapefile for the pipeline alignment was not provided by BP. However, AECOM's exhibit and the provided information correlates with previous research (URS #25), with ownership of the abandoned portion by BP since 2000. This pipeline appears to terminate at S. Edgar St. (south of I-405) at approximately the same location as the Plains *Line* 006A (Response #11), which is assumed to be the "remainder" of the pipeline south of that location.

5.8 RESPONSE #16 (CONOCOPHILLIPS)

ConocoPhillips Company (ConocoPhillips) has identified Crimson as the current owner of *Line 700A2-001* (Dominguez Estates Portion of Norwalk Trunk Line) (Response #16). As described earlier, it is reasonable to conclude that Response #07, Response #08, and Response #16 are referring to the same 6" *Union Oil* pipeline. According to previous research, the 6" *Union Oil* pipeline (previously noted as two pipelines URS #01 and URS #03) was sold to Tosco³ in 1997 and then to Crimson in 2008.

5.9 RESPONSE #17 (TESORO)

Based on submittals by Tesoro Corporation (Tesoro), the *Carson Plant Line #21* (Response #17) is an active 8" carbon steel pipeline that is used to transport jet fuel. Based on information provided by Shell (Response #03) it is reasonable to conclude that Response #03 and Response #17 are the same 8" pipeline. The provided information and alignment of the pipeline correlates with previous research (URS #19), owned by Tesoro since 2007 and previously owned by Shell since circa 1975.

_

³ Tosco merged into Phillips Petroleum in 2001, and Conoco and Phillips subsequently merged on August 30, 2002 to become ConocoPhillips.

Presented in this Pipeline Assessment Update are the findings incorporated from an earlier Pipeline Assessment Interim Report dated December 8, 2011, along with the findings from recent submittals by pipeline owners and operators that responded to a December 13, 2011 Order by the LARWQCB for additional information on pipeline operations. The Pipeline Assessment Interim Report included information on 27 pipelines (URS #01 to URS #27) with reported ownerships by ConocoPhillips, Crimson, Shell, BP, Plains and APCI. There were 17 company responses (Response#01 to Response#17) provided by APCI, Shell, ExxonMobil, Crimson, Chevron, Plains, BP, ConocoPhillips, and Tesoro for 15 of the pipelines (URS #01, URS #02, URS #03, URS #10, URS #15, URS #17, URS #18, URS #19, URS #20, URS #21, URS #22, URS #23, URS #24, URS #25, and URS #27) located within the Pipeline Assessment area. No new pipelines were identified within this area, but there were several differences observed from the earlier pipeline descriptions.

Some major differences from what was initially described in the Pipeline Assessment Interim Report are as follows:

- A 4" abandoned pipeline (and possibly a 6" abandoned pipeline) that was owned by Shell (URS #17) was reported to carry gasoline and crossed the Dominguez Channel south of Perry St. Additional information obtained from LACDPW indicates that the pipeline likely crossed the Dominguez Channel aboveground on a "utility bridge" and not beneath the channel. Therefore, the Shell pipeline likely did not exist beneath the channel where LNAPL has been observed.
- The pipeline *Norwalk #1 Dominguez Gathering Line* owned by Crimson appears to be a single pipeline that was initially identified as two pipelines (URS #01 and URS #03).
- The pipeline alignment obtained from Shapefiles provided by Plains *Line 006A* differs from the alignment reported in the Interim Pipeline Assessment. Previous research has shown the pipeline (URS #22) crossing the Dominguez Channel at the north side of the Carson Street Bridge (Figure 2), whereas the Shapefile shows the pipeline crossing beneath the Carson Street Bridge (Resp#11, Figure 3).

In addition to the above differences, many of the abandoned pipelines identified in the Pipeline Assessment Interim Report (URS #04, URS #05, URS #06, URS #08, URS #09, URS #11, URS #12, URS #13, URS #14, URS #16, and URS #26) were not addressed in the company responses.

Also, Plains reported the ownership of one active (URS #15) and one inactive (URS #22) pipeline as belonging to Plains from 2006 to present, Pacific Pipeline System from 1999 to 2006, and ARCO/BP prior to 1999. However, information regarding the historical use of these pipelines could not be found in the BP submittals. The URS#15 pipeline is buried beneath the channel where LNAPL has been observed.

The conclusions presented in this report are professional opinions based solely upon the data described herein. They are intended exclusively for the purpose outlined in this report and the location and project indicated. This report was prepared for the sole use and benefit of RELLC. The scope of services performed in execution of this Pipeline Assessment Update may not be appropriate to satisfy the needs of other users, and any use or reuse of this document or the findings, conclusions, or recommendations presented herein is at the sole risk of said user.

Given that the scope of services for this assessment was limited, and that conditions may vary between the points explored, it is possible that currently unrecognized conditions may be present within the assessment area. Should site use or conditions change, the information and conclusions in this report may no longer apply. Opinions relating to pipeline conditions are limited to data obtained from this assessment and actual conditions might vary from those encountered at the times and resources where data were obtained. No express or implied representation or warranty is included or intended in this report except that the work was performed within the limits prescribed by RELLC with the customary thoroughness and competence of professionals working in the same area on similar projects.

- Air Products and Chemicals, Inc., Mobil Torrance Pipeline Project 10" H2 Pipeline Alignment Drawings 2137-A-112 and 113.
- BP Petition, 2011. A-2163(a) BP Pipelines (North America) Inc. [13267 Order Regarding Dominguez Channel Site]. May 26.
- BP Submission, 2012. Submission of Pipelines Inventory in Response to Order by LARWQCB.
- Chevron Petition, 2011. A-2163(c) Chevron Environmental Management Company [13267 Order Regarding Dominguez Channel Site] Part 1 and 2. May 26.
- City of Carson Engineering Department, Pipeline Map No. W-222.
- ConocoPhillips Petition, 2011. A-2163(b) ConocoPhillips Company [13267 Order Regarding Dominguez Channel Site] Part 1 and 2. May 26.
- C₂REM, 2001. Pipeline Abandonment Report Perry Street Investigation Shell Oil Company. November 9.
- Crimson. 2011. Response letter to Mr. Greg Bishop, LARWQCB re: Requirement for Technical Report Dominguez Channel Carson, California. May 6.
- Crimson Petition, 2011. A-2163(d) Crimson Pipeline, L.P. [13267 Order Regarding Dominguez Channel Site]. May 26.
- Harding ESE, 2002. Well Installation Work plan (For Chevron Texaco Heritage Site No. 21-1316). October 4.
- Los Angeles County Department of Public Works (LACDPW), Land Records Substructure Map No. W-222.
- Los Angeles County Department of Public Works (LACDPW) Geotechnical and Materials Engineering Division, Geology Investigations Unit, *Levee Side Subdrain System Dominguez Channel Carson, California Figures 2-5*.
- Los Angeles County Flood Control District (LACFCD), Dominguez Channel Wilmington Ave. To Avalon Blvd. Channel Excavation, Clay Lining and Stone Revetment Plan and Profile Sta. 318+67.78 to Sta. 329+00 Sheets 4-6.
- Mobil, 1975. Quitclaim Deed and Agreement (From Mobil to Shell). May 15.
- Montgomery Watson, 2001. Work Plan for Investigation and Remediation of Perry Street Pipeline Investigation Area, Perry Street and 215th Place, Carson, California. April 30.
- PHR Environmental Consultants, 1998. Phase I Environmental Site Assessment: Vince's Automotive Specialties 1209 East Carson Street Carson, California. June 19.
- Shell Oil, Dominguez Hill Crude Trunk Line Drawing Y-1413.
- Shell Oil, Abandoned Inter-Refinery Pipelines Wilmington & Dominguez Refineries Drawings Y-5166-H, Y-5166-J and Y-5166-K.
- Shell Oil, Ventura Product Line Drawings Y-3080 and Y-4023.

- Shell Oil, Carson Van Nuys PDX Line 6" Product Line D.W.P. R/W Alignment Drawing Y-3085.
- Shell Submission, 2012. Submission of Pipelines Inventory in Response to Order by LARWQCB.
- Tesoro Petition, 2011. A-2163(e) Chevron Environmental Management Company [13267 Order Regarding Dominguez Channel Site] Part 1, 2 and 3. May 26.
- Unocal, 2001. Response Letter to Ms. Wendy Liu, LARWQCB re: Tosco Perry Street Pipeline Request for Pipeline Information. November 7.
- U.S. Department of Transportation Pipeline and Hazardous Materials Safety Administration (PHMSA), *National Pipeline Mapping System (NPMS)*, *Public Map Viewer*.
- URS, 2011. Light Non-Aqueous Phase Liquid Release Assessment Report. Water Code Section 13267 Order Dated May 26, 2011, Requiring Technical Reports for Dominguez Channel Site, South of Carson Street, Carson, Los Angeles County. October 20.
- Western Oil & Gas Association (WOGA), Long Beach Wilmington harbor Area Oil Handling Facility Map.

TABLE I
PIPELINE ASSESSMENT DATA MATRIX
(December 8, 2011 Submittal)
Dominguez Channel South of Carson Street
Carson, California
(Page 1 of 8)

	******** ****************************	The state of the s
	Helbeneze i	The control of the co
		The position was the code of t
(Page 1 of 8)	with the second	The process of the country of the bill and t
		D. D. State Co.
	Marin Coledo	Cathering Spales Cathering Spales Cathering Devices Cathering Periods Cathering Periods Cathering Periods
		Toward Committee of the
	# # #	a a a

TABLE 1
PIPELINE ASSESSMENT BATA MATRIX
(December 8, 2011 Submittal)
Dominguez Channel South of Carson Street
Carson, California
(Page 2 of 8)

Note: Pipelines of Highlighted Rows are further addressed in Table 2	Notes	The pipeline was constructed in October 1926 and the length of the pipeline is approximately 2.8 milles (14,784 ft).	The pipeline was constructed in February 1953.	The pipeline was constructed in August 1942 and the length of the pipeline is approximately 2.8 miles (14,784 ft).	The proposed 12" pipeline was to be 11.5 miles (6.) 720 ft) long. According to Pipeline Abandonment Report (6,REM 2001), the pipeline was never constructed and field observations confirmed the absence of the pipeline.
Note: Pipel	References	The pipeline travels within 1) LACDPW, Land Records Substructure Map No. W-222. Perry St and Casnon St. Perry St and Casnon St. 2) LACDPW, Levee Side Subdrain System Domingue Consers beneath the 2) LACDPW, Levee Side Subdrain System Domingue Consers beneath the St. 3 Air Products and Chemicals, Mobil Torrance Pipeline northerly edge of Carson St. Project, 10" Hy Pipeline Alignment Dawn 2.1374-1.13. Indige and continues into: 4) Well installation Work Plan (for Chevron Texaco Heritage Recreation Road. St. Pheline Abandonment Report (Perry Street Investigation, Spelline View Willington Refinery, American Administration Refinery, Programment Pro	The pipeline which travels 11 LACDPW, Land Records Substructure Map No. W-222. within Ferry St and Care. 12 LACDPW, Leves Side Substructure Map No. W-222. State crosses beneath Charmel, Figures 2. Dominguez Channel near the 13 Shell Oil Abandoned Inter-Refinery Pipelines. Wilmington northerly edge of the Caron (& Dominguez Refineries Drawings Y-S166-4, V-S166-4) and V-Studies and continues into 1516-6. Recreation Road. The overall inter-refinery Sy Well installation Work Plan (for Cherron Texaco Heritage pipeline operated between Size No. 2-1.315) plane (A (Harding ESE 2002). The Obminguez Refinery and 51 Pipeline Albandoment Report (Perry Street Investigation, the Wilmington Refinery. Shell Oil Company) (C,REM 2001).	1) LiOCDPW, Land Records Substructure Map No. W-222. 2) LACDPW, Levee Side Subdains System Dominguez (Jamel, Figure 2. 3) Self Glands, Figure 2. 3) Shell Oil, Abandoned Inter-Refinery Pipelines, Willnington B. Dominguez Refineries Drawings Y-5166-1, Y-5166-1 and Y-5166-1. 4) Air Products and Chemicals, Mobil Torrance Pipeline Project. 10° H, Pipeline Algorinent Drawing 213-A-113. 5) Well Installation Work Plan (for Chevron Teasoo Heritage Site No. 2,13346) Pipeline Algorinent Report (Perry Street Investigation, Shell Oil Company) (C,REM 2001).	The proposed pipeline was to 1) LACDPW, Land Records Substructure Map No. W-222. Be constructed between the 2) Pipeline Abandonment Report (Perry Street Torrance Synthetic Robber Investigation, Shell Oil Company) (C ₂ REM 2001). Plant and Mormon Island.
	Pipeline Route	The pipeline travels within Perry St and Cason 50, then Cosses beneath the Dominguez Channel near the northerly-edge of Caron St bridge and continues into Recreation Road. The overall inter-refinery pipeline operated between the Dominguez Refinery and the Dominguez Refinery and the Dominguez Refinery and the Wilmington Refinery.	The pipeline which travels within Perry St and Carson St. then crosses beneath Dominguez Channel near the northerly edge of the Carson Shorige and continues into Recreation Road. The overall inter-refinery pipeline operated between the Dominguez Reinery and the Wilmington Refinery.	The pipeline travels within Perry Stand Casson St, then Casson St, then Channel and Channel and Channel near the northerty edge of the Carson St bridge and confitness into Recreation Road. The overall inter-refinery pipeline operated between the Domingue Refinery and the Wilmington Refinery and the Wilmington Refinery.	The proposed pipeline was to be constructed between the Torrance Synthetic Rubber Plant and Mormon Island.
(2.10.4.284.)	Pipeline Status	LACDPW, Land Records Substructure Map No. W-222 shows the pipeline as abandoned in August 1973. Pipeline Abandonnent Report (C _R REM 2001) shows the pipeline as abandoned in April 1971.		LADDWY, Land Records Substructure Map No. W-222 shows the pipeline as abandoned in August 1973. Pipeline Abandonment Report (C,REM 2001) shows the pipeline as abandoned in April 1971.	LACDPW, Land Records Substructure Map No. W-222 shows the pipeline alignment. Pipeline Abandonment Report (C,REM 2001) states that the pipeline was inever constructed.
	Contact				
	Product	Gasoline		Hot Oil	Butadiene
	Pipeline ID Used in Reference Materials	"8" Shell Oil, No. I Gasoline Line, the Dominguez Fuel Line and 8" Equilon	12" Shell Oil, No. 17 S.R. Residue Line and 12" Equilon	12" Shell OI, No. 15 Hot OI Line and 12" Equilon	12" shell Oil Butadiene Pipeline
	Size (inches) and Material	8° Steel	12" Steel	12' Steel	
	Owner (see notes)	Shell	Shell	she <u>ll</u>	Shell
	OSFM ID	٧.	₹ ×	₹	Not Installed
	URS ID	8	89	98	

TABLE 1
PIPELINE ASSESSMENT DATA MATRIX
(Obsember 8, 2011 Submittal)
Dominguez Channel South of Carson Street
Carson, California
(Page 5 of 8)

Note: Pipelines of Highlighted Rows are further addressed in Table 2	Notes	The replacement pipeline segment within Perry St only was constructed in June 1962.	The overall pipeline was constructed in November 1828 and Joins the original of 'Dominguez Hill Fuel Line (see URSTI) at the intersection of Perry St and Carson St. According to Pipeline Abandonment Report and to Reditate pipeline maintenance.	The overall proeline was constituted in November 2938.
Note: Pipe	References	1) MCDP W. Land Records Substructure Map No. W-222. The replacement pipeline segment V well installation work Plant for Chevron Teach Heritage only was constructed in June 1962. Site No. 41.1316) plante No. 4 (Harding ESE 2002). 1) Pipeline Abandonment Report (Perry Street Investigation, Shell Old I company) (CARBON Perron Street, Carson, Phase Environmental Site Assessment: Vince's Automotive Specialities, 1209 East Carson Street, Carson, California (PHR Environmental Consultants 1998).	The segment of pass-through 1) LACDPW, Land Records Substructure Map No. W-222. The overall pip opposite (within Perry St. 2) Shell Oil, Doninguez Hill Crude Trunk Line Drawing Y- 1338 and Joins Diply) was resploaded by the 6' 1346. Oil, Doninguez Hill Crude Trunk Line Drawing Y- 1368 and Joins Dominguez Hill Fael Line 3) Shell Oil, Abandoned Inter-Refinery Phelines, Wilmington and Carson St. 1980 against within Perry St Steek 8. Dominguez Refineries Drawings Y-S.166-4, Y-S.166-1 and Y- 1958 a	1) LACIDEW, Land Records Substructure Map No. W-222. 2) LACIDEW, Leves Side Subdish System Dominquez. (Channe), Figure 2. 3) Shell Oil, Dominguez Hill Gride Trank Line Drawing Y. For 3. 5) Shell Oil, Abandoned Inter-Refinery Pipelines, Willinington & Dominguez Refinedes, Orly Maniguez Refinedes, Orly Debinguez Refinedes, Orly Debinguez Refinedes, Orly Engled Products and Chemicals, Mobil Torrance-Pipeline Pipelines, Products and Chemicals, Mobil Torrance-Pipeline Registration, Products and Chemicals, Refined Registration, 233-74-74. 3) Air Broducts and Chemicals, Mobil Torrance-Pipeline Registration, Products and Chemicals, Mobil Torrance-Pipeline Shandonment Report (Parry Struct Investigation, 1986). 3) Physical Environmental Consolidates, 1998). California (PHR Environmental Consolidates, 1998).
	Pipeline Route	The segment of pass through pipeline (within Forty of the segment of the forty was a replacement for the forty was a replacement for the forty of the segment through the forty of the segment throwers along the segment traverses along the segment the opening of the forty of the	The segment of pass-through pipeline (within Perry 31 month) was replaced by the 6" Dominguez Hill Fuel Line segment within Perry 31 (see Usine Line) (SEGO). The overall pipeline operated between the Dominguez Hills production fields and/or arrangont locales to either hermoport locales to either bifurcated refinery complex.	The pass-through gipaline services through gipaline services or of the replaced 8" contingues all lead the replaced 8" contingues all lead the segment (URStool) at the indirection of their season before the carson is claimed along the carson is the carson is the project of carson is the carson in the carson in the carson in the carson is the carson in the carson in the carson in the carson is the carson in the carson i
(Page 3 of 8)	Pipeline Status	UACDPW, Land Records Substructure Map No. W-222 shows the pipeline as shandomed in August 1973. Pipeline Abandoment Report (C ₂ REM 2001) shows the pipeline as abandomed in April 1971.	LACDPW, Land Records Substructure Map No. W-222 shows the pipeline as abandoned in May 1962. Pipeline Abandomment Report (C ₁ REM 2001) shows the pipeline as abandoned in June 1962.	LACDPW, Linic Records Substructure Map No. W-222 shows the pipeline as a bandoned in August 1973. Pipeline Abindoment Report (C.) REM 2001] shows the pipeline as abandoned in April 1971.
	Contact			
	Product	Crude Oil	Crude Oil	O C C C C C C C C C C C C C C C C C C C
	Pipeline ID Used in Reference Materials	6° Shell oil and 6° Domisous Hill Fuel Line (Replacement pipeline segment focated within Perry St only)	6" shell oil and 6" Domigage Hill Fuel Une ("pleline segment being replaced located within Perry St only)	6' Sist Oli, 6' Dominguez Hill Cruck Line and G'Equilon
	Size (inches) and Material	6° Steel	6" Steel	P. 1. 1. 1. 1. 1. 1. 1. 1. 1. 1. 1. 1. 1.
	Owner (see notes)	Sheil	Shell	
.	OSFM ID	£	A .	4
	URS ID	80	60	10

TABLE 1
PIPELINE ASSESSMENT DATA MATRIX
(December 8, 201 Submitta)
Deminguez Channel South of Carson Street
Carson, California
(Page 4 of 6)

Table 2	stry St	thin ed by	
Note. Pipelines of Highlighted Rows are further eddressed in Table Notes	The replacement pipeline segment within Perry St only was constructed in June 1962.	The overall pipeline was constructed in Mar 1927 and and joins the original 4" Ventura Gas Line (see UISA13) at the intersection of Perry 51 and Carson 51. According to Pipeline Abandonment Report (C,REM 2001) the portion of the pipeline within Perry 54 was ossuibly abandone and resplected by a new 4" Ventura Line (see UISA11) due to conflict with potential future development and to facilitate pipeline maintenance.	The pipeline was constructed in March 1927.
. Note: Pipeli	The segment of pass-through 1) MCDPW, Land Records Substructure Map No. W-222. pipeline (within Penry St. 2) Shell Oil (vertura Porduct the Drawing Y-4023 or) My was a replacement for 3) Well Intellation Work Plan (for Furding ES 2002). segment within Perry St (see 1) Well Intellation Work Plan (for Furding ES 2002). segment within Perry St (see 1) Pipeline segment traverses 5) Phase I Environmental Ste Assessment: Vince's Alon Oil Company (CARM 2001). pipeline segment traverses 5) Phase I Environmental Ste Assessment: Vince's Automobive Specialties, 1209 East Carson, Steet, Carson, Get USSH3) at the collection of Perry St and Carson Street Carson, and the Dominguez Hills Carson St. The overall pipeline operated between the Dominguez Hills production fields and/or transport locales to either bifurcated refinery complex.	The segment of pass-through 1) LACDPW, Land Records Substructure Map No. W-222. The overal pipeline (within Perry \$1 2) Well installation why to fain for Chrown Teaco Heritage and olinist pipeline (within Perry \$1 2) Well installation why was probable the conformation (Carson St. Wishin Perry \$1 (see URSH1). Sinch O. 21.1316) Plate No. 21.1316) Plate No. 21.1316) Plate No. 21.1316) Plate No. 21.1316 Plate	1) LACDPW, Land Records Substructure Map No. W-222. 2) LACDPW, Levee Side Subdain System Dominguez (Channel, Figurez. 3) Shell Oil, Ventura Product Line Drawing Y-4023. 4) Air Products and Chemicals Mobil for Trance Pipeline Products and Chemicals Mobil for Trance Pipeline Products and Chemicals Mobil for Trance Pipeline Product Jor H, Pipeline Alignment Drawings 2137-A-113. 5) Pipeline Abandonment Report (Perry Street Investigation, Shell Oil Companyl (C,REM 2001). 6) Phase I Environmental Site Assessment Vince's Automotive Specialities, 1209 East Carson Street, Carson, California (PHR Environmental Consultants 1998).
Pipeline Route	The segment of pass-through pipeline (within Perry St on Only) was a represent for the 4' venture aspacement for the 4' venture aspacement for the 4' venture statement traverses along the eastern adde of Perry St, it then pinns the original 4" ventura Gas Line (see URS#13) at the mitresection or Perry St and Carson St. The overall pipeline operated between the Dominguez Hillis production fields and/or transport locales to either bifurcated refinery complex.	The segment of pass-through pipeline (within Perry St. only) vas replaced by the 6'' ventura Gaz Line segment within Perry St (see URSH11). The overall pipeline operated between the Dominguez Hills production fields and/or transport locales to either bifurcated refinery complex.	The pass-through pipeline starts the intersection of the replaced of ventura Gas. Line segment (URSH1) at the intersection of beary 51 and Carson 51, then crosses the Dominguez Channel and Carson 51 bridge and continues into Recreation Road. The overall pipeline operated between the Dominguez Hills production fields and/or transport locales to either transport locales to either transport locales to either bulkurcated refinery complex.
Crage 4 or 6.) Pipeline Status	LACDPW, Land Records Substructure Map No. W.222 shows the pipeline as abandoned in August 1973. Pipeline Abandonment Report (C,REM 2001) shows the pipeline as abandoned in April 1971.	Pipeline Abandonment Report (C ₂ REM 2001) shows the pipeline as abandoned in June 1962.	LACDPW, Land Records Substructure Map No. W-222 shows the pipeline as abandoned in August 1973. Pipeline Abandonment Report (C ₄ REM 2001) shows the pipeline as abandoned in April 1971
Contact			
Product	Gasoline	Gasoline	Gasoline
Pipeline ID Used in Reference Materials	6" Shell Oil and 6" Ventura Cass Line (Replacement pipeline segment located within Perry St only).	4"Ventura Gas Line (Pipeline segment being replaced located within Perry St only)	4" Shell Oll, 4" Shell Gasoline, 4"Ventura Gas Line and 4" Equilon
Size (inches) and Material	6" Steel	4" Steel	4" Steel
Owner (see notes)	- Te	Shell	skeil
OSFM ID	4	A A	¥
URSID	#	13	Ħ

TABLE I PIPELINE ASSESSMENT DATA MATRIX (December 8, 2011 Submittal)
Dominguez Channel South of Carson Street Carson, California (Page 5 of 8)

Ŋ		·		1	
Note: Pipelines of Highlighted Rows are further addressed in Table	Notes	The pipeline was constructed in May 1926 and the length of the pipeline is approximately 2.8 miles (14,784 ft).	Office of the State File Marshal thas Plans Alt American listed as the current corner. National Pipe line Mapping System has Pacific ploping System has Pacific ploping System as the operation. Work Plan for Investigation and Remediation of Perry Store Platfilm Investigation Area (Managener) Paging Investigation Area Progress Paging Investigation Area Formshy ARCOF our Corners Grude.	References to this segment of pipeline only appeared in the LACDPW, Land Records Substructure Map No. W-222 and Well installation Work Plan (for Chevron Texaco Herrigae Sife No. 21-3146) Plate No. 4 (Harding ESE 2007).	According to documents from LACEO and Shell, there applies accosed the farmation or adulty bridge and were not buried beneath the desired. And, the pipelines were abandoned no jate; then 1960 when the utility bridge was removed.
Note: Pipe	References	1) LACDPW, Land Records Substructure Map No. W-222. 2) LACDPW, Levee Side Subdain System Dominguez (Lannel, Figure 2. 3) Shell Oil, Abandoned Inter-Refinery Pipelines, Wilmington 8 Dominguez Refineries Drawings Y-5166-4, Y-5166-1 and Y- 5166-K. 4) Air Products and Chemicals, Mobil Torrance Pipeline Project, U-7, His pelline Mighment Drawings 2137-A-113. 9) Well installation Work Plan (For Chewon Teason Heritage Site No. 21-1316) Plate No. 4 (Harding ESE 2002). 6) Pipeline Abandonment Report (Perry Street Investigation, Shell Oil Company (C,REM 2001). 7) Phase I Environmental Site Assessment: Vince's Automotive Specialites, 1209 East Carson Street, Carson, California (PHR Environmental Consultants 1998).	1) JACDPW, Land Records Substructure Map No. W-222. 2) JACDPW, Levee Side. Subdrain-System Dominguez. 3) Stell Oil, Abandoned Intel-Refinery Pipelines, Wilmington & Dominguez-Refinery Pipelines, Wilmington & Dominguez-Refinery Espelines, Wilmington & Dominguez-Refinerte-DrwWngs/S156-H, /s156-H, and 1-s156-H, and 1-s16-H, and 1-s16-H, and 1-s16-H, and 1-s16-H, and	References of the segment of 1) LACDPW, land Records Substructure Map No. W-722. pipeline appears only at the 13 Well Installation Work Plan (for Chevron Texaco Heritage updeline appears only at the 21 Well Installation Work Plan (for Chevron Texaco Heritage Carson St. Carson St.	1 LVCOPW, Leves Side Subdish Speikin Down negue: Channel Figure 2. Channel Figure 2. LACCO, Domigues Channel Wilmingfor Avio To Avaion BMC, Channel Kanadour Caly Linit and Stone Receipment BMC, Channel Kanadour Caly Linit and Stone Receipment BMC and Porlise, its 31467 78 to the 328400 Shiere. 3 ALI Product and Chemicals. Mobil Torrance Probine Proline. Job Many Many Casta. 328400 Shiere. 3 ALI Product and Chemicals. Mobil Torrance Probine Proline. Job Many 2155 ALIZ. 3 Mining Color Linit and Chemicals. Mobil Torrance Probine. Job Many 2155 ALIZ. 4 Mining Color Demittan Products (Into Domining Addition Shiere). 3 Mining Color Demittan A Completion Notice for the removal of a "unith voige" Just south of Castan Street. 3 Mining Color Completion Color Street. 3 Mining Color Color Street. 3 Mining Color Completion Color Street. 4 Mining Color Street. 5 Mining Color Color Street. 5 Mining Color Color Street.
	Pipeline Route	The abandoned gasoline perult raveis within Perry 3 and Carson St, then crosses beneath the Domilyaucz Channel hear the Domilyaucz Channel hear the Indige and continues into Recreation fload. The inter-telinery pipeline operated between the Operated between the Operated between the Willmington Refinery.	The active of pipeline through the correct beneath the Committee Channel and Continues into Lauder St. The correll pipeline operated serves it Pains West Hymes to But Active at His Hymes to But Active at Hymes to But Acti	References of the segment of pipeline appears only at the intersection of Perry St and Carson St.	The abandoned pipulines transies in north-outh meeting. The populines critically the pipulines critically (the populines critically in the southern beautiful professed or the channel in the southern populines or the channel in the southern professed or the channel in the pipulines continues into the
(Page 5 of 8)	Pipeline Status	LACDPW, Land Records Substructure Map No. W-222 shows the pipeline as abandoned in August 1973. Pipeline Abandonment Report (C ₄ REM 2001) shows the pipeline as abandoned in April 1971.	Per Office, pictre Sine Fire Marshal, Lakewood Office, the pipeline is active.	LACIDWI, Land Records substructure Map No. W-Z22 shows the pipeline as abandoned in July 1960. Well installation Work Plan (For Chewron Toxaco Heritage Site No. 21-1316) Plate No. 4 (Harding ESE 2002) shows the pipeline as abandoned.	The first listed references show they pigalines as abindoned. The vertous references also show the Section of pipelities crossing the Dominguez. Channel as having been removed and dispose.
	Contact		19th Authoro		
	Product	Gasoline	A Country of the Coun		
	Pipeline ID Used in Reference Materials	10" shell Oil, the No. 2 Domingst Hils Fuel Line or The Nor-Mark Hild Saoline Line and 10" Equilon	16" Four Comers Crude Oil, Pipeline 33 and 16" ARCO	6" Shell Oil	4. & G. Shellon
	Size (inches) and Material	10° Steel		. đ	4' and 6' a
	Owner (see notes)	Shell	Plains All American Pipeline	Shell	Shell
	OSFM ID	¥	100		2
	URS ID	77	5	16	11)

• .

TABLE 1
PIPELINE ASSESSMENT DATA MATRIX
(December 8, 2011 Submitta)
Dominguez Channel South of Carson Street
Carson, California
(Page 6 of 8).

	#	And Continues of an Anna Property of the Prope	Transference to the control of the c		
	- Februare	The first property of the control of	The profess transition of the control of the contro	Control of the state and an account of the state of the s	The product parties of the control o
	Figure Acordin	The properties of the control of the	The product terminates as a contraction of the cont		The population of the control of the
· (0 10 0 25 u.)	Highlin Suba	And the control of th			Figure in a control of the first of the first interest to the control of the solid of the control of the contro
	ţi.		There exists the control of the cont	Comparison of the comparison o	
	- Production	W. T.	*	14 72 15	The control of the co
	Figure Chair Minns Minit	government at the second	To the second se	The state of the s	Account to the second
	The Parket	3	6.	5	
				1	z
-	Į.	1	CH.	THE CONTRACTOR OF THE CONTRACT	
	#	2	#	# 1	ā.

TABLE 1
PIPELINE ASSESSMENT DATA MATRIX
(December 8, 2011 Submittal)
Daminguez Channal South of Carson Street
Garson, California
(Page 7 of 8)

	- Herbert	The property of the party of th	The Control of the Co		
	Merkuman	Control of School of the State	The principle of the company of the	Martine of Charles II is because Appendix to the Appendix Library Control of Charles II is the Appendix Cont	The state of the s
		The control of the co			
***************************************	Pipulina Sathus	The control of the co	Name of Free in Visit of St. Co. Co. Co. Co. Co. Co. Co. Co. Co. Co	Notice that the property of the property of the board of the property of the p	The party of the second
	Centeri	The state of the s	the first state of the state of	The first part of the first pa	
,	Ander	Commission of the commission o		Particed to Orientricky	
		And the second s	The control of the co	(18) (Lip System to 18) System of the College of the Research of the College of t	
				4 E	
		Personal Communication of the		b	
		TO STATE OF THE ST	* *	¥.	

TABLE I
PIPELINE ASSESSMENT DATA MATRIX
(December 8, 2011 Submittal)
Dominguez Channel South of Carson Street
Carson, California
(Page 8 of 8)

Note: Pipelines of Highlighted Rows are further addressed in Table 2	Notes	BP Petition (BP2013) states that The R-266 is a degradion from the old Wook Western oil and GaS) mass (mays no longer produced). The The designation stood for Athantic Richfield The Table Western to two Richfieldines, and Soil and a 100 mil this case it is referring to oil uned a 100 mil this case it is referring to oil uned a 100 mil this case it is referring to oil. Uned a 100 ft line 6 And and work to see the Control Control Control Configured Lawrent. Line 14 is now BP's pipeline Line 6 was oid to Plan's All American in approximately 1998. BP Petition (IBP2011) States that The abandoned portion of Line 6 mass and order the Control Configured Lawrents Rable to 8 a revorte of the line caused by improvement made to be found control Control Committee 2 channel Rights of Wasy?	BP Petition (BP 2011) discussed pipeline 2.11 (UKS 1823), however the abandoned segment of this pipeline was not identified.	
	References	The abandoned segment of 1) LACDPW, land Records Substructure Map No. W-222. pipeline was nullin the opining and while the polining and while the opining and community of the polining season and the properties of the properties	1) LACOPW, Land Records Substructure Map No. W-222. 2) LACOPW, Leves Side Subdain System Dominguez (Lamne J. Figure 2. 3) Air Products and Chemicals, Mobil Torrance Pipeline Project, LOT H. preplier Milloment Drawing 2137-A-113. 4) Western Oil & Gas Association, Long Beach - Wilmington Harbor Area Oil Handling Facility Map. 5) BP Petition 13257 Order Regarding Dominguez Channel Site [8P 2011).	1) Air Products and Chemitalis Mobil Torrance Pipeline Project, 10°14, Pipeline Aligiment Drawings 2127-A-112 and 113.
	Pipeline Route	The abandoned segment of 1) LAGPWA, to pleniew within the Doumpuger Channel was a Medical for additional products and a Medical for Medica	The abandoned segment of 1) LACDPW, La pipeline which the 2) LACDPW, La Dominguez Channel was capaced by pipeline 3) Air Product (USR373) onthe of Cason S. Project, 10°H Per Air Products and 4) Western Ol Chemicals Drawing 2137-A. Harbor Area C Bandoned and rocked by Site (BP 2011) to the intersection.	The pipeline travels in a parallel direction within the southwesterly access road of the Dominguez Channel.
Constant of the constant of th	Pipeline Status	Abandoned portion of the Pipeline Is not shown in the National Pipeline Mapping System. Research at the Office of the State file. Martial, Pipelines, alexy Division date not yeld any information regarding the abandoned portion of this pipeline that 6.5 in dainteeffeit that location. Ale Podiuta and Chemical is Drawing 2137-4-113 shows the pipeline as abandoned and relocated. BP Petition (BP 2011) in Doming DROCCO (BP) response to Greg diship (UARWQCB) states that 15 other research has discovered an old-salardoned extino of 8° Line synich crosses the Dominater channel in the same general area but was abandoned prior to 1564.	Abandoned portion of the Pipeline is not shown in the National Pipeline Mapping System. Research at the Office of the State Fire Marchal, Pipeline Safety Division did not yield any information regarding the abandoned portion of the pipeline that is 12" in diameter at that location. Air Products and Chemicals Drawing 2137-A-113 shows the pipeline as abandoned and relocated.	Air Products and Chemicals Drawings 2187-45112 and 113 show the pippline as active.
	Contact			
-	Product	Crute service	Natural Gas	H)
Pipeline ID Used in	Reference Materials	lune 6, 8' ARCO, 8" Richtleig Oll and P. 256 Oll time 8" Plebline segment within the Dominguez Charnel Oh)	12" Cheviot Hills Gas, 12" ARCO 2113 and 211 Stocker Carson Ref. (Pipeline segment within the Domingues Channel only)	APCI 10" H ₂ Pipeline
Size (inches)	and Material		12"	10.
Owner	(see notes)	a a second	d	Air Products and Chemicals
	SFM D	No.	AN .	NA
<u>.</u>	8 8 9	R .	26	7.7

SUBMITTED PIPELINE INFORMATION MATRIX Dominguez Chanad South Of Carson Street Carson, California (Page 1 of 3)

Source Traintenance records Shell stated, "Dwnere company IP. Shell stated, "Testro." Shell stated, "Testro." Shell stated, "Shell Pipeline Company IP. S	
Apel s maint	Not provided
Source S	Milke Nortley, Cirrson 2455 Redondo Ave. Long Beach, CA, 90755 [562] 559-9463
	these populies. Stapellary protection. This pipuline Matterboriney Crimany propers to the same time presented in Response 2658 Reduction Ave. Re (blommeter by Cherono Edic) and Response 2 (1902) 595-9483 (stabritisted by Carceroffillips).
No records available contact Tesoro No records available No records available No records available information up to 1907s	None
	Inactive
Not provided Not Provided None NA	None
Preduct (Hydrogen Gat [11] years] Other [tean N Dicthrinolamine (DEA), let fred Gasoline Gasoline [Gat J, Water]	Crude
Stee (Inches) and Material 10° - Carbon Steel 11° -	6 - Steel
Ownership History 1) Air Products and Chemicals 1) Shell Oil Company (1926 to circa 1974) 1) General Petroleum (Mobil) 1966-circa 1975 1) General Petroleum (Mobil) 1966-circa 1975 1) Shell Oil Company (Circa 1978 to 21/15/1980) 1) Equilou Enterpree LiC (1/15/86 to 21/15/1980) 1) General Petroleum (Mobil) 1966-circa 1975 2) 2007 - Sold to Teoro 2) 2007 - Sold to Teoro 3) Shell Oil Company (Circa 1978 to 21/15/1980) 3) Equilou Enterpree LiC (1/15/88 to 21/15/1002) 4) Equilou Enterpree LiC (1/15/88 to 21/15/1002) 4) Fquilou Enterpree LiC (1/15/88 to 21/15/1002) 4) Shell Oil Company (1976 to circa 1974) 1) Shell Oil Company (1975 to circa 1974)	1) Unical (Osiginal Owner) 2) Trace (1953-2001) 3) Cancon Phillip (1001-2008) 4) Crimon (1008 to Fracett)
Shell Shell	Crimson
All Products and AP Products and Chemicals, Chemicals, Live #1866 AP Products and Chemicals, Chemicals, Chemicals, Live #1866 Domingue: Hilk Crude Spiel Oil Products US (Shell) Product	Crimson Pipeline, LP (Crimson) (Information regarding the propine alignment was provided in an exhibit and in the Shapelites.)
2	Norwalk #1 - Dominguez Gathering
O 1980 D	447
CHAIR O 1960 O 1960	-
0 1 27 Prov. CSP 10 0 1 10 Prov. CSP 10 0 1 10 Prov. CSP 10 Prov. CSP 110 Prov. CSP 11	01,03

4/12/2012

TABLE 2 SUBMITTED PIPELINE INFORMATION MATRIX Dominguez Chanad South of Carson Street Carson, California (Page 2 of 3)

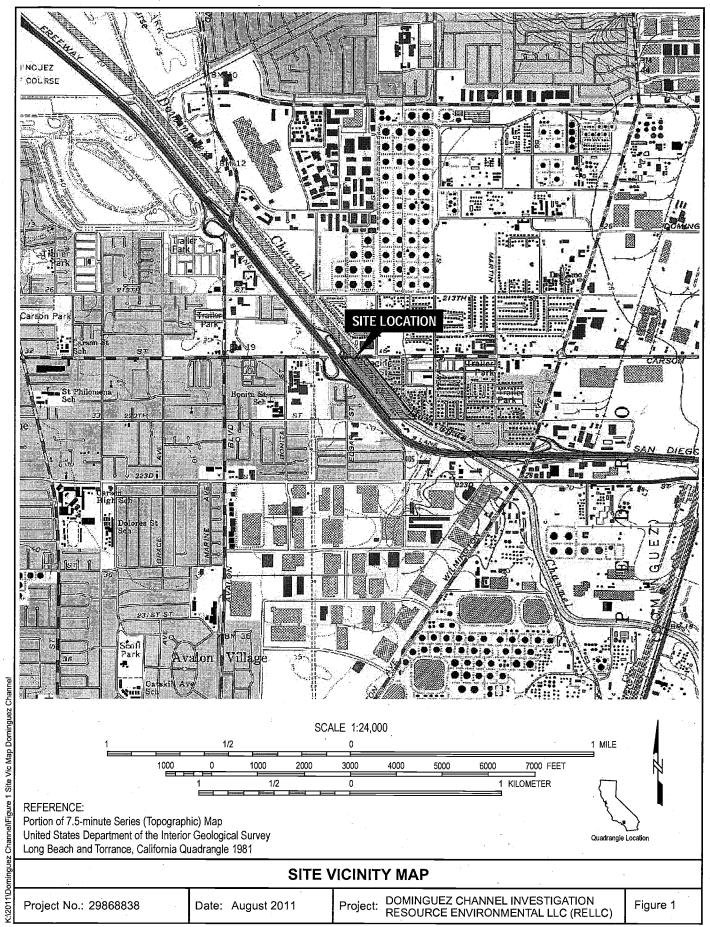
	8	883	Τ.		26 8 6 4 B
Source	Crimcon stated "Union Of Company of Caffornia drawings DAA155 and DAA154."	Glevron EMC Stated, 'Union Oil Comitory of California drawings DNA138 and DNA124.	Plains Pipeline stated Plains Pipeline Inventory Datalasse.	Mat provided	ill concisions of pipelines can be found on toe Augeles Thomas Guide, page 756 on stronger Thomas Guide, page 756 on stronger Thomas Guide, page 756 on stronger to be carroon as the Dipelines in Francis on the Page 156 on stronger to be carroon as the Opposition. On send the feethed from an ARCO database known as the OD Guerathion regarding the thistory of Information regarding the thistory of Manager Thomas Guide (Vayas records. S) Integrity Vest information is derived from biscords from project files.
Contact	Chevon EMC stated "Unknown but believed to be currently owned by Crimson"	Brian "Pete" Biggroon, Chevron EMC (923) 790-6519 pete, bergeron@bevron.com	Ngiabi Giculi, Piains All American Pjeline (SG3) 728-2024 ngicuhi@paalp.com	Ngabi Gicuhi, Plains All American Poly 2018-003 Ingicuh (@paalp.com ngicuh (@paalp.com	Doma M. Dijecco, BP (SKI) 499-2202 doma direcco@bp.com
Notes	Chevior BAC's notes started, "All information provided in to the Set of Cheviora's current search, Where indicated, Pricential survivoleges after a resonable information in browdeds on information and belief. Chevron is unable to verify information for periods beyond formation of septions and search of the periods of the periods beyond control of the periods beyond the periods beyond the periods between the perio	Chevote BIAC's toles stated, "All information provided to to the Set of Chevote's current provided after a reasonable motify and diligent search. Where indicated, the information is provided on information and belief."		Provided information Pepaline alignment from Shapeffler, provided by unclear plains All Pains Affairedts and first form the alignment wherein plains after from provious research. Persona research shown plainer occasing the Danageac Channel at north of Carson St. bridge (see URSI2), while Palins All American Peleline Shapeffler stows it as storsaing beneath the Carson St bridge (see URSI2), while Palins All American Peleline Shapeffler stows it as storsaing beneath the Carson St bridge.	Popline againment from Stageline provided by go facility than ACCOM's cability "professe intoically or Current sets activation or Current sets activation for commonies within a One-Mile activation of the sets and the Demingues Comment, for the citeropamy is the section of pipe beneath capamy in the section of pipe beneath capamy is the entity that manages emmedation activatives for the common annual capamy is the entity that manages emmedation activatives for the common annual capamy is the entity that manages emmedation activatives for the common annual capamy is the entity that manages emmedation activatives for sevietwe services from ACCOM.
Integrity Test Failures	No records indicating integrity set failures have been identified.	No records indicating integrity test failures have been identified	2	Provided information unclear. Plains All American Pipeline stated. "OGS"	The Integrity tests completed in 1983, 1990, and 1984, 1990, and 1984, 1990, and 1984, 1990, and 1984, 1984, and 1984, 1984, and 1984, 1984, and 1984, 1984, and 1984,
Pipeline Status	Cherron EMC stated, "Releved to	Instite	Active	Inactive	Active
Oxygenates	e e e e e e e e e e e e e e e e e e e	None	None	None .	2
Product	Crude (dates	Previously used for crude then wastewater (dates unknown)	Crude Oil	Crude Oil	1) Council (1900- 1994) - 1 die (1914-1999) 3) Neutral Ges (2000-Present)
Size (inches) and Material		G" - Steel	Steel	8" - Carbon Steel	Steel
S Ownership History	1) Union Oil Company of Cilifonia and its wholly owned brabeling. Union Oil Company of Cilifonia and its wholly owned brabeling to 1997) and the Company (Unitrown order to 1997) and the Company of Trocolophiling Concordnilling (1997 to 2008) and the Company of Cilifonia and Cilifon	Unced to Company of Callonia and its wholly owned obtained to the Company of Callonia Ppelite Company of Callonia Ppelite Company (United of Callonia Ppelite Company (Callonia Ppelite Company (Callonia Ppelite Company (Callonia Cass) (Careon staked. In 1869 a 2.687 ft. section of the line Unced) marged and passed to see that the Callonia Cass (Careon staked. In 1869 a 2.687 ft. section of the line Chevron Corp. and Subsequently Stell removed to the Section of the line. I became a wholly United Ulcompany of Callonia Cass and became a wholly owned subsidiary (Carlonia Careon Corporation in 2005 and became a wholly owned subsidiary).	Plaist All American Pipeline, Plaist All American I ARCOND FOR THE COST Plaist All American Pipeline, Plaist All American Pipeline, Dispersion organization organization to the Cost Plaist All American Pipeline (2006-Present) Plaiste All American Pipeline (2006-Present) Plaiste All American Pipeline (2006-Present) Plaiste All American Pipeline (2006-Present) In the Shopelites)	1) ARCO(De (7.3999) 2) Pacific Pipeline Spatem, LLC (1995-2006) 3) Plains All-westclar Pipeline (2006-Present)	1) Bredined (1) Bredined (1) 2) Checkel His peliele (1960-1981) 3) ARCO (Hard 1982-1981) 4) Fact Connect (1982-1980) 5) ARCO Pise Lite Company (1994-2000) 6) Br (2000- Freenth)
Current Owner	Gtimson	Unotal (Union Oil Company of California, dba Unotal . 2005 Unotal merged with Chevron Corp. and became a wholly owned subsidiary)	Plains All American	Plains All American	BP (Caron Logistics) Assets
Information Submitted By	Chara of Enformental Management Company (Grown of Character) (Grown of Character) pipeline dipament was provided in the hoppilite only)	Chevron EMC (Information regarding the pipeline alignment was provided in the Shapefflet and y.)		Plains All American (Information regarding the pipeline alignment was provided in an exhibit and in the Shapefiles.)	BP Pigelines (Bott) Millorines (Bott)
Owner ID	of Domingues No. 2	Gr Vastewaler Line	16")	Line OOSA	Line 2.1.
CSFM ID	Not provided	Not provided	1103	B1	Not profided
- URS ID	010	05	₹1	22	
Response	8	8	10	=	13


4/12/2012

DRAFT

TABLE 2 SURNITIED PRELINGE INFORMATION MATRIX Dominguez Channel South of Carson Street Carson, California (Page 3 of 3)

		n be found de page 764 all pipelines based on peline size, ent n ARCO ase) e historic storical	n be found Je, page 764 all pipelines el based on pedine size, ent n ARCQ axe) e historic storical	n be found be page 764 all pipelines el based on acellneste, ent n ARCO sebtoric bistoric bistoric bistorical	ond ise and sale 007 Silne vrala 12 meeting	
	Source	pp stated: 1) Locations of pipelines can be found on us, Angeles Thomas Guide, page TSA PL Construction Material of all pipelines is assumed to be carbon steel lased on age of pipelines. 2) Information to be carbon steel lased on age of pipelines. 2) Information regarding pipelines in age of pipelines. 3) Information regarding pipelines is commodity, status, and current ownership is perfected from an ARCO (operational integrity Database) (operational integrity Database) (operational integrity Database) (operational integrity Database) (informational integrity Database) (significant integrity text information belowed from Sisterial information belowed from project files.)	ips stated: I Lucations of pipelines can be found on so Amples Thomas clude, hage 76. I Construction Material of all pipelines is assumed to be carbon steel based on age of pipelines is assumed to be carbon steel based on age of pipelines. Ja I Hormston regarding pipelines is commodity, status, and current commodity, status, and current commodity, status, and current in the pipelines is derived from an ARC (Operational Height Potabase) (I) Hormston regarding pipeline historic ownership is derived from historical managing the the historic ownership is derived from historical managing the historic ownership is derived from historical managing the lateral properties of the managing of the historic ownership is derived from historical fields.	ip stated. I to cachons of pipelines can be found on to a wage's home doug, page 746. I construction Material of all pipelines is assumed to be carbon steel based on age of pipelines age of pipelines age of pipelines. I have been stated by the carbon steel based on age of pipelines age of pipelines age of pipelines. I have been stated and a state of the pipelines age of pipelines age of pipelines age of pipelines. Ommership is derived from an ARCO (operational integrity Database) (operational integrity Database) (operational integrity Database) (operational integrity Database) (special integrity Database)	ConocoPhillips stated, "Second Amendment to asset purchase and sale greenten effective \$31/2007 between ConocoPhillips plopfine Company and Crimon California Pipeline, L.P., January 26, 2012 meeting with ConocoPhillips."	NA NA
	Contact	Donis M. Discoco, BP (562) 499-2702 (66mm discoco@bp.com	Downs M. Diffecco. 8P (563) 499-2700 fedenna direcco@bp.com	Donas M. Difacto. BP (563) 499-220. Idenas drocco@bp.com	Conocophilips provide the following contact: Contact: Any Alexander Crimson 2459 Redonds Ave. Long Beach, CA 90755	Dan Gabel, Tesoro Refining & Marketing Company 1990 E. Pacific Cost Highway Wilmington, CA 9074+2911
	Notes	Pipolene applied to ACOM'S To the Action of	Pipulier alignment was depicted in AECOMY Doma M. Diffection of the control of t	Pipeline alignment was depicted in AECOM*1 Donas M. Dilbocon, BP enable The Attention of Contracts Owned (563) 499-230 Pipel or its Affiliaced Companies Within a One-Mine donas direccollap.com adale, or the inspection of Carson Street and the Domagnoz Chantel.* Suspecifies for the pipeline alignment was not provided by BP. Therefore the pipeline alignment shown is only an approximation based on AECOM*3 Atlante Richfield Company (ARC) is the earthy that manager or medition activities for 8P who in turn manager or medition activities for 8P who in turn AECOM.	Shapefles provided by Cencorbhilips. This is pletine appears to be the same line pretented in pletine appears to be the same line pretented in Septonse Of Julminted by Cirmon) and Response Of (Cherron EMC).	Shapefiles provided by Tesoro. This pipeline appears to be the same line presented in Response 03 (submitted by Shell).
	Integrity Test Fallures	Hydrotested June 1992	No data available	hydrotested July 1983	Records with Crimson	Not provided
	Pipeline Status	(Bristed, "Rights to the portion the Abandoned of the Portion the Libert State of the Portion the Libert State of the Westernia State of the State of the Portion of Charmel. It she is include the remainder of the the while he complete of the live while he semidient of the Westernia Debanded in 1594 and the Christophe Charles of the State of the Westernia Portionated in 1594 and the Christophe Charles of Entirelyte Libert On Healthington Charles of Entirelyte Libert State On Healthington Charles of Entirelyte Charles of Enti	Abandoned (89 starts). Thomboard in 1563 due to violating of Dominguez de to principal of Dominguez (Dennick.)	Abandoned Abandoned 1555 are to widermag of the Demanguez Chornel, Remainded sold to Peoffs Papelines (Fleine) in	Inactive	Active
	Oxygenates	S S S S S S S S S S S S S S S S S S S	2	NO (6	Records with Crimson	Not provided
	Product	1) Crude (1928- 1994) (1994-Present)	1) Crude Off (1928- 1963) (1963-Present)	1) Coude coll (1928–1985) 1) Abandoned (1963-Fresent)	Crude Oil	Jet Fue!
The first first first	ze (incnes) and Material	10" - carbon 11	10" - Carbon 11	67 - Carbon Steel 17	4/6" - Steel	8" - Steel
	Ownership History	1) Molway (2812-1514)	1, Michaey Equip 12-1529.	P Pan Aurenta of prior to 1938 1 Retired of C. (1928-1968) 2 Acc (1956-1979) 3 Acc (1956-1979) 4 Acc Orpeline (c. (1998-1999) 5 Acc Orpeline (c. (1998-1999) 5 Acc Orpeline (plans) [1959- Psecent, occept abandoned portion) 7] BP (2000-Present, abandoned portion)	1) installed in 1933 by Unicel 2) sold from Comport/Philips to Crimon in July 1, 2008 2) sold from Comport of California, deb Unicel. 8) Tokes merged into Philips Petroleum in 2004, and Contoo and Philips subsequently merged on August 30, 2022 to become Concophilips.	Not provided
	Current Owner	BP (US Pipelines)	Bp (LS Pipelines)	BP (US Pipelines)	Crimson	Tesoro
	laformation Submitted By	BP (Molemoleus regarding the ploteline alignment was provided in on exhibit only).	Bp (Robermation regarding the paperline nigrament was provided in an exhibit only).	Bp (flydomation regarding the physike alignment was provided in an exhibit only).	ConocoPhilips Company (ConocoPhilips) (Infarmation regarding the pipeline of grament was provided in an exhibit and in the Shopelines.)	Tesoro (Information regarding the pipeline alignment was provided in Shapefiles only.)
	Owner ID	Line JR	Une I (abs R266-1)	Line 6 (aka R266-6)	700A2-001 (Dominguez Estates Portlon of Norwalk Trunk Line)	Carson Plant Line #21
\vdash	CSFM ID	Not provided	provided	Not provided	- <u> </u>	Not provided
	URSID		2	ĸ	01, 03	61
Rotnonto	Q	E	2	51	91	11








EXHIBIT B

Basis for Naming Responsible Parties

Basis for Naming Responsible Parties Dominguez Channel Release, Carson, California Cleanup and Abatement Order No. R4-2012-0103

Responsible Party	Pipelines	Product Type	Basis for being named a Responsible Party
Chevron Corporation (Chevron)	01.03	Crude Oil	Chevron Corporation is named as a successor to Union Oil Company
	•		of California and Unocal California Pipeline Company which previously
			owned the pipeline(s).
	05	Crude Oil; Wastewater	Chevron Corporation is named as a successor to Union Oil Company
			of California and Unocal California Pipeline Company which previously
		-	owned the pipeline(s).
Phillips 66	01, 03	Crude Oil	Phillips 66 is named as a successor to Tosco, Phillips Petroleum, and
			ConocoPhillips Company which previously owned the pipeline(s).
Shell Oil Products US (Shell)	04	Gasoline	Owner of inter-refinery pipeline.
	. 50	Unknown	Owner of inter-refinery pipeline.
	.90	Hot Oil	Owner of inter-refinery pipeline.
	08, 09, 10	Crude Oil	Owner of pipeline.
	11, 12, 13, 14	Gasoline	Owner of pipelines forming a connection between Dominguez Hills
	,		production fields and/or bifurcated refinery complex.
	16	Unknown	Owner of pipeline.
	17	Unknown	Owner of pipeline.
	18	Amine	Owner of pipeline.
	19	Lean Diethanolamine (DEA);	Owner of pipeline.
		Jet Fuel	
	20	Fat Diethanolamine (DEA);	Owner of pipeline.
		Water	
BP p.l.c. (BP)	15	Crude Oil	Successor to Richfield Oil Company, Atlantic Richfield Company
			(ARCO), Four Corners Pipeline Company, and ARCO Pipeline Company,
	-		which formerly owned the pipeline.

"URS ID" refers to a sequential pipeline numbering system presented within Pipeline Assessment Update dated April 22, 2012, prepared by URS Corporation. Readers are referred to this report for additional information about each pipeline.

EXHIBIT C

Monitoring and Reporting Program

MONITORING AND REPORTING PROGRAM FOR CLEANUP AND ABATEMENT ORDER NO. R4-2013-0007

This Monitoring and Reporting Program is part of Cleanup and Abatement Order (CAO) No. R4-2013-0007. Failure to comply with this program constitutes noncompliance with the CAO and the California Water Code, which can result in the imposition of civil monetary liability. All sampling and analyses shall be by USEPA-approved methods or by other methods the Regional Board may approve for this project. The test methods chosen for detection of the constituents of concern shall be subject to review and concurrence by the California Regional Water Quality Control Board, Los Angeles Region (Regional Board).

Laboratory analytical reports to be included in technical reports shall contain a complete list of chemical constituents which are tested for and reported on by the testing laboratory. In addition, the reports shall include both the method detection limit and the practical quantification limit for the testing methods. All samples shall be analyzed within the allowable holding time for the method being used. All quality assurance/quality control (QA/QC) samples must be run on the same dates when samples were actually analyzed. Proper chain of custody procedures must be followed and a copy of the completed chain of custody form(s) shall be submitted within reports. All analyses must be performed by a California Department of Public Health accredited laboratory, unless otherwise approved by the Regional Board.

The Regional Board's *Quality Assurance Project Plan, September 2008,* can be used as a reference and guidance for project activities involving sample collection, handling, analysis and data reporting. The guidance is available on the Regional Board's web site at:

http://www.waterboards.ca.gov/rwqcb4/water_issues/programs/remediation/Board_SGV-SFVCleanupProgram_Sept2008_QAPP.pdf

GROUNDWATER MONITORING

To facilitate a groundwater monitoring program, the Dischargers shall submit a work plan for groundwater sampling and monitoring from all the existing shallow aquifer groundwater monitoring wells within the A- and B-zones. The work plan shall include proposed figures to be included in future groundwater monitoring reports.

After approval by the Regional Board Executive Officer, implement the work plan and report results in accordance with the Time Schedule.

REMEDIATION SYSTEMS

Reporting requirements shall be proposed within the required Interim Remedial Action Plan and any Remedial Action Plans. Reporting requirements will be evaluated by the Regional Board once the remediation methods are known.

MONITORING FREQUENCIES

Specifications in this monitoring program are subject to periodic revisions. Monitoring requirements may be modified or revised by the Executive Officer based on review of monitoring data submitted pursuant to this Order. Monitoring frequencies may be adjusted or parameters and locations removed or added by the Executive Officer if Site conditions indicate that the changes are necessary.

REPORTING REQUIREMENTS

- 1. The Dischargers shall report all monitoring data and information as specified herein and as may be approved in response to work plans submitted by the Dischargers.
- The Regional Board may revise these monitoring reporting requirements or make more specific monitoring reporting requirements from time-to-time, particularly after reviewing work plans for groundwater monitoring or remedial actions.

Reports that do not comply with the Regional Board's content or reporting requirements may be rejected by the Regional Board and the Dischargers shall be deemed to be in noncompliance with the Monitoring and Reporting Program.

EXHIBIT D

Time Schedule

TIME SCHEDULE CLEANUP AND ABATEMENT ORDER NO. R4-2013-0007

	Directive	Due Date
1	Submit a work plan for containment of petroleum hydrocarbons and associated wastes.	April 30, 2013
	Implement the work plan and report results in accordance with the approved work plan schedule.	To be determined
2	Submit a work plan to remove and legally dispose of petroleum hydrocarbons and associated wastes within both channel sub-drain systems.	April 30, 2013
	Implement the work plan and report results in accordance with the approved work plan schedule.	To be determined
3	Submit an Interim Remedial Action Plan (IRAP) to stop the discharge of petroleum hydrocarbons and associated wastes to the surface waters of the Dominguez Channel.	August 30, 2013
	Implement the IRAP work plan and report results in accordance with the approved work plan schedule.	To be determined
4	Develop and Update a Site Conceptual Model (SCM)	July 1, 2013 ¹ or sooner if needed to justify actions proposed in the Master Work Plan (Directive 5a)
	Provide SCM updates in future technical reports.	To be determined
5	Complete Delineation of Wastes	
5a	Submit a Master Work Plan	May 31, 2013
5b	Submit subsequent Work Plans	To be determined
	Implement the Master Work Plan and any subsequent Work Plans and report results in accordance with the approved work plan schedule.	To be determined
6	Prepare a Human Health Risk Assessment (HHRA) if requested by the Regional Board.	To be determined

¹ The Regional Board notes that a SCM was already submitted within *Supplemental Site Assessment Report*, dated April 30, 2012, prepared by URS. If the Responsible Parties all agree with this SCM, then a declaration may be submitted to the Regional Board indicating the agreement among Responsible Parties in lieu of a revised SCM. Alternatively, the July 1, 2013, due date for the SCM remains.

		Directive			Due Date
	7	Conduct Remedial Action			
	7a	Develop a comprehensive Remed	dial Action Plan (RAP)	. To b	e determined
	7b	Submit Quarterly Remediation Pr	rogress Reports	To b	e determined
	7c	Implement the RAP and report re	esults in accordance	To b	e determined
		with the approve work plan sche	dule		
	7d	Submit revisions to the RAP or ac	dditional RAP(s) if	To b	e determined
		required by the Regional Board			
	8	Conduct Groundwater Monitorin		•	
		Submit a Work Plan for groundw	ater sampling and	A	oril 2, 2013
		monitoring.			
	1	Submit an initial groundwater mo	onitoring report for	Ju	ly 31, 2013
		the January to July 2013 period			
. •		Submit periodic groundwater mo	• .	January	y 31 (each year)
		accordance with the following sc	hedule:	July 3	31 (each year)
		AND CONTRACTOR OF THE CONTRACT			
			port Due Date		
			ly 31		
		July – December Ja	nuary 31		

EXHIBIT 2





CERTIFIED MAIL

CERTIFIED MAIL

CERTIFIED MAIL

CERTIFIED MAIL

CERTIFIED MAIL

CERTIFIED MAIL

RETURN RECEIPT REQUESTED

RETURN RECEIPT REQUESTED 7011 2970 0000 0643 0817

RETURN RECEIPT REQUESTED

RETURN RECEIPT REQUESTED

RETURN RECEIPT REQUESTED

RETURN RECEIPT REQUESTED

7011 2970 0000 0643 0855

7011 2970 0000 0643 0848

7011 2970 0000 0643 0831

7011 2970 0000 0643 0824

7011 2970 0000 0643 0800

Los Angeles Regional Water Quality Control Board

June 20, 2012

Mr. Darrell Fah BP, plc; c/o Atlantic Richfield Company-BP 4 Centerpointe Drive La Palma, CA 90623

Mr. Ben Terry Chevron Environmental Management Company 6101 Bollinger Canyon Road

Ms. Adriane R. Simon
ExxonMobil Corporation c/o ExxonMobil Pipeline Company – Room 122
12851 E. 166th Street

Cerritos, CA 90703

San Ramon, CA 94583

Mr. Louis S. Mosconi Phillips 66 3900 Kilroy Airport Way, Suite 210 Long Beach, CA 90806

Mr. Ngiabi Glcuhi Plains All American Pipeline, L.P. 5900 Cherry Avenue Long Beach, CA 90805

Mr. Eugene Freed Environmental Services Shell Oil Products US 20945 S. Wilmington Avenue Carson, CA 90810

SUBJECT:

DRAFT CLEANUP AND ABATEMENT ORDER NO. R4-2012-0103 PURSUANT TO CALIFORNIA WATER CODE SECTION 13304

SITE/CASE:

DOMINGUEZ CHANNEL, SOUTH OF CARSON STREET CARSON, CALIFORNIA (SCP NO. 1264; FILE NO. 11-184)

Dear Mr. Fah, Mr. Terry, Ms. Simon, Mr. Mosconi, Mr. Gicuhi, and Mr. Freed:

The California Regional Water Quality Control Board, Los Angeles Region (Regional Board) is the public agency with primary responsibility for the protection of ground and surface water quality for all beneficial

MARIA MEHRANIAN, CHAIR | SAMUEL UNGER, EXECUTIVE OFFICER

uses within major portions of Los Angeles County and Ventura County, including the area referred to as the Dominguez Channel, in the vicinity of Carson Street in Carson, California (referred herein as the Site). Regional Board staff recently performed an evaluation of environmental conditions at the Site and identified areas requiring additional delineation and remediation. In accordance with the Regional Board's responsibilities for the protection of water quality and beneficial uses, enclosed is draft Cleanup and Abatement Order No. R4-2012-0103 (Draft CAO), directing you to assess, monitor, cleanup, and abate the effects of wastes discharged to the soil, groundwater, and surface water at and near the Dominguez Channel (south of Carson Street) in Carson, California. This Draft CAO is prepared pursuant to sections 13267 and 13304 of the California Water Code.

You are hereby invited to submit written comments and/or evidence regarding this Draft CAO. Written submissions pertaining to this Draft CAO must be received by Regional Board staff no later than 5:00 p.m. on July 17, 2012. Thereafter, staff will prepare a response to comments, recommend appropriate modifications to the Draft CAO, and submit the materials to the Executive Officer of this Regional Board for consideration. Oral hearings are rarely convened to consider CAOs. Therefore, please ensure that all evidence and comments that you wish staff and/or the Executive Officer to consider are included in your timely submittal.

Should you have any questions, please contact Mr. Greg Bishop at (213) 576-6727 or gbishop@waterboards.ca.gov.

Sincerely,

Paula Rasmussen

Assistant Executive Officer

cc: (via e-mail)

Mr. Larry Alexander, Crimson Pipeline, L.P.

Ms. Mary Jo Anzia, AECOM

Mr. Lalo Bakhoum, South Coast Air Quality Management District

Mr. Hector Bordas, Los Angeles County Department of Public Works/Flood Control District

Mr. Edward Boyes, California Dept. of Fish and Game

Mr. Jason Clark, Air Products and Chemicals, Inc.

Mr. Christian Corbo, California Dept. of Fish and Game

Ms. Adriana Crasnean, Cal Fire

Ms. Donna DiRocco, BP Pipelines

Mr. Matthew Dunne, Exxon-Mobil Corporation

Ms. Patricia Elkins, City of Carson

Mr. John Englehardt, Resource Environmental, LLC

Mr. Mark Fahan, Holguin, Fahan & Associates, Inc.

Mr. Dan Fischman, Phillips 66

Mr. Daniel Gabel, Tesoro Refining and Marketing Company

Ms. Amy Gaylord, Pillsbury Winthrop Shaw Pittman LLP

Mr. Julio Gonzalez, City of Carson

Mr. Bob Gorham, Cal Fire

Mr. Marc Greenberg, Keesal, Young & Logan

Mr. John Hawkinson, Carson Estate Companies

Mr. Gary Hildebrand, Los Angeles County Department of Public Works/Flood Control District

Mr. Corey Kong, California Dept. of Fish and Game

Mr. Joe Liles, URS Corporation

Mr. Todd Littleworth, Chevron Corporation, Chevron Law Group

Mr. Chuck MacDonald, Cal Fire

Mr. Sean Moe, California Dept. of Fish and Game

Mr. George Phair, Resource Environmental, LLC

Mr. Martin Powell, USEPA

Mr. Ron Prowell, Prowell Family Trust

Mr. David Randall, URS Corporation - North Carolina

Mr. Ian Robb, Chevron Environmental Management Company

Mr. Rob Speer, Chevron Environmental Management Company

Mr. Robert Stechmann, Stechmann Geoscience, Inc.

Mr. Fred Stroud, USEPA

Ms. Michelle Tsiebos, Los Angeles County Department of Environmental Health

Mr. Greg Vogelpohl, Resource Environmental, LLC

Ms. Diane Wachi, City of Carson

Mr. Barry White, City of Carson

Mr. Jerome Zimmerle, URS Corporation

STATE OF CALIFORNIA REGIONAL WATER QUALITY CONTROL BOARD LOS ANGELES REGION

CLEANUP AND ABATEMENT ORDER NO. <u>R4-2012-0103</u> REQUIRING

BP P.L.C.;

CHEVRON ENVIRONMENTAL MANAGEMENT COMPANY;
EXXONMOBIL CORPORATION;
PHILLIPS 66;
PLAINS ALL AMERICAN PIPELINE, L.P.; AND
SHELL OIL PRODUCTS US

TO ASSESS, CLEANUP, AND ABATE
WASTE DISCHARGED TO WATERS OF THE STATE
PURSUANT TO CALIFORNIA WATER CODE SECTIONS 13267 AND 13304

AT THE DOMINGUEZ CHANNEL CARSON, CALIFORNIA

(CASE NO. 1264; FILE NO. 11-184)

This Cleanup and Abatement Order No. <u>R4-2012-0103</u> (Order) is issued to BP p.l.c.; Chevron Environmental Management Company; ExxonMobil Corporation; Phillips 66; Plains All American Pipeline, L.P.; and Shell Oil Products US (hereinafter, the "Dischargers") based on provisions of California Water Code sections 13304 and 13267, which authorizes the Regional Water Quality Control Board, Los Angeles Region (Regional Board) to issue a Cleanup and Abatement Order and require the submittal of technical and monitoring reports.

This Order requires the Dischargers to cleanup waste and abate the effects of the discharges of waste, specifically petroleum hydrocarbons, to the Dominguez Channel and observed within the sub-drain pipe system located in the Dominguez Channel levees (hereinafter, the "Site") located southeast of East Carson Street in Carson, California and of petroleum hydrocarbons within groundwater near the Site.

The Regional Board herein finds:

BACKGROUND

- Location: Petroleum hydrocarbons have discharged since at least January 2011, and continue
 to discharge, into a segment of the Dominguez Channel in Carson, California, approximately
 400 feet south of East Carson Street, east of Recreation Road (that is adjacent to the former
 Go Kart World business at 21830 Recreation Road), and west of the former Active RV business
 (located at 1152 East Carson Street). The Site location is depicted on Figure 1 within Exhibit A.
- 2. **Dischargers:** BP p.l.c.; Chevron Environmental Management Company; ExxonMobil Corporation; Phillips 66; Plains All American Pipeline, L.P., and Shell Oil Products US

[hereinafter collectively called Dischargers or individually called Discharger] are Responsible Parties (RPs) based upon their operation of petroleum pipelines in the vicinity of the Site.

As detailed in this Order, the Dischargers have caused or permitted waste to be discharged or deposited where it is, or probably will be, discharged into the waters of the State which creates, or threatens to create, a condition of pollution or nuisance.

3. **Groundwater Basin:** The Site is located on the Torrance Plain of the West Coast Groundwater Basin (Basin), in the southwestern part of the Coastal Plain of Los Angeles County. Beneath the Site, the first encountered groundwater is at approximately 5 feet below ground surface (bgs). As described in the Basin Plan, the Basin is underlain by a series of aquifers, the deeper of which are used for drinking water production. These aquifers are with increasing depth, the Gage aquifer, Lynwood aquifer, and Silverado aquifer.

As set forth in the *Water Quality Control Plan* for the Los Angeles Region (Basin Plan), which was adopted on June 13, 1994, the Regional Board has designated beneficial uses for groundwater, which include municipal, industrial, process, and agricultural supply uses in the Site area, and has established water quality objectives for the protection of these beneficial uses.

- 4. **Surface Water Basin:** This Site is located in the Dominguez Channel, which is a surface water of the state and of the United States that flows to the Port of Los Angeles and the Pacific Ocean. The designated beneficial uses of the Dominguez Channel as set forth in the Basin Plan include contact and non-contact recreation and estuarine, marine, wildlife, and rare and endangered species habitat.
- 5. Site Description: The Site is a section of the Dominguez Channel, approximately 400 feet south of the Carson Street bridge in Carson, California, and the surrounding area where discharges of petroleum hydrocarbons in the subsurface have occurred. The constituents found include light non-aqueous phase liquid (LNAPL) petroleum and dissolved phase petroleum which appear to have originated from petroleum pipelines in the vicinity of the Dominguez Channel.
- 6. Activities and Chemical Usage: The LNAPL petroleum hydrocarbons discharging at the Dominguez Channel have been characterized as a mixture of (1) a refinery intermediate (partially-refined petroleum product) in the naptha range and (2) crude oil, with crude oil representing less than 5 percent in the least weathered samples (URS Corporation, 2012). Based upon its composition, the discharging LNAPL product appears to originate from one or more petroleum pipelines. Twenty-seven (27) pipelines have been identified in the vicinity of the Dominguez Channel. A summary of the ownership and operational history of these pipelines is presented within Pipeline Assessment Update¹ by URS Corporation (2012); a copy of this report is included as Exhibit A.

The pipeline-related activities associated with each Discharger are summarized as follows.

¹ Pipeline Assessment Update uses a numbering system ("URS ID") sequentially from 1 to 27 to identify each identified pipeline. This Cleanup and Abatement Order references pipelines using the "URS ID" number defined in the Pipeline Assessment Update report.

BP p.l.c.

BP p.l.c. (BP) and/or its predecessor companies own(ed) and operate(d) pipelines in the vicinity of the Site. These pipelines and their contents are identified in Exhibit B. BP's pipelines reportedly transported crude oil. Crude oil has been identified at the Site.

Chevron Environmental Management Company

Chevron Environmental Management Company's (CEMC's) predecessor companies owned and operated pipelines in the vicinity of the Site. These pipelines and their contents are identified in Exhibit B. CEMC's pipelines reportedly transported crude oil and wastewater. Crude oil has been identified at the Site.

ExxonMobil Corporation

ExxonMobil Corporation's (ExxonMobil's) predecessor companies owned and operated pipelines in the vicinity of the Site. These pipelines and their contents are identified in Exhibit B

Phillips 66

Phillips 66's predecessor companies owned and operated pipelines in the vicinity of the Site. These pipelines and their contents are identified in Exhibit B. Phillips 66's pipelines reportedly transported crude oil. Crude oil has been identified at the Site.

Plains All American Pipeline, L.P.

Plains All American Pipeline, L.P. (Plains) and its subsidiary company own(ed) and operate(d) pipelines in the vicinity of the Site. These pipelines and their contents are identified in Exhibit B. Plains' pipelines reportedly transported crude oil. Crude oil has been identified at the Site.

Shell Oil Products US

Shell Oil Company operated a refinery that consisted of two properties: a Wilmington Unit to the south and a Dominguez Unit to the north (see Exhibit C). These units were approximately 3 miles apart and were connected by multiple corridors containing pipelines that transported every type of hydrocarbon produced or used at its refinery through these pipelines, including diesel fuel, refinery intermediates (or slops), and leaded and unleaded gasoline (Bright and Brown, 2010, p. 11). These pipelines extend through the Watson Industrial Center South (WICS) south of the Site and near the Site. The refinery intermediates transported within some of these lines would likely have included the naptha-range LNAPL detected at the Site.

Shell Oil Products US (Shell) and its predecessor company's own(ed) and operate(d) pipelines in the vicinity of the Site. These pipelines and their contents are identified in Exhibit B. In addition to the suspected naptha-range LNAPL, Shell's pipelines reportedly transported

gasoline, crude oil, hot oil, amine, diethanolamine (DEA), and water. Naptha-range refinery intermediates and crude oil have been identified at the Site.

EVIDENCE OF DISCHARGES OF WASTE AND BASIS FOR ORDER

7. Waste Discharges: Since January 2011, LNAPL has been appearing within the Dominguez Channel in Carson, California, approximately 400 feet south of East Carson Street. The LNAPL has been observed (1) entering into channel waters from sediments within the bottom of the channel and (2) within horizontal, perforated sub-drain pipe systems installed within both the west and east channel levees. The LNAPL within the sub-drain pipe systems has been observed discharging into the channel waters. The discharges occur primarily during low tides.

Samples of petroleum hydrocarbons entering channel waters from sediments below the bottom of the Dominguez Channel and from groundwater monitoring wells near the Dominguez Channel have been determined to contain primarily naptha-range hydrocarbons, with smaller fractions of crude oil (less than 5%). LNAPL has been observed within discharges from the bottom of the Dominguez Channel, in discharges from levee subdrains to the Dominguez Channel, and in groundwater monitoring wells adjacent to the Dominguez Channel.

- 8. Source Elimination and Remediation Status: LNAPL removal from subdrains within the levees of the Dominguez Channel has been occurring on an interim basis. LNAPL removal has also been occurring from one groundwater monitoring well located within the western levee of the Dominguez Channel. The combination of these efforts has been preventing additional LNAPL discharge to the surface of the Dominguez Channel; however, a more permanent and thorough recovery effort is needed to extract additional LNAPL to permanently eliminate the discharge. In addition, absorbent booms are installed across the Dominguez Channel to intercept any LNAPL discharges to the Dominguez Channel should they resume. These activities were previously performed by the Los Angeles County Flood Control District, which owns and operates the Dominguez Channel. They are now performed by Resource Environmental, LLC (RELLC).
- 9. Summary of Findings from Subsurface Investigations: Technical reports submitted by the Prowell Family Trust (Stechmann Geoscience, Inc., 2011), Tesoro Refining and Marketing Company (Orion Environmental, Inc., 2011), BP Pipelines (AECOM Environment, 2011), and RELLC (URS Corporation, 2011; URS Corporation, 2012) indicate the following subsurface conditions:
 - a. Three separate water-bearing zones have been encountered in the shallow subsurface near the Site during project investigations:

Zone	Top Depth (feet bgs)	Thickness (feet)	Composition	Flow Direction
A-Zone	0	35	Clays and silts with trace fine-	Toward channel
	:		grained sand	(northeast or southwest)
B-Zone	35	15	Silty fine sands and silts with	South
	•		some interbedded clays	
C-Zone	70	Unknown	Silty sands	Northwest

bgs – below the ground surface

Depths and thicknesses are approximate and generalized.

Between the C-Zone and the B-Zone, from approximately 50 to 70 feet bgs are interbedded sands, silts, and clays. Based upon flow directions, the A-Zone and B-Zone appear to by hydraulically connected to the Dominguez Channel. Of these zones, the B-Zone is the most laterally continuous and, therefore, appears to have the highest potential for fluid migration directly affecting the Dominguez Channel. All three of these zones are present within the Bellflower aquitard.

- b. The bed of the Dominguez Channel is constructed with a 5-foot-thick engineered clay layer that is believed to be native soil that was excavated, replaced, and compacted when the Dominguez Channel was deepened. The silty fine sands of the B-Zone are present beneath the clay layer.
- c. The LNAPL seeping into the Dominguez Channel is comprised primarily of intermediate hydrocarbon compounds predominantly in the naptha-range (with less than 5% crude oil mixed in), suggesting that the LNAPL observed is an intermediate blending stock used in the refining process with a small fraction of crude oil.
- d. Detections of gasoline constituents, including di-isopropyl ether (DIPE), have been detected in the B-Zone wells, with relatively lower and less-frequent DIPE concentrations detected in the A- and C-Zone wells. DIPE was detected in groundwater at concentrations up to 1,400 μg/L.
- 10. Regulatory Status: Under orders from the Regional Board, site investigation work has been performed by the Prowell Family Trust, Tesoro Refining and Marketing Company, BP Pipelines, and Resource Environmental, LLC (RELLC). RELLC is serving as an agent for both Chevron Corporation and Shell Oil Products US. Chevron Corporation was representing itself and ConocoPhillips Company (now Phillips 66); therefore, by extension through Chevron Corporation, RELLC has also been representing Phillips 66. Crimson Pipeline, L.P., was also issued an order from this Regional Board to perform work; to date Crimson Pipeline, L.P., has not complied with any of the requirements to perform site investigation work.
- 11. Rationale for Naming Responsible Parties: In addition to the refinery intermediate and crude oil petroleum products documented to have been transported through the Responsible Partys' pipelines, the Regional Board recognizes that pipeline operations at the Site date back at least 100 years, to 1912. Given the century-long pipeline activities at the Site, it is likely that materials transported through the pipelines at and near the Site may have changed over time and that records of such changes and the use of certain products may not exist. Therefore,

the Regional Board considers all liquid petroleum pipelines at and near the Site, even those without documented products compatible with the naptha-range and crude oil materials detected, to be suspected discharge points.

12. **Sources of Information**: The sources for the evidence summarized herein include but are not limited to: reports and other documentation in Regional Board files; telephone calls and email communication with Responsible Parties, their attorneys and consultants; and Site visits.

AUTHORITY – LEGAL REQUIREMENTS

13. Section 13304(a) of the California Water Code provides that:

"Any person who has discharged or discharges waste into the waters of this state in violation of any waste discharge requirement or other order or prohibition issued by a regional board or the state board, or who has caused or permitted, causes or permits, or threatens to cause or permit any waste to be discharged or deposited where it is, or probably will be, discharged into the waters of the state and creates, or threatens to create, a condition of pollution or nuisance, shall upon order of the regional board clean up the waste or abate the effects of the waste, or, in the case of threatened pollution or nuisance, take other necessary remedial action, including but not limited to, overseeing cleanup and abatement efforts. A cleanup and abatement order issued by the state board or a regional board may require the provision of, or payment for, uninterrupted replacement water service, which may include wellhead treatment, to each affected public water supplier or private well owner. Upon failure of any person to comply with the cleanup or abatement order, the Attorney General, at the request of the board, shall petition the superior court for that county for the issuance of an injunction requiring the person to comply with the order. In the suit, the court shall have jurisdiction to grant a prohibitory or mandatory injunction, either preliminary or permanent, as the facts may warrant."

- 14. Section 13304(c)(1) of the California Water Code provides that:
 - ". . . the person or persons who discharged the waste, discharges the waste, or threatened to cause or permit the discharge of the waste within the meaning of subdivision (a), are liable to that government agency to the extent of the reasonable costs actually incurred in cleaning up the waste, abating the effects of the waste, supervising cleanup or abatement activities, or taking other remedial actions. ."
- 15. Section 13267(b)(1) of the California Water Code provides that:

"In conducting an investigation specified in subdivision (a), the regional board may require that any person who has discharged, discharges, or is suspected of having discharged or discharging, or who proposes to discharge waste within its region, or any citizen or domiciliary, or political agency or entity of this state who has discharged, discharges, or is suspected of having discharged or discharging, or who proposes to discharge, waste outside of its region that could affect the quality of waters within its

region shall furnish, under penalty of perjury, technical or monitoring program reports which the regional board requires. The burden, including costs, of these reports shall bear a reasonable relationship to the need for the report and the benefits to be obtained from the reports. In requiring those reports, the regional board shall provide the person with a written explanation with regard to the need for the reports, and shall identify the evidence that supports requiring that person to provide the reports."

16. The State Water Resources Control Board (hereafter State Water Board) has adopted Resolution No. 92-49, *Policies and Procedures for Investigation and Cleanup and Abatement of Discharges Under Water Code Section 13304*. This Policy sets forth the policies and procedures to be used during an investigation or cleanup of a polluted site and requires that cleanup levels be consistent with State Board Resolution 68-16, the *Statement of Policy With Respect to Maintaining High Quality of Waters in California*. Resolution 92-49 and the Basin Plan establish the cleanup levels to be achieved. Resolution 92-49 requires the waste to be cleaned up to background, or if that is not reasonable, to an alternative level that is the most stringent level that is economically and technologically feasible in accordance with Title 23, California Code of Regulations (CCR) Section 2550.4. Any alternative cleanup level to background must (1) be consistent with the maximum benefit to the people of the state; (2) not unreasonably affect present and anticipated beneficial use of such water; and (3) not result in water quality less than that prescribed in the Basin Plan and applicable Water Quality Control Plans and Policies of the State Water Board.

DISCHARGER LIABILITY

17. The constituents found at the Site as described in Findings 7 and 9 constitute "waste" as defined in Water Code section 13050(d). The Basin Plan states that "Waters shall not contain oils, greases, waxes or other materials in concentrations that result in a visible film or coating on the surface of the water or on objects in the water, that cause nuisance, or that otherwise affect beneficial uses". The discharge of petroleum hydrocarbons has caused a visible film or coating on the surface of the water and has resulted in the presence of odors. The discharge of waste has resulted in pollution, as defined in Water Code section 13050(l). The presence of petroleum hydrocarbons in the Dominguez Channel exceeds Water Quality Objectives for Inland Surface Waters in the Basin Plan, including the water quality objective for oil and grease. The concentration of waste constituents in soil and groundwater exceed water quality objectives contained in the Basin Plan, including maximum contaminant levels (MCLs). The presence of petroleum hydrocarbons is harmful to aquatic life and human health, resulting in impacts to the designated beneficial uses and pollution.

Multiple residents and other individuals in the vicinity of the Dominguez Channel have observed odors and other impacts due to the discharge of waste; therefore, the discharge to the Dominguez Channel is a nuisance. The presence of waste at the Site constitutes a "nuisance" as defined in Water Code section 13050(m). The waste is present at concentrations and locations that "is injurious to health, or is indecent, or offensive to the senses, or an obstruction to the free use of property, so as to interfere with the comfortable enjoyment of life or property . . . and [affects at the same time an entire community or

File No. 11-184

neighborhood, or any considerable number of persons, although the extent of the annoyance or damage inflicted upon individuals may be unequal."

18. Pollution of Waters of the State: As described in Findings of this Order, the Discharger is subject to an order pursuant to Water Code section 13304 because the Discharger has caused or permitted waste to be discharged or deposited where it has discharged to waters of the state and has created, and continues to threaten to create, a condition of pollution or nuisance. The condition of pollution is a priority violation and issuance or adoption of a cleanup or abatement order pursuant to Water Code Section 13304 is appropriate and consistent with policies of the Regional Board.

As described in Findings in this Order, the Dischargers are subject to an order pursuant to Water Code section 13267 to submit technical reports because existing data and information about the Site indicate that waste has been discharged, is discharging, or is suspected of discharging, at the Site. The technical reports required by this Order are necessary to assure compliance with Section 13304 of the Water Code and State Water Board Resolution 92-49, including to adequately investigate and cleanup the Site to protect the beneficial uses of waters of the state, to protect against nuisance, and to protect human health and the environment.

As described in this Order and the record of the Regional Board, the Discharger owned and/or operated pipelines in a manner that resulted in the discharges of waste to the Dominguez Channel and in nearby groundwater.

- 19. Due to the activities described in this Order, the Dischargers have caused or permitted wastes, including naptha-range petroleum hydrocarbons, crude oil, and other hydrocarbons, to be discharged or deposited where the wastes are, or probably will be discharged into the waters of the State which creates a condition of pollution or nuisance. The Dischargers have caused or permitted naptha-range petroleum hydrocarbons, crude oil, and other hydrocarbons, to be discharged or deposited where the wastes are or probably will pose a potential human health threat to occupants of the building onsite through direct contact exposure to contaminated soil and/or groundwater or through vapor intrusion into indoor air. The Dischargers, as the current owners and/or operators or former owners and/or operators of facilities at and near the Site, are responsible for complying with this Order.
- 20. This Order requires investigation and cleanup of the site in compliance with the Water Code, the applicable Basin Plan, State Water Board Resolution 92-49, and other applicable plans, policies, and regulations.
- 21. The Regional Board is declining to name additional potentially responsible parties (PRPs) for the Site in this Order at this time. Substantial evidence indicates that the Dischargers caused or permitted waste to be discharged into waters of the state and is therefore appropriately named as a responsible party in this Order. The Regional Board will continue to investigate whether additional PRPs caused or permitted the discharge of waste at the Site and whether these or other persons should be named as additional responsible parties to this Order. The Regional Board may amend this Order or issue a separate order or orders in the future as a result of this investigation and as more information becomes available.

Although investigation concerning additional PRPs is ongoing, the Regional Board desires to issue this Order as waiting will only delay remediation of the Site.

22. **Need for Technical Reports:** This Order requires the submittal of technical or monitoring reports pursuant to Water Code section 13267². The Dischargers are required to submit the reports because, as described in the Findings in this Order, the Dischargers are responsible for the discharge of waste that has caused, or threatens to cause, pollution and nuisance. The reports are necessary to evaluate the extent of the impacts on water quality and public health and to determine the scope of the remedy.

CONCLUSION

- 23. Issuance of this Order is taken for the protection of the environment and as such is exempt from provisions of the California Environmental Quality Act (CEQA) (Pubic Resources Code section 21000 et seq.) in accordance with California Code of Regulations, title 14, sections 15061(b)(3), 15306, 15307, 15308, and 15321. This Order generally requires the Dischargers to submit plans for approval prior to implementation of cleanup activities at the Site. Mere submittal of plans is exempt from CEQA as submittal will not cause a direct or indirect physical change in the environment and/or is an activity that cannot possibly have a significant effect on the environment. CEQA review at this time would be premature and speculative, as there is simply not enough information concerning the Discharger's proposed remedial activities and possible associated environmental impacts. If the Regional Board determines that implementation of any plan required by this Order will have a significant effect on the environment, the Regional Board will conduct the necessary and appropriate environmental review prior to Executive Officer approval of the applicable plan.
- 24. Pursuant to Water Code section 13304, the Regional Board may seek reimbursement for all reasonable costs to oversee cleanup of such waste, abatement of the effects thereof, or other remedial action.
- 25. Any person aggrieved by this action of the Regional Board may petition the State Water Resources Control Board (State Water Board) to review the action in accordance with Water Code section 13320 and California Code of Regulations, title 23, sections 2050 and following. The State Water Board must receive the petition by 5:00 p.m., 30 days after the date of this Order, except that if the thirtieth day following the date of this Order falls on a Saturday, Sunday, or state holiday, the petition must be received by the State Water Board by 5:00 p.m. on the next business day. Copies of the law and regulations applicable to filing petitions may be found on the Internet at:

http://www.waterboards.ca.gov/public_notices/petitions/water_quality

or will be provided upon request.

² Water Code section 13267 authorized the Regional Board to require any person who has discharged, discharges, or is suspect of having discharged or discharging, waste to submit technical or monitoring program reports.

This Order is issued by the Executive Officer pursuant to authority delegated by the Regional Board. The Discharger may seek reconsideration by the Regional Board. Note, however, that if the Discharger fails to file a petition within 30 days, in accordance with the State Water Board regulations, the Discharger will lose its right to review of this Order by the State Water Board.

REQUIRED ACTIONS

THEREFORE, IT IS HEREBY ORDERED, pursuant to California Water Code sections 13304 and 13267, that the Dischargers shall cleanup the waste and abate the effects of the discharge of waste forthwith discharging at, from, and associated with the Site. "Forthwith" means as soon as reasonably possible but in any event no later than the compliance dates presented in the following sections. More specifically, the Dischargers shall:

 Submit a work plan for the containment of petroleum hydrocarbons and associated wastes discharging into the Dominguez Channel³. The work plan shall provide a description of petroleum hydrocarbon containment activities at the channel surface. The work plan shall propose a schedule for submitting status reports on the operation of the containment systems to the Regional Board.

After approval by the Regional Board Executive Officer, implement the work plan and report results in accordance with the approved work plan schedule.

- 2. Submit a work plan to remove and legally dispose of petroleum hydrocarbons and associated wastes within both channel sub-drain systems⁴. The work plan shall be prepared with the goals of (a) preventing petroleum hydrocarbons within the sub-drain piping from entering the channel and (b) preventing migration of product within the sub-drain piping to other locations. The work plan shall include:
 - a. a map indicating where petroleum hydrocarbons have been detected within the subdrains:
 - b. a map showing planned extraction locations;
 - c. a description of how extraction will be performed; and
 - d. a proposed schedule for periodic status report submittals to this Regional Board describing the sub-drain extraction activities.

After approval by the Regional Board Executive Officer, implement the work plan and report results in accordance with the approved work plan schedule.

At your discretion, a single work plan for Items 1 and 2 may be prepared or they may be prepared as separate work plans.

³ Containment booms on the channel surface are currently being operated by Resource Environmental, LLC. Pursuant to this CAO, this will be the collective responsibility of the Dischargers.

⁴ Absorbent materials for LNAPL recovery within the levee sub-drain systems are currently being maintained by Resource Environmental, LLC. Pursuant to this CAO, this will be the collective responsibility of the Dischargers.

3. Submit an Interim Remedial Action Plan (IRAP) to stop the discharge of petroleum hydrocarbons and associated wastes to the surface waters of the Dominguez Channel. The work plan shall include a proposed schedule for implementation of the proposed tasks and for submittal of reports for these tasks to the Regional Board. It shall also include a plan for compliance with the public participation requirements of CWC section 13307.5.

After approval by the Regional Board Executive Officer, implement the work plan and report results in accordance with the approved work plan schedule.

- 4. **Develop and Update a Site Conceptual Model:** Submit a revised 3-dimensional illustration constituting a Site Conceptual Model (SCM). The SCM shall include a written presentation with graphic illustrations of the release scenario(s) and the distribution of wastes from the Site and vicinity. The SCM shall be constructed based upon actual data collected from the Site and any other relevant nearby sites that add to the accuracy of the SCM.
 - a. SCMs shall be submitted using existing data. At minimum, a SCM shall include information about:
 - i. The Site-specific hydrogeology and hydrostratigraphy with verified field data;
 - ii. The current groundwater monitoring network with screened intervals;
 - iii. The location of all water supply wells within one mile of the Site as well as other receptors that may be affected by the discharge and migration of waste constituents to the subsurface environment; and
 - iv. The lateral and vertical extent of each chemical of concern in groundwater.
 - b. The SCM shall be updated periodically as new information becomes available. Updates to the SCM shall be included in all future technical reports submitted.
- Complete Delineation of Wastes: Completely delineate the extent of petroleum hydrocarbons and other constituents of concern in soil, soil vapor, and groundwater discharged at or from the Site.
 - a. A Master Work Plan shall be submitted to the Regional Board to provide for full assessment.
 - ii. The initial Work Plan shall be a Master Work Plan that describes proposed general assessment techniques and initial sampling locations.
 - 1. Subsequent work plans, if necessary, may propose additional sampling locations, referencing the methodologies within the Master Work Plan. This structure is intended to streamline work plan preparation and review efforts.

- 2. The Master Work Plan and any subsequent work plans shall include a proposed schedule for completing proposed work.
- 3. Proposed initial sampling locations shall be provided with the Master Work Plan.
- iii. Delineation shall include full lateral (including off-Site) delineation and vertical delineation of waste constituents such that a complete 3-dimensional SCM can be generated.
- b. Additional work plans may be required if delineation efforts result in multiple iterations of work being necessary to complete full delineation.

After approval by the Regional Board Executive Officer, implement the Work Plan and report results in accordance with the approved work plan schedule.

- 6. Prepare a Human Health Risk Assessment: If requested by the Regional Board, prepare a human health risk assessment (HHRA), and if applicable an ecological risk assessment, considering all waste constituents in the soil matrix, soil gas, and groundwater, all exposure pathways and sensitive receptors and applying existing regulatory human health and ecological screening levels and/or acceptable risk assessment models. The due date for any HHRA reports will be provided if and when an HHRA is requested by the Regional Board.
- 7. **Conduct Remedial Action:** Initiate a phased cleanup and abatement program for the cleanup of any remaining wastes in soil, soil vapor, and groundwater, and the abatement of threats to beneficial uses of water and removal of sources of waste as highest priority. Specifically, you shall:
 - a. Develop a comprehensive Remedial Action Plan (RAP) for cleanup of waste in soil, groundwater, and soil vapor originating from the Site and submit it for Regional Board review and approval. The RAP shall include, at a minimum:
 - i. A description and evaluation of the effectiveness of proposed and alternative remediation options.
 - ii. A description of any pilot projects intended to be implemented.
 - iii. A program for preventing the spread of existing waste constituents in groundwater.
 - iv. A program to initiate remediation of off-site impact of petroleum constituents, if applicable.
 - v. Proposed cleanup goals with a protocol and schedule to reach them. The following information shall be considered when establishing preliminary cleanup goals.
 - 1. Preliminary cleanup goals for soil and groundwater shall be in compliance with State Water Board Resolution 92-49 ("Policies and Procedures for Investigation and Cleanup and Abatement of Discharges Under Water Code Section 13304").

Cleanup and Abatement Order No. R4-2012-0103

Resolution 92-49, Section III.G. requires cleanup to background, unless that is not reasonable. Alternative cleanup levels to background must comply with California Code of Regulations, Title 23, sections 2550.4, and be consistent with maximum benefit to the people of the state, protect beneficial uses, and result in compliance with the Basin Plan. Alternative cleanup levels for groundwater shall not exceed water quality objectives in the Basin Plan, including California's MCLs and Notification Levels for drinking water as established by the State Department of Public Health. Alternative cleanup levels for soil and soil vapor shall not exceed levels that will result in groundwater exceeding water quality objectives in the Basin Plan, including California's MCLs and Notification Levels for drinking water as established by the State Department of Public Health.

- 2. Soil cleanup levels set forth in the Regional Board's Interim Site Assessment and Cleanup Guidebook, May 1996.
- 3. Human health protection levels set forth in the current USEPA Region IX's RSLs.
- 4. Protection from vapor intrusion and protection of indoor air quality based on the California EPA's January 2005 (or later version) Use of Human Health Screening Levels (CHHSLS) in Evaluation of Contaminated Properties. Soil vapor sampling requirements are stated in the Department of Toxic Substances Control (DTSC) and Regional Board January 2003 Advisory - Active Soil Gas Investigations, and the DTSC February 2005 (or latest version) Guidance for the Evaluation and Mitigation of Subsurface Vapor Intrusion to Indoor Air.
- 5. Groundwater cleanup goals shall not exceed applicable water quality objectives or criteria necessary to protect the beneficial uses, including the Regional Board's Basin Plan water quality objectives (e.g., California's MCLs), Notification Levels for drinking water as established by the State Department of Public Health, State Water Board Ocean Plan water quality objectives, and the California Toxic Rule water quality criteria, at a point of compliance approved by the Regional Board.
- vi. A plan for compliance with the public participation requirements of CWC section 13307.5.
- b. Submit quarterly remediation progress reports to this Regional Board. The remediation progress reports shall document all performance data associated with remediation systems. Following one year of remediation activities, a request may be submitted to the Regional Board to reduce the reporting frequency to a semi-annual schedule.
 - Reports shall meet the requirements set forth in the Monitoring and Reporting Program (Exhibit E).
- c. After approval by the Regional Board Executive Officer, implement the RAP and report results in accordance with the approved work plan schedule.

d. Revisions to the RAP or additional RAPs may be required by the Regional Board if the implemented measure does not complete achieve all Site cleanup goals.

The Regional Board will establish due dates for the RAP and remediation progress reports after sufficient assessment has been performed to enable a RAP to be prepared.

- 8. **Conduct Groundwater Monitoring:** Initiate a groundwater monitoring program as set forth in the Monitoring and Reporting Program (Exhibit E).
- 9. **Time Schedule**: The Dischargers shall submit all required work plans and reports and complete work within the schedule in any approved work plan or RAP and the time schedule listed in Exhibit D attached hereto and incorporated herein by reference, which may be revised by the Executive Officer without revising this Order.
- 10. This Cleanup and Abatement Order applies only to impacts defined herein as the A-Zone and the B-Zone. C-Zone impacts, which appear to be a from a gasoline origin, are recognized having originated separate from the products in the A- and B-Zones. Therefore, investigation and remediation of the C-Zone (and deeper zones) is exempt under the Order, unless further investigation indicates that that A- and B-Zone impacts actually do impact the C-Zone or deeper intervals.
- 11. The Regional Board's authorized representative(s) shall be allowed:
 - a. Entry upon premises where a regulated facility or activity is located, conducted, or where records are stored, under the conditions of this Order;
 - b. Access to copy any records that are maintained under the conditions of this Order;
 - c. Access to inspect any facility, equipment (including monitoring and control equipment), practices, or operations regulated or required under this Order; and
 - d. The right to photograph, sample, and monitor the Site for the purpose of ensuring compliance with this Order, or as otherwise authorized by the California Water Code.
- 12. Contractor/Consultant Qualification: As required by the California Business and Professions Code sections 6735, 7835, and 7835.1, all reports shall be prepared by, or under the supervision of, a California registered professional engineer or geologist and signed by the registered professional. All technical reports submitted by the Discharger shall include a statement signed by the authorized representative certifying under penalty of law that the representative has examined and is familiar with the report and that to his knowledge, the report is true, complete, and accurate. All technical documents shall be signed by and stamped with the seal of the above-mentioned qualified professionals that reflects a license expiration date.
- 13. The Dischargers shall submit a 30-day advance notice to the Regional Board of any planned changes in name, ownership, or control of the Site and shall provide a 30-day advance notice of any planned physical changes to the Site that may affect compliance with this Order. In the event of a change in ownership or operator, the Dischargers also shall provide a 30-day advance notice, by letter, to the succeeding owner/operator of the existence of this Order, and shall submit a copy of this advance notice to the Regional Board.

- 14. Abandonment of any groundwater well(s) at the Site must be approved by and reported to the Regional Board at least 30 days in advance. Any groundwater wells removed must be replaced within a reasonable time, at a location approved by the Regional Board. With written justification, the Regional Board may approve the abandonment of groundwater wells without replacement. When a well is removed, all work shall be completed in accordance with California Department of Water Resources Bulletin 74-90, "California Well Standards," Monitoring Well Standards Chapter, Part III, Sections 16-19.
- 15. In the event compliance cannot be achieved within the terms of this Order, the Discharger has the opportunity to request, in writing, an extension of the time specified. The extension request shall include an explanation why the specified date could not or will not be met and justification for the requested period of extension. Any extension request shall be submitted as soon as the situation is recognized and no later than the compliance date. Extension requests not approved in writing with reference to this Order are denied.
- 16. Reference herein to determinations and considerations to be made by the Regional Board regarding the terms of the Order shall be made by the Executive Officer or his/her designee. Decisions and directives made by the Executive Officer in regards to this Order shall be as if made by the Regional Board.
- 17. The Regional Board, through its Executive Officer or other delegate, may revise this Order as additional information becomes available. Upon request by the Discharger, and for good cause shown, the Executive Officer may defer, delete or extend the date of compliance for any action required of the Discharger under this Order. The authority of the Regional Board, as contained in the California Water Code, to order investigation and cleanup, in addition to that described herein, is in no way limited by this Order.
- 18. This Order is not intended to permit or allow the Dischargers to cease any work required by any other Order issued by this Regional Board, nor shall it be used as a reason to stop or redirect any investigation or cleanup or remediation programs ordered by this Regional Board or any other agency. Furthermore, this Order does not exempt the Discharger from compliance with any other laws, regulations, or ordinances which may be applicable, nor does it legalize these waste treatment and disposal facilities, and it leaves unaffected any further restrictions on those facilities which may be contained in other statutes or required by other agencies. Continue any remediation or monitoring activities until such time as the Executive Officer determines that sufficient cleanup has been accomplished and this Order has been rescinded.
- 19. Consistent with Water Code sections 13304 and 13365, reimburse the Regional Board for reasonable costs associated with oversight of the investigation and cleanup of the waste at or emanating from the Site. Provide the Regional Board with the name or names and contact information for the person(s) to be provided billing statements from the State Water Resources Control Board.

- 20. A Public Participation Plan shall be prepared and/or updated when directed by the Executive Officer as necessary to reflect the degree of public interest in the investigation and cleanup process.
- 21. The State Water Board adopted regulations requiring the electronic submittals of information over the Internet using the State Water Board GeoTracker data management system. You are required not only to submit the reports required in this Order, but also to comply by uploading all reports and correspondence prepared to date and additional required data formats to the GeoTracker system if they have not already been uploaded. Information about GeoTracker submittals, including links to text of the governing regulations, can be found on the Internet at the following link:

http://www.waterboards.ca.gov/water_issues/programs/ust/electronic_submittal

- 22. The Regional Board, under the authority given by Water Code section 13267(b)(1), requires you to include a perjury statement in all reports submitted under this Order. The perjury statement shall be signed by a senior authorized representative (not by a consultant). The perjury statement shall be in the following format:
 - "I, [NAME], certify under penalty of law that this document and all attachments were prepared by me, or under my direction or supervision, in accordance with a system designed to assure that qualified personnel properly gathered and evaluated the information submitted. Based on my inquiry of the person or persons who manage the system, or those persons directly responsible for gathering the information, the information submitted is, to the best of my knowledge and belief, true, accurate, and complete. I am aware that there are significant penalties for submitting false information, including the possibility of fine and imprisonment for knowing violations."
- 23. Failure to comply with the terms or conditions of this Order may result in imposition of civil liabilities, imposed either administratively by the Regional Board or judicially by the Superior Court in accordance with Sections 13268, 13308, and/or 13350, of the California Water Code, and/or referral to the Attorney General of the State of California.
- 24. None of the obligations imposed by this Order on the Dischargers are intended to constitute a debt, damage claim, penalty or other civil action which should be limited or discharged in a bankruptcy proceeding. All obligations are imposed pursuant to the police powers of the State of California intended to protect the public health, safety, welfare, and environment.

Ordered by: _		 Date:	
	Samuel Unger, P.E.		
	Evacutive Officer		

Cleanup and Abatement Order No. R4-2012-0103

WORKS CITED

- AECOM Environment. (2011, October 20). BP Pipelines (North America) Inc. Subsurface Investigation Report Dominguez Channel (approximately 400 feet south of Carson Street) Carson, California.
- Bright and Brown. (2010, January 27). Petition for Review and for Hearing on Petition; Request for Stay in the Matter of Order Requiring Submittal for Technical Reports (Water Code Section 13267) for Watson Industrial Center, Carson, California, File No. 09-197. Glendale, CA.
- Orion Environmental, Inc. (2011, October 20). Technical Report of Soil and Groundwater Investigation.
- Stechmann Geoscience, Inc. (2011, June 11). Additional Limited Phase II Environmental Site Assessment: 1152, 1202, and 1220 E. Carson Street.
- URS Corporation. (2011, October 20). Light Non-Aqueous Phase Liquid Release Assessment Report, Dominguez Channel South of Carson Street, Carson, California.
- URS Corporation. (2012, April 12). Pipeline Assessment Update, Dominguez Channel South of Carson Street, Carson, California.
- URS Corporation. (2012, April 30). Supplemental Site Assessment, Dominguez Channel South of Carson Street, Carson, California.

EXHIBIT A

Pipeline Assessment Update Report Dominguez Channel South of Carson Street Carson, California

by

URS Corporation

April 12, 2012

REPORT

PIPELINE ASSESSMENT UPDATE DOMINGUEZ CHANNEL SOUTH OFCARSON STREET CARSON, CALIFORNIA

${\it Prepared for }$

Resource Environmental LLC 4700 LA Highway 22, Suite 520 Mandeville, Louisiana 70471

URS Project No. 29868904

April 12, 2012

URS

2020 East First Street, Suite 400 Santa Ana, CA 92705 714-835-6886 Fax: 714-667-7147

PIPELINE ASSESSMENT UPDATE REPORT DOMINGUEZ CHANNEL SOUTH OF CARSON STREET CARSON, CALIFORNIA

This Pipeline Assessment Update Report for the Dominguez Channel south of E. Carson Street in Carson, California, was prepared by URS Corporation on behalf of Resource Environmental LLC in a manner consistent with the level of care and skill ordinarily exercised by professional engineers, geologists, and environmental scientists. This report was prepared under the technical direction of the undersigned.

URS CORPORATION

Joseph R. Liles, PG, CHO

Project Manager

Taras B. Kruk, PG, CH. Principal

Table of Contents

Section 1	Introduction	1-1		
	1.1 Objectives1.2 Scope of Work1.3 Report Format	1-1 1-1		
Section 2	Site Description and Background	2-1		
	2.1 Site Description			
	2.2 Background	.,		
Section 3	Investigative Methods			
	3.1 Interim Pipeline Assessment (December 8, 2011)	3-1 3-1		
	3.1.1.2 Facility Maps and Plans			
	Assessment, and Quitclaim			
	3.1.2.2 Petitions			
•	3.1.3 Agencies Contacted			
Section 4	Interim Pipeline Assessment Results (December 8, 2011)			
	 4.1 URS #01—#02 (Chevron, Unocal, ConocoPhilips, Tosco) 4.2 URS #03 (Crimson, Unocal) 4.3 URS #04—#14, #16—#18, and #20 (Shell, Mobil) 4.4 URS #19 (Tesoro, Shell) 4.5 URS #21, and #23—#26 (ARCO/BP) 4.6 URS #15 and #22 (Plains, ARCO/BP) 	4-1 4-1 4-3		
	4.7 URS #27 (APCI)			
Section 5	Pipeline Assessment Update Results	5-1		
	5.1 Response #01 (APCI)	5-1 5-2		
	5.4 Response #07 (Crimson)			
	5.6 Response #10—#11 (Plains)			
	5.7 Response #12—#15 (BP)			
•	5.8 Response #16 (ConocoPhillips)	5-4 5-4		
Section 6	Summary of Findings			
Section 7	Limitations			
Section 8	References	8-1		

List of Tables

- 1
- Pipeline Assessment Data Matrix Submitted Pipeline Information Matrix 2

List of Figures

- 1 Site Vicinity Map
- Assessment Area and Identified Petroleum Pipelines Assessment Area and Submitted Pipeline Information 2
- 3

aka also known as

APCI Air Products and Chemicals, Inc.
ARCO Atlantic Richfield Company
BP BP Pipelines (North America), Inc.

CDWR California Department of Water Resources

Chevron Chevron Corporation

Chevron EMC Chevron Environmental Management Company

Conoco Inc.

ConocoPhillips Company
Crimson Crimson Pipeline, L.P.
dba doing business as

DEA diethanolamine

DOGGR California Department of Conservation, Division of Oil, Gas &

Geothermal Resources

DOT U.S. Department of Transportation ExxonMobil Pipeline Company

LACDPW Los Angeles County Department of Public Works

LACDR Los Angeles County Department of Roads
LACFCD Los Angeles County Flood Control District

LARWQCB California Regional Water Quality Control Board, Los Angeles Region

LNAPL light non-aqueous phase liquid
Mobil ExxonMobil Corporation

NPMS National Pipeline Mapping System

OSFM California Department of Forestry and Fire Protection, Office of the State

Fire Marshal

PE Professional Engineer
PG Professional Geologist

Phillips Petroleum Company
Plains Plains All American Pipeline, L.P.

PHMSA U.S. Department of Transportation Pipeline and Hazardous Materials

Safety Administration

RELLC Resource Environmental, L.L.C.

Shell Oil Products US

SWRCB California Environmental Protection Agency, State Water Resources

Control Board

Tesoro Tesoro Corporation/Tesoro Refining and Marketing Company

Tosco Tosco Corporation
Unocal Union Oil of California
URS URS Corporation

WOGA Western Oil & Gas Association

Presented in this document are the updated results and findings of an assessment of historical and existing pipelines in the vicinity of the Dominguez Channel just south of the E. Carson Street Bridge in Carson, California. Light non-aqueous phase liquid (LNAPL) has been appearing within the Dominguez Channel approximately 400 feet south of E. Carson Street since January 2011. The release area is within a Los Angeles County Flood Control District (LACFCD) channel with multiple potential sources and preferential pathways. The California Regional Water Quality Control Board, Los Angeles Region (LARWQCB) has been working in collaboration with other agencies, under U.S. Environmental Protection Agency (USEPA) lead, to facilitate the assessment and remedy of the release.

A Pipeline Assessment Interim Report dated December 8, 2011, providing detailed information regarding historical and existing pipelines in the area that may be potential sources for the LNAPL, was prepared by URS Corporation (URS) on behalf of Resource Environmental LLC (RELLC) and submitted to the LARWQCB. Following submittal of the Interim Report, the LARWQCB issued Orders to the pipeline owners and operators in the vicinity of the channel on December 13, 2011, requiring submittals of information about pipeline operations due on January 31, 2012. The LARWQCB subsequently extended the deadline to February 15, 2012. The new information presented in this Pipeline Assessment Update Report incorporates the additional materials received from the pipeline owners and operators with respect to the area of investigation initially addressed in the Interim Report. Information submitted for pipelines outside the area of investigation are not included in this report.

1.1 OBJECTIVES

Overall objectives of the pipeline assessment are as follows:

- Identify all pipelines near the LNAPL release observed in the channel
- Identify the current and historical ownership of the pipelines, and
- Identify the status (i.e., abandoned, removed, idle, or in-service) and contents of the pipelines.
- Identify the service history (e.g., historical contents, integrity testing, modifications, and repairs) of the pipelines.

1.2 SCOPE OF WORK

The ongoing scope of work implemented for this assessment included:

- Reviewing publicly available agency and facility maps and plans and other available documents and secondary resources
- Contacting and interviewing agencies for knowledge of any pipeline information adjacent to the LNAPL release
- Compiling and reviewing information provided by the pipeline companies to the LARWQCB
- Reassessment of the Pipeline Assessment Interim Report dated December 8, 2011
- Preparing an update report including an updated pipeline information matrix.

1.3 REPORT FORMAT

This Pipeline Assessment Update Report contains the following sections:

- Section 1 presents an Introduction and summary of the Objectives, Scope of Work, and Report Format
- Section 2 presents a Site Description and Background Information
- Section 3 presents a discussion of the Investigative Methods
- Section 4 presents a discussion of the Interim Pipeline Assessment Results
- Section 5 presents a discussion of the company submittals for this Pipeline Assessment Update
- Section 6 presents a Summary of Findings
- Section 7 describes the Limitations to this assessment
- Section 8 lists References cited in the document.

2.1 SITE DESCRIPTION

The observed LNAPL release area is located in the Dominguez Channel approximately 400 feet south of the E. Carson Street Bridge in Carson, California (Figure 1). The assessment area and identified pipelines within the vicinity are shown on Figures 2 and 3.

2.2 BACKGROUND

The LARWQCB has issued Orders pursuant to section 13267 of the Clean Water Act that requires potential responsible parties to complete assessments of the contaminants of concern impacting soil, soil vapor, and groundwater at the Dominguez Channel and determine the extent to which their facilities may have contributed to the release. The Investigative Orders dated May 26, 2011, were issued to ConocoPhillips Company (ConocoPhillips), Crimson Pipeline, L.P. (Crimson), Shell Oil Products US (Shell), Tesoro Corporation, Prowell Family Trust, Chevron Environmental Management Company (Chevron EMC) and Chevron Pipeline (Chevron-Pipeline), and BP Pipelines. In an effort to respond to the LARWQCB with a regional approach, rather than in potential source-specific manner, RELLC contacted all of the parties identified in the respective Orders, and has been authorized by Chevron and Shell to act on their behalf in all future matters before regulatory agencies with regard to this effort.

According to the information provided in the 13267 Orders issued by the LARWQCB, LNAPL has been appearing within the Dominguez Channel in Carson, California, approximately 400 feet south of Carson Street since January 2011. The LNAPL suspected to be of petroleum origin has been observed (1) entering into channel waters from sediments within the bottom of the channel and (2) within horizontal, perforated sub-drain pipe systems installed within both the west and east channel levees. As the channel operator, the LACDPW initially performed containment operations using booms and absorbent pads in the channel. RELLC has assumed the containment operations since January 2012. In addition to the recovery of LNAPL from channel waters, RELLC has been removing LNAPL from the sub-drain system (using product socks) on both sides of the channel and off the groundwater table (product skimming of Well R-MW-6 installed along the western levee).

The LARWQCB has reported that samples of LNAPL entering channel waters from sediments in the bottom of the channel contain primarily gasoline-range hydrocarbons, with smaller fractions of heavier-end diesel and oil-range hydrocarbons. LNAPL examined from the western sub-drain system was observed to be approximately 0.25 inch thick on one occasion with a clear and colorless appearance. LNAPL examined from the eastern sub-drain system was observed to be dark-brown to black and translucent. Based upon the variation in the visual appearance of the LNAPL, the LARWQCB suspects that multiple releases of petroleum may be involved.

Additional investigations performed by URS (2011) have indicated that LNAPL collected off groundwater near the Dominguez Channel is an intermediate naphtha mixed with some crude oil (less than 5%) likely associated with pipelines. It did not appear that there were major components of gasoline, diesel, or jet fuel in any of the product samples collected for forensic analysis near the channel. The sources of the release have yet to be identified, but appear to be associated with locally active or abandoned underground petroleum pipelines.

The following sections describe the investigative methods and available resources used to implement the ongoing pipeline assessment. Section 3.1 includes a description of resources reviewed in preparing the Pipeline Assessment Interim Report dated December 8, 2011, and Section 3.2 summarizes documents reviewed that were submitted in response to the LARWQCB December 13, 2012 Oder and incorporated into this Pipeline Assessment Update.

3.1 INTERIM PIPELINE ASSESSMENT (DECEMBER 8, 2011)

Documents and other resources reviewed for the Pipeline Assessment Interim Report dated December 8, 2011 are summarized below.

3.1.1 Maps and Plans

For purposes of assessing pipelines in the vicinity of the LNAPL release, publicly available agency and facility maps and plans were reviewed. The pipeline information was cross referenced between the various maps and plans to determine the size, alignment, status, and ownership of the pipeline.

3.1.1.1 Agency Maps and Plans

The following agency maps and plans associated with the pipeline assessment were reviewed:

- Land Records Substructure Map No. W-222 was obtained from the LACDPW. The map identifies various utility pipelines, their size, ownership, and in some cases, a date of abandonment. The last correction date on the map was April 20, 1960.
- Levee Side Subdrain System Dominguez Channel, Carson, California Figures 2-5 were obtained from the Geology Investigations Unit of the LACDPW Geotechnical and Materials Engineering Division. The maps were used for identifying various sampling locations along the Dominguez Channel. However, various utilities within the Dominguez Channel and its berms from Sta. 318+68.78 to 359+00 were identified. A date of June 2011 appeared in the title block of the plan.
- Dominguez Channel Wilmington Ave. to Avalon Blvd. Channel Excavation, Clay Lining and Stone Revetment Plan and Profile Sheets 4-6 were obtained from LACFCD. The plans of the channel were identical to the Levee Side Subdrain System Dominguez Channel described above. The stationing of the plans was from Sta. 318+68.78 to 348+00 and the date of May 1963 appeared in the title block of the plan.
- Pipeline Map No. W-222 was obtained from the City of Carson Engineering Department.
 The map was a replica of the Land Records Substructure Map No. W-222 described above.
- The National Pipeline Mapping System (NPMS), Public Map Viewer of the U.S. Department of Transportation Pipeline and Hazardous Materials Safety Administration (PHMSA) was observed online. The NPMS, Public Map Viewer provided general information and location of gas and hazardous liquid transmission pipelines under PHMSA jurisdiction. However, due to PHMSA's security policy, the view of the public map is limited to a 1:24,000 scale (approximately 0.2 miles). In addition, pipelines status

shown for the investigation area is limited to in-service or idle pipelines. The abandoned or removed pipelines were not identified in the public map.

3.1.1.2 Facility Maps and Plans

The following facility maps and plans associated with the investigative activities were reviewed:

- Long Beach Wilmington Harbor Area Oil Handling Facility Map was produced by Western Oil & Gas Association (WOGA). The map is no longer produced and the last revision date on the map was January 1973. The map identifies various pipelines, its owner, size, and commodity carried (oil, natural gasoline, or refined product).
- Dominguez Hill Crude Trunk Line Drawing Y-1413 was obtained from Shell. The map identifies the 6" Dominguez Hill Crude Line from Perry Street to Edgar Street. The last revision date on the map was November 27, 1968.
- Abandoned Inter-Refinery Pipelines Wilmington & Dominguez Refineries Drawings Y-5166-H, Y-5166-J, and Y-5166-K were obtained from Shell. The three maps identify the (12") No. 15 Line (URS#06), (12") No. 17 Line (URS#05), (10") No. 2 Line (URS#14), and (8") No. 1 Line (URS#04) from Perry Street to Edgar Street. The last revision dates on the maps were July 1977 (for Y-5166-H), February 1994 (for Y-5166-J), and February 1975 (for Y-5166-K).
- Ventura Product Line Drawings Y-3080 (Key Map) and Y-4023 were obtained from Shell. The maps identify the 4" Ventura Gas Line from Perry Street to Edgar Street (URS#13). The last revision dates on the maps were June 1997 (for Y-3080) and November 1968 (for Y-4023).
- Carson-Van Nuys PDX Line, 6" Product Line D.W.P. R/W Alignment Drawing Y-3085 was obtained from Shell. The map identifies product lines crossing the Dominguez Channel near 213th Street and the (8") Lines 21 (URS#19) and 22 (URS#20) along the western levee of the Dominguez Channel. The last revision date on the map was January 30, 2006.
- Mobil Torrance Pipeline Project 10" H₂ Pipeline Alignment Drawings 2137-A-112 and 113 were obtained from Air Products and Chemicals. The map identifies the 10" H₂ Pipeline (URS#27) along the western levee of the Dominguez Channel. The stationing of the plans was from Sta. 98+00 to 121+00, and the last revision date on the map was July 15, 2002.

3.1.2 Documents and Secondary Resources

Available documentation was reviewed for historical descriptions, status, and ownership of the pipeline.

3.1.2.1 Work Plans, Response Letters, Report, Site Assessment, and Quitclaim

The following documentations were collected and reviewed as part of the pipeline assessment:

 Well Installation Work Plan (for Chevron Texaco Heritage Site No. 21-1316), dated October 4, 2002, by Harding ESE, Inc.

- Work Plan for Investigation and Remediation of Perry Street Pipeline Investigation Area, Perry Street and 215th Place, Carson, California, dated April 30, 2001, by Montgomery Watson.
- Response letter to Greg Bishop of LARWQCB regarding Requirement for Technical Report Dominguez Channel, Carson, California, dated May 6, 2011, by Larry Alexander, President of Crimson.
- Response letter to Wendy Liu of LARWQCB regarding Tosco Perry Street Pipeline Request for Pipeline Information, dated November 7, 2011, by Daniel Carrier, Senior Geologist, Real Estate & Remediation Services of Unocal.
- Pipeline Abandonment Report, Perry Street Investigation, Shell Oil Company, dated November 9, 2001, by C₂REM.
- Phase I Environmental Site Assessment: Vince's Automotive Specialties, 1209 East Carson Street, Carson, California, dated June 19, 1998, by PHR Environmental Consultants.
- Quitclaim Deed and Agreement (from Mobil to Shell), dated May 15, 1975.

3.1.2.2 Petitions

The following petitions were downloaded from the California Environmental Protection Agency, State Water Resources Control Board (SWRCB) Water Quality Petitions website:

- Petition File A-2163(a) BP Pipelines (North America) Inc. [13267 Order Regarding Dominguez Channel Site].
- Petition File A-2163(b) ConocoPhillips Company [13267 Order Regarding Dominguez Channel Site] Part 1 and 2. Petition appears to be the same petition for Chevron with the exception of the following footnote 1:
 - "This site is subject to a contract agreement between Chevron EMC [Environmental Management Company] and ConocoPhillips, whereby going forward, Chevron EMC will be responsible for remediation of the historical releases at the site, including the existing LUST case and any actions required by this Order. See Declaration of Amy E. Gaylord, paragraph 3."
- Petition File A-2163(c) Chevron Environmental Management Company [13267 Order Regarding Dominguez Channel Site] Part 1 and 2.
- Petition File A-2163(d) Crimson Pipeline, L.P. [13267 Order Regarding Dominguez Channel Site].
- Petition File A-2163(e) Tesoro Refining and Marketing Company [13267 Order Regarding Dominguez Channel Site] Part 1, 2 and 3.

3.1.3 Agencies Contacted

The following agencies were contacted and interviewed for knowledge regarding pipeline information in the vicinity the LNAPL release:

- City of Carson, Engineering Department
- California Department of Forestry and Fire Protection, Office of the State Fire Marshal (OSFM), Sacramento Office
- California Department of Forestry and Fire Protection, OSFM, Lakewood Office
- U.S. Department of Transportation PHMSA, NPMS, and
- State of California Department of Conservation, Division of Oil, Gas & Geothermal Resources (DOGGR).

3.2 PIPELINE ASSESSMENT UPDATE

Per Orders by LARWQCB sent on December 13, 2011, pipeline owners and operators were required to submit technical information on pipelines owned or operated within a 1-mile radius of the LNAPL release. The requested technical information includes: identification number, owner identification, current owner, ownership history, size, material, product, oxygenates, status, integrity test failures, contact, notes, and source. In addition, a scaled map identifying the location of each pipeline, and Shapefiles (in GCS NAD_83 system) for use with geographic information system (GIS) mapping, were requested. All of the companies have responded to the Order as follows:

- Air Products and Chemicals, Inc. (APCI)
- BP Pipelines (North America), Inc. (BP)
- Chevron Environmental Management Company (Chevron EMC)
- ConocoPhillips Company (ConocoPhillips)
- Crimson Pipeline, LP (Crimson)
- ExxonMobil Pipeline Company (ExxonMobil)
- Plains All American Pipeline, LP (Plains All American)
- Shell Oil Products US (Shell)
- Tesoro Refining and Marketing Company (Tesoro)

The documents submitted by these companies were reviewed and the findings incorporated into this Pipeline Assessment Update.

This section includes a discussion of the status, current ownership, and location of pipelines in the vicinity of the LNAPL release based on publicly available agency and facility maps, plans, and documents, secondary sources, and agency contacts. These results were included in the Pipeline Assessment Interim Report dated December 8, 2011, and are provided with updated information in this section. A summary of the findings is presented in Table 1 (Pipeline Assessment Data Matrix), illustrated on Figure 2 (Assessment Area and Identified Petroleum Pipelines), and described below. For reference purposes, each pipeline identified in this phase of assessment has been assigned a URS identification number (URS #). The following sections are organized by reported pipeline ownership.

4.1 URS #01—#02 (CHEVRON, UNOCAL, CONOCOPHILIPS, TOSCO)

Two 6" pipelines, which run in a north-south orientation within the Perry Street right-of-way then traverse along the northeasterly access road of the Dominguez Channel, are identified on Figure 2 as URS #01 and URS #02. The two pipelines have appeared on various maps identified as two 6" *Union Oil* pipelines. Union Oil Company of California, dba Unocal merged with Chevron Corporation in 2005 and became a wholly-owned subsidiary.

In a response letter by Daniel Carrier, Senior Geologist, Real Estate & Remediation Services of Unocal to Wendy Liu of LARWQCB, regarding a 6" diameter wastewater pipeline and a crude oil pipeline located along Perry Street between 213th Street and Carson Street, Unocal stated that they sold the crude oil pipeline in 1997 as part of 76 Products (76 Products is an oil refining and marketing arm of Unocal) to Tosco. In addition, the response letter also stated that in a separate letter from 76 Products (now Tosco), the portion of wastewater pipeline (URS #02) from 213th Street to Del Amo Boulevard was leased by Shell. Unocal has found no records of what Shell transported through the pipeline (Unocal, 2001). Tosco was later acquired by Phillips Petroleum who later merged with Conoco to form ConocoPhillips in 2002.

4.2 URS #03 (CRIMSON, UNOCAL)

An additional 6" pipeline, identified as 6" Union Oil, was observed on the LACFCD's Dominguez Channel Plan (Sheet 6). The 6" Union Oil pipeline is identified on Figure 2 as URS #03, which is shown to intersect URS #01 near the Dominguez Channel and traverse along the northerly access road of the Dominguez Channel.

It has been stated in a response letter by Larry Alexander, President of Crimson, to Greg Bishop of LARWQCB that "Crimson does own an idle crude oil pipeline which parallels and is adjacent to the Dominguez Channel in the vicinity of the Site. The pipeline is known as the Dominguez Gathering pipeline. It is a 6-inch diameter crude oil pipeline originally constructed by Unocal" (Crimson, 2011). However, it was unclear as to which 6" Union Oil pipeline within the access road belongs to Crimson.

4.3 URS #04—#14, #16—#18, AND #20 (SHELL, MOBIL)

Shell reportedly abandoned six pipelines (URS #04, URS #05, URS #06, URS #08, URS #11, and URS #14) that run in a north-south orientation within the Perry Street right-of-way, cross the Dominguez Channel in a westerly direction along Carson Street, and then continue along

Recreation Road. The pipelines were operated from the late 1920s and early 1930s until the early 1970s. The Shell pipelines reportedly carried crude oil, refined products, and partially-refined products. Documentation pertaining to the pipeline abandonment details is apparently not available; however, Shell abandoned the pipelines in place in the early 1970s. Reportedly, the pipelines have not transported fluids since they were abandoned (Montgomery Watson, 2001).

Two additional pipelines (URS #10 and URS #16) abandoned by Shell are located along Carson Street. A 6" steel pipeline (URS #10) was a crude oil pass-through pipeline starting at the intersection of a replaced 6" *Dominguez Hill Fuel Line* segment (URS #08) at Perry Street, crossing the channel along Carson Street, and continuing south along Recreation Road. A second 6" pipeline (URS #16) was a short north-south segment of pipe that appears located at the intersection of Carson and Perry Streets. There was no product content listed for URS #16. According to the LACDPW (Land Records Substructure Map No. W-222), the two pipelines (URS #10 and URS #16) were abandoned in 1973 and 1960, respectively.

According to C₂Rem's Pipeline Abandonment Report, portions of the Shell 4" Ventura Gas Line (URS #12) and Shell 6" Dominguez Hill Fuel Line (URS #09) within Perry Street only were relocated and replaced in 1962. The decision to replace these two pipelines was based on the proximity of these pipelines to the edge of the pipeline right-of-way, conflict with any future potential development, and to facilitate pipeline maintenance (C₂Rem, 2001).

In addition, a 12" butadiene pipeline (URS #07) shown on the LACDPW Land Records Substructure Map No. W-222 was never constructed. According to C₂Rem's Pipeline Abandonment Report, in 1971 Shell management contemplated the construction of a 12" 11.5-mile long pipeline between the Torrance Synthetic Rubber Plant and the Mormon Island Terminal. A Los Angeles County Department of Roads (LACDR) permit was applied for and acquired; however, according to both the information provided by Shell employees and field observations during subsurface utility work, construction of the butadiene pipeline did not occur (C₂Rem, 2001).

The LACFCD's Dominguez Channel Plan (Sheet 6) shows 4" and 6" Shell pipelines (URS #17) traveling in a north-south direction across the Dominguez Channel, with the pipelines crossing the channel having been removed and capped near both sides of the channel. The linear distance of removed pipeline, however, is unknown (consequently, shown as dashed lines on Figure 2). The southerly portions of the abandoned pipelines continue into Lauder Street.

Update to URS #17: Additional documentation provided by the LACDPW includes copies of a permit and completion notice from the LACFCD for the removal of a "utility bridge crossing" permitted to Shell Oil Company that extended over the Dominguez Channel just south of Carson Street. LACDPW also provided a copy of a letter from Shell Oil Company to the LACFCD confirming that removal of the "pipeline crossing" was completed on October 21, 1960. A 1954 aerial photo of Carson Street and the Dominguez Channel shows the crossing located at URS #17 (Figure 1). Based on these documents, it is likely that the Shell pipelines were not buried beneath the channel and were abandoned no later than 1960 when the "pipeline crossing" was removed.

Two 8" amine pipelines (URS #18), which travel in a parallel direction within the southwesterly access road of the Dominguez Channel, are identified as Mobil lines in the LACFCD's

Dominguez Channel Plan (Sheets 4-6). However, the two parallel pipelines were released and quit claimed from Mobil to Shell in 1975 (Mobil, 1975). The H₂ Pipeline Alignment Drawings 2137-A-112 and 113 by Air Products and Chemicals, Inc. (APCI) addressed the pipelines as abandoned.

The NPMS, Public Map and the research at the OSFM both confirmed an 8" pipeline (URS #20) identified as *Line 22* traversing in a parallel direction within the southwesterly access road of the Dominguez Channel. The NPMS and OSFM both stated the status of the pipeline as out of service or idle. The NPMS lists the pipeline product as water.

4.4 URS #19 (TESORO, SHELL)

Tesoro operates an 8" jet fuel pipeline (URS #19), which travels along the southwesterly access road of the Dominguez Channel. The NPMS Public Map and research at the OSFM both identified the pipeline as *Line 21*, with the pipeline in service. Tesoro reportedly purchased the pipeline from Shell in 2007.

4.5 URS #21, AND #23—#26 (ARCO/BP)

A 10" pipeline (URS #21) identified as *Line 1* by BP, travels along the northeasterly access road of the Dominguez Channel, then crosses approximately 8 feet below the bottom of the Dominguez Channel north of Carson Street and continues into Recreation Road. It has been stated in emails between Donna M. DiRocco, LA Basin Environmental Coordinator of BP and Greg Bishop of LARWQCB regarding ownership of the pipeline, that *Line 1* was originally an Atlantic Richfield Company (ARCO) pipeline. ARCO was later purchased by BP in 2000. An abandoned segment of pipeline (URS #24) within the Dominguez Channel appeared in the APCI drawing and was identified as abandoned and re-routed to the current location of URS #21; however, no other mentioned of this abandonment could be found.

The NPMS Public Map confirmed an active 12" BP natural gas pipeline (URS #23) identified as 211 Stocker Carson REF. The pipeline traverses along the northeasterly access road of the Dominguez Channel, then crosses approximately 15 feet below the bottom of the Dominguez Channel north of Carson Street and continues into Recreation Road. An abandoned segment of pipeline (URS #26) within the Dominguez Channel appeared in the APCI drawing and was identified as abandoned and re-routed to the current location of URS #23; however, no other mention of this abandonment could be found.

The WOGA map shows a pipeline labeled *R-266*. Ownership of the pipeline is discussed in an email response from Donna M. DiRocco, LA Basin Environmental Coordinator of BP to Greg Bishop of LARWQCB. BP states that "The *R-266* is a designation from the old WOGA (Western Oil and Gas) maps (maps no longer produced). The "R" designation stood for Atlantic Richfield. Each pipeline company was given their own letter designation. The 266 was a sequential WOGA number designation given to two Richfield lines – an 8" oil and a 10" oil. In this case it is referring to 10" Line 1 (URS #21) and 8" Line 6 (URS #22). As far as we know Line 1 and Line 6 have always been in Crude service and cross under the Dominguez Channel. Line 1 is now BP's pipeline. Line 6 was sold to Plains All American in approximately 1999. Further research has discovered an old abandoned section of 8" Line 6 (URS #25) that crosses the Dominguez Channel in the same general area, but was abandoned prior to 1964" (BP

Petition, 2011). In a follow-up email by Donna M DiRocco, she states that the abandoned portion of the pipeline remains BP's asset, even though it has not been in service since approximately 1964 (BP Petition, 2011).

4.6 URS #15 AND #22 (PLAINS, ARCO/BP)

Research at the OSFM indicates that the 8" Line 6 (URS #22) pipeline referenced above is owned by Plains and the status of the pipeline is "out of service". As stated above, the pipeline was sold to Plains in 1999 by ARCO/BP. Research at the OSFM also identified an active 16" crude oil pipeline (URS #15) within Perry Street which then crosses beneath the Dominguez Channel and continues into Lauder Street. The pipeline has also been referred to in various documents as the 16" Four Corners Crude Oil (in reference to ARCO/Four Corners Crude) and is owned by Plains.

4.7 URS #27 (APCI)

A Record Drawing dated July 5, 2002, prepared for APCI, indicates the presence of a10" hydrogen pipeline that travels along the southwesterly access road of the Dominguez Channel. The pipeline is listed in the NPMS and designated as an "in service" hydrogen gas line operated by APCI.

This section includes a discussion of the information provided by the pipeline owners and operators pursuant to the Orders issued by the LARWQCB on December 13, 2011.

A summary of the submitted information specific to the LNAPL release area is presented in Table 2 (Submitted Pipeline Information Matrix). The supplied documentation for each pipeline has been organized by response number (Response #) included on Figure 3 (Assessment Area and Submitted Pipeline Information). A pipeline response number (Response #) and corresponding URS identification number (URS #) for each pipeline (assigned as part of the Interim Pipeline Assessment) are included in Table 2. In addition, pipelines addressed in Table 2 are shaded in Table 1 as a cross-reference. A summary of the pipeline responses by company are provided below along with a comparison of the findings described in the Interim Pipeline Assessment Results.

5.1 RESPONSE #01 (APCI)

Air Products and Chemicals, Inc. (APCI) provided information for an active 10" carbon steel pipeline (Response #01), which travels parallel along the westerly access road of the Dominguez Channel. The provided alignment of the pipeline correlates with previous research (URS #27), with hydrogen gas transport as the only pipeline use. APCI states that they installed the pipeline 11 years ago (2001) and that there has been no other owner or operator.

5.2 RESPONSE #02—#05 (SHELL)

Information provided by Shell Oil Products US (Shell) confirmed with the previous research for the *Dominguez Hills Crude Line #6* (Response #02), *Carson Plant Line #21* (Response #03), *Carson Plant Line #22* (Response #04), and *Ventura Field to Wilmington Inter-Refinery 4" Gasoline Line #18* (Response #05).

According to Shell, the *Dominguez Hills Crude Line #6* (Response #02) is an abandoned 6" carbon steel pipeline that transported crude oil. The abandoned segment crossing the Dominguez Channel was reportedly removed and the remaining ends and capped on each side of the channel. The provided alignment of the pipeline also compares with previous research (URS #10), with ownership by Shell.

Shell has identified Tesoro as the current owner of the *Carson Plant Line #21* (Response #03), an 8" carbon steel pipeline. Alignment and provided information up to 2007 (pipeline was sold to Tesoro in 2007) correlates with previous research (URS #19). Shell also indicated that the pipeline was used to transport lean diethanolamine (DEA) and jet fuel during Shell's ownership. Based on information provided by Tesoro (Response #17) it is reasonable to conclude that Response #03 and Response #17 are the same 8" pipeline.

The Carson Plant Line #22 (Response #04) is an idle 8" carbon steel pipeline that transported fat DEA and water. The provided information and alignment of the pipeline correlate with previous research (URS #20), with ownership by Shell.

According to Shell, the *Ventura Field to Wilmington Inter-Refinery 4" Gasoline Line #18* (Response #05) is an abandoned 4" carbon steel pipeline that once transported gasoline. Shell also stated in their notes that "[in] 1974 – abandoned segments in the Dominguez Channel

[were] removed and remaining pipeline ends capped on either side of channel right-of-way" (Shell Submission 2012). The Shapefiles provided by Shell show the 4" pipeline capped at the southerly right-of-way of the channel and terminates at the intersection of Lauder Street and S. Edgar Street. A pipeline segment north of the channel was not indicated in the Shapefiles. Previous research also indicated an abandoned and capped 6" pipeline located along the 4" pipeline (URS #17). However, no alignment or information was provided for the 6" pipeline. Shell has been identified as the only owner of both the pipelines.

In addition to the Shell submittal, the LACDPW provided copies of a permit and completion notice from the LACFCD for the removal of a "utility bridge crossing" permitted to Shell Oil Company that extended over the Dominguez Channel just south of Carson Street. LACDPW also provided a copy of a letter from Shell Oil Company to the LACFCD confirming that removal of the "pipeline crossing" was completed on October 21, 1960. A 1954 aerial photo of Carson Street and the Dominguez Channel shows the crossing located at URS #17 (Figure 1). Based on these documents, it is likely that the Shell pipelines (4" gasoline pipeline described in Response #05 and the 6" pipeline identified as part of URS #17) were not buried beneath the channel and were abandoned no later than 1960 when the "pipeline crossing" was removed.

5.3 RESPONSE #06 (EXXONMOBIL)

ExxonMobil Pipeline Company (ExxonMobil) has identified Shell as the current owner of the *Amine Lines #7 and #8* (Response #06), which are two 8" steel pipelines with current operating status unknown. Alignment and provided information up to 1975 (pipelines were sold to Shell in May 15, 1975) compares with previous research (URS #18). However, Shell did not acknowledge ownership of the pipelines in its submittals. Shapefiles for the pipelines' alignment were not provided. Location of the amine lines were identified in an exhibit by ExxonMobil as traveling within the westerly access road of the Dominguez Channel.

5.4 RESPONSE #07 (CRIMSON)

Crimson Pipeline, LP (Crimson) provided information for the *Norwalk #1 – Dominguez Gathering Line* (Response #07). The pipeline is an inactive 6" steel line, which travels in a north-south orientation within the Perry Street right-of-way and then traverses along the easterly access road of the Dominguez Channel.

Previous research based on the LACFCD's Dominguez Channel Plan (Sheet 6), shows two 6" *Union Oil*¹ pipelines (URS #01 and URS #03) as intersecting near the Dominguez Channel and then traversing in parallel along the easterly access road of the Dominguez Channel. Based on the information provided, it is reasonable to conclude that the two 6" *Union Oil* pipelines (URS #01 and URS #03) shown in the LACFCD's plan is the single *Norwalk #1 – Dominguez Gathering Line* (Response #07).

In addition, information provided by Chevron EMC (Response #08) and ConocoPhillips (Response #16) both identified Crimson as the current owner of the 6" *Union Oil* pipeline. It is reasonable to conclude that Response #07, Response #08, and Response #16 are the same 6"

-

¹ Union Oil Company, dba Unocal merged with Chevron Corporation in 2005 and became a wholly-owned subsidiary.

gathering line; and are the same line initially identified as two lines (URS #01 and URS #03) in the Interim Pipeline Assessment.

5.5 RESPONSE #08—#09 (CHEVRON EMC)

Chevron Environmental Management Company (Chevron EMC) has identified Crimson as the current owner of the 6" *Dominguez No. 2* pipeline (Response #08). As described earlier, it is reasonable to conclude that Response #07, Response #08, and Response #16 are referring to the same 6" *Union Oil* pipeline (URS #01 and URS #03).

According to Chevron EMC, a 6" Lease to Field Dept. for Wastewater Line (Response #09) is an inactive 6" steel pipeline that once transported crude oil and then wastewater. The pipeline has also been identified to be the same 6" Union Oil pipeline (URS #02) with ownership by Unocal.

5.6 RESPONSE #10—#11 (PLAINS)

Plains All American Pipeline, L.P. (Plains) provided information for *Line 093D* (Response #10). The pipeline is an active 16" carbon steel pipeline currently used to transport crude oil. The provided information and alignment of the pipeline correlates with previous research (URS #15) passing beneath the channel, with Plains as the current owner.

Plains also provided information for *Line 006A* (Response #11). The pipeline is an inactive 8" carbon steel pipeline that was used to transport crude oil. The provided specifications for the pipeline compare with previous research (URS #22), with Plains as the current owner. However, the pipeline alignment obtained from the Shapefiles provided by Plains differs from the alignment reported in the Interim Pipeline Assessment. Previous research has shown the pipeline crossing the Dominguez Channel at the north side of the Carson Street Bridge (Figure 2), whereas the Shapefile shows the pipeline crossing beneath the Carson Street Bridge (Figure 3).

Plains has reportedly owned the pipelines since 2006. From 1999 to 2006, ownership is reported as Pacific Pipeline System, LLC. Prior to 1999, ownership is reported as ARCO/BP.

5.7 RESPONSE #12—#15 (BP)

Information provided by BP Pipelines (North America), Inc. (BP) includes *Line 211* (Response #12), *Line 1R* (Response #13), *Line 1* (aka R266-1) (Response #14), and *Line 6* (aka R66-6) (Response #15).

Line 211 (Response #12) is an active 12" carbon steel pipeline that originally transported crude oil and since 2000 has been transporting natural gas. The pipeline specifications correlate with previous research (URS #23), with ownership by ARCO/BP since 1994. The portion of pipeline alignment from Shapefiles provided by BP differs from AECOM's² exhibit (part of BP submission) and previous research; the discrepancy noted is the section of pipe beneath Carson Street. Previous research indicated an abandoned segment of pipeline (URS #26) that was rerouted to its current location of Response #12; however, no mention of this abandonment could be found in the BP submission.

-

² Atlantic Richfield Company is the entity that manages remediation activities for BP, who in turn obtained petroleum forensics review services from AECOM.

According to BP, Line 1R (Response #13) is an abandoned 10" carbon steel pipeline that once transported crude oil. BP also stated in their notes that "1R refers to the portion of Line 1 that had to be replaced and rerouted in 1963 due to the widening of the Dominguez Channel. 1R also includes the remainder of the line within the one-mile radius. 1R was subsequently abandoned in 1994 due to the Northridge earthquake. It was subsequently purged with Nitrogen" (BP Submission 2012). A Shapefile for the pipeline alignment was not provided by BP. However, AECOM's exhibit and previous research show Line 211 and Line 1R along parallel alignments. The pipeline specifications correlate with previous research (URS #21), with ownership by ARCO/BP since 1994.

According to BP, *Line 1* (aka *R266-1*) (Response #14) is an abandoned 10" carbon steel pipeline that once transported crude oil. The pipeline was reportedly abandoned in 1963 due to widening of the channel. A Shapefile for the pipeline alignment was not provided by BP. However, AECOM's exhibit and previous research confirm the alignment of the abandoned pipeline, which terminates at S. Edgar St. (south of I-405) to the south. In addition, the provided information correlates with previous research (URS #24), with ownership by ARCO/BP since 1994.

The portion of an 8" carbon steel pipeline identified as Line 6 (aka R266-6) (Response #15) by BP was noted as abandoned in 1963 due to widening of the channel. BP also noted that the "remainder [of the pipeline] was sold to Pacific Pipelines (Plains) in 1999" (BP Submission 2012). A Shapefile for the pipeline alignment was not provided by BP. However, AECOM's exhibit and the provided information correlates with previous research (URS #25), with ownership of the abandoned portion by BP since 2000. This pipeline appears to terminate at S. Edgar St. (south of I-405) at approximately the same location as the Plains Line 006A (Response #11), which is assumed to be the "remainder" of the pipeline south of that location.

5.8 RESPONSE #16 (CONOCOPHILLIPS)

ConocoPhillips Company (ConocoPhillips) has identified Crimson as the current owner of *Line* 700A2-001 (Dominguez Estates Portion of Norwalk Trunk Line) (Response #16). As described earlier, it is reasonable to conclude that Response #07, Response #08, and Response #16 are referring to the same 6" *Union Oil* pipeline. According to previous research, the 6" *Union Oil* pipeline (previously noted as two pipelines URS #01 and URS #03) was sold to Tosco³ in 1997 and then to Crimson in 2008.

5.9 RESPONSE #17 (TESORO)

Based on submittals by Tesoro Corporation (Tesoro), the *Carson Plant Line #21* (Response #17) is an active 8" carbon steel pipeline that is used to transport jet fuel. Based on information provided by Shell (Response #03) it is reasonable to conclude that Response #03 and Response #17 are the same 8" pipeline. The provided information and alignment of the pipeline correlates with previous research (URS #19), owned by Tesoro since 2007 and previously owned by Shell since circa 1975.

-

³ Tosco merged into Phillips Petroleum in 2001, and Conoco and Phillips subsequently merged on August 30, 2002 to become ConocoPhillips.

Presented in this Pipeline Assessment Update are the findings incorporated from an earlier Pipeline Assessment Interim Report dated December 8, 2011, along with the findings from recent submittals by pipeline owners and operators that responded to a December 13, 2011 Order by the LARWQCB for additional information on pipeline operations. The Pipeline Assessment Interim Report included information on 27 pipelines (URS #01 to URS #27) with reported ownerships by ConocoPhillips, Crimson, Shell, BP, Plains and APCI. There were 17 company responses (Response#01 to Response#17) provided by APCI, Shell, ExxonMobil, Crimson, Chevron, Plains, BP, ConocoPhillips, and Tesoro for 15 of the pipelines (URS #01, URS #02, URS #03, URS #10, URS #15, URS #17, URS #18, URS #19, URS #20, URS #21, URS #22, URS #23, URS #24, URS #25, and URS #27) located within the Pipeline Assessment area. No new pipelines were identified within this area, but there were several differences observed from the earlier pipeline descriptions.

Some major differences from what was initially described in the Pipeline Assessment Interim Report are as follows:

- A 4" abandoned pipeline (and possibly a 6" abandoned pipeline) that was owned by Shell (URS #17) was reported to carry gasoline and crossed the Dominguez Channel south of Perry St. Additional information obtained from LACDPW indicates that the pipeline likely crossed the Dominguez Channel aboveground on a "utility bridge" and not beneath the channel. Therefore, the Shell pipeline likely did not exist beneath the channel where LNAPL has been observed.
- The pipeline Norwalk #1 Dominguez Gathering Line owned by Crimson appears to be a single pipeline that was initially identified as two pipelines (URS #01 and URS #03).
- The pipeline alignment obtained from Shapefiles provided by Plains *Line 006A* differs from the alignment reported in the Interim Pipeline Assessment. Previous research has shown the pipeline (URS #22) crossing the Dominguez Channel at the north side of the Carson Street Bridge (Figure 2), whereas the Shapefile shows the pipeline crossing beneath the Carson Street Bridge (Resp#11, Figure 3).

In addition to the above differences, many of the abandoned pipelines identified in the Pipeline Assessment Interim Report (URS #04, URS #05, URS #06, URS #08, URS #09, URS #11, URS #12, URS #13, URS #14, URS #16, and URS #26) were not addressed in the company responses.

Also, Plains reported the ownership of one active (URS #15) and one inactive (URS #22) pipeline as belonging to Plains from 2006 to present, Pacific Pipeline System from 1999 to 2006, and ARCO/BP prior to 1999. However, information regarding the historical use of these pipelines could not be found in the BP submittals. The URS#15 pipeline is buried beneath the channel where LNAPL has been observed.

The conclusions presented in this report are professional opinions based solely upon the data described herein. They are intended exclusively for the purpose outlined in this report and the location and project indicated. This report was prepared for the sole use and benefit of RELLC. The scope of services performed in execution of this Pipeline Assessment Update may not be appropriate to satisfy the needs of other users, and any use or reuse of this document or the findings, conclusions, or recommendations presented herein is at the sole risk of said user.

Given that the scope of services for this assessment was limited, and that conditions may vary between the points explored, it is possible that currently unrecognized conditions may be present within the assessment area. Should site use or conditions change, the information and conclusions in this report may no longer apply. Opinions relating to pipeline conditions are limited to data obtained from this assessment and actual conditions might vary from those encountered at the times and resources where data were obtained. No express or implied representation or warranty is included or intended in this report except that the work was performed within the limits prescribed by RELLC with the customary thoroughness and competence of professionals working in the same area on similar projects.

- Air Products and Chemicals, Inc., Mobil Torrance Pipeline Project 10" H2 Pipeline Alignment Drawings 2137-A-112 and 113.
- BP Petition, 2011. A-2163(a) BP Pipelines (North America) Inc. [13267 Order Regarding Dominguez Channel Site]. May 26.
- BP Submission, 2012. Submission of Pipelines Inventory in Response to Order by LARWQCB.
- Chevron Petition, 2011. A-2163(c) Chevron Environmental Management Company [13267 Order Regarding Dominguez Channel Site] Part 1 and 2. May 26.
- City of Carson Engineering Department, Pipeline Map No. W-222.
- ConocoPhillips Petition, 2011. A-2163(b) ConocoPhillips Company [13267 Order Regarding Dominguez Channel Site] Part 1 and 2. May 26.
- C₂REM, 2001. Pipeline Abandonment Report Perry Street Investigation Shell Oil Company. November 9.
- Crimson. 2011. Response letter to Mr. Greg Bishop, LARWQCB re: Requirement for Technical Report Dominguez Channel Carson, California. May 6.
- Crimson Petition, 2011. A-2163(d) Crimson Pipeline, L.P. [13267 Order Regarding Dominguez Channel Site]. May 26.
- Harding ESE, 2002. Well Installation Work plan (For Chevron Texaco Heritage Site No. 21-1316). October 4.
- Los Angeles County Department of Public Works (LACDPW), Land Records Substructure Map No. W-222.
- Los Angeles County Department of Public Works (LACDPW) Geotechnical and Materials Engineering Division, Geology Investigations Unit, Levee Side Subdrain System Dominguez Channel Carson, California Figures 2-5.
- Los Angeles County Flood Control District (LACFCD), Dominguez Channel Wilmington Ave. To Avalon Blvd. Channel Excavation, Clay Lining and Stone Revetment Plan and Profile Sta. 318+67.78 to Sta. 329+00 Sheets 4-6.
- Mobil, 1975. Quitclaim Deed and Agreement (From Mobil to Shell). May 15.
- Montgomery Watson, 2001. Work Plan for Investigation and Remediation of Perry Street Pipeline Investigation Area, Perry Street and 215th Place, Carson, California. April 30.
- PHR Environmental Consultants, 1998. Phase I Environmental Site Assessment: Vince's Automotive Specialties 1209 East Carson Street Carson, California. June 19.
- Shell Oil, Dominguez Hill Crude Trunk Line Drawing Y-1413.
- Shell Oil, Abandoned Inter-Refinery Pipelines Wilmington & Dominguez Refineries Drawings Y-5166-H, Y-5166-J and Y-5166-K.
- Shell Oil, Ventura Product Line Drawings Y-3080 and Y-4023.

- Shell Oil, Carson Van Nuys PDX Line 6" Product Line D.W.P. R/W Alignment Drawing Y-3085.
- Shell Submission, 2012. Submission of Pipelines Inventory in Response to Order by LARWOCB.
- Tesoro Petition, 2011. A-2163(e) Chevron Environmental Management Company [13267 Order Regarding Dominguez Channel Site] Part 1, 2 and 3. May 26.
- Unocal, 2001. Response Letter to Ms. Wendy Liu, LARWQCB re: Tosco Perry Street Pipeline Request for Pipeline Information. November 7.
- U.S. Department of Transportation Pipeline and Hazardous Materials Safety Administration (PHMSA), *National Pipeline Mapping System (NPMS)*, *Public Map Viewer*.
- URS, 2011. Light Non-Aqueous Phase Liquid Release Assessment Report. Water Code Section 13267 Order Dated May 26, 2011, Requiring Technical Reports for Dominguez Channel Site, South of Carson Street, Carson, Los Angeles County. October 20.
- Western Oil & Gas Association (WOGA), Long Beach Wilmington harbor Area Oil Handling Facility Map.

Tables

TABLE I PIPELINE ASSESSMENT DATA MATRIX Obsember 8, 2011 Submittal)
Dominguez Channel South of Catron Street Carton, California (Page 1 of 8)

Note: Plant of the light of the last of the section	***************************************	The first part of the property
	Machine Carlo	A control of the first broad high strained by the wild in the wild in the wild be a control of the wild by the wil
,,,,,,,,,,,,,,,,,,,,,,,,,,,,,,,,,,,,,,		the first in a cold from the character of the control of the contr
-	- Company	
	Till the state of	Total Control
	Surface (Clived in Eutraliae Abinata	Control of the second of the s
	Thin i'm bed	
		Ownerships
1		The state of the s

TABLE I DATA MATRIX
PIPELINE ASSESSMENT DATA MATRIX
(December R. 2011 Submitted)
Dominguez Channel South of Carson Street
Carson, California
(Page 2018)

Note: Pipelines of Hightighted Rows are further addressed in Table 2	Notes	The pipeline was constructed in October 1928 and the length of the pipeline is approximately 2.8 miles (14,784 ft).	The pipeline was constructed in February 1953.	The pipeline was constructed in August 1942 and the length of the pipeline is approximately 2.8 miles (14,784 ft).	The proposed 12' pipeline was to be 11.5 miles [60,720 ft] long. According to Pipeline Abandonment Report [C,REM 2001], the pipeline was never constructed and field observations confirmed the absence of the pipeline.
Note: Pipe	References	1) LACDOW, Land Records Substructure Map No. W-222. 2) LACDOW, Levee Side Subdrain System Dominguez. Clamma, Figure 2. 3) Air Products and Chemicals, Mobil Torrance Pipeline. Project, "U. H. Pipeline Majerment Daving 213.7—113. 4) Well installation Work Plan (for Chevron Texaco Heritage Site No. 21-1316) Plate No. 4 (Harding ESE 2002). 5) Pipeline Abandonment Report (Perry Street Investigation, Shell oil Company) (C,REM 2001).	The pipeline which travels 1) LACDPW, Land Records Substructure Map No. W-222. within Ferry St and Care 2) LACDPW, Leves Side Subdain System Dominguez with Farmer Stranger Channel roses beneath channel Figure 2. Dominguez Channel near the 3) Shell Oil, Abandoneria Inter-Refinery Pipelines, Wilmington northerly, edge of the Cooper Stranger Sequence Drawings V-5166-1 and v-5 bridge and continues into 5156-6. Recreation Road. A) Air Potentiace Medical Medical Channels, Mobil Torance Pipeline Propelline Propellin	1) LACDPW, Land Records Substructure Map No. W-222. 2) LACDPW, Levee Side Substructure Map No. W-222. 3) Shell Oil, Abandoned Inter-Refinery Pipelines, Wilmington & Dominguez Refineries Drawings Y-5166-1, Y-5166-1 and Y-5166-2, Anniques Refineries Drawings Y-5166-1, A-7-5166-1 and Y-5166-2, Anniques Refineries Drawings Y-5166-1 and Y-5166-2, Anniques Refineries Drawings S137-A-133. 5) Newl Installation Work Plan (for Chevron Teasco Heritage Site No. 1-3.1319) plate, All Harding ESE 2002). 6) Pipeline Abandoment Report (Perry Street Investigation, Shell Oil Company) (C,REM 2001).	The proposed ppeline was to 11 LACDPW, Land Records Substructure Map No. W-222. Be constructed between the 2.) Pipeline Abandonment Report (Perry Street Torrance Synthetic Rubber Investigation, Shell Oil Company) (C,RBM 2001). Plant and Mormon Island.
	Pipeline Route	The pipeline travels within Perry's at an Garson's then crosses beneath the Dominguez Channel near the Dominguez Channel near the highest and continues into Recreation Road. The overall inter-refinery pipeline operated between the Dominguez Refinery and the Dominguez Refinery and the Dominguez Refinery and the Milmington Refinery.	The pipeline which travels within Ferry St and Carson St. then crosses beneath Dominizers Channel near the northering edge of the Carson Stronge and continues into Recreation Road. The overall inter-refinery pipeline operated between the Dominiques Refinery and the Wilmington Refinery and the Wilmington Refinery.	The pipeline travels within Pear yis and Carson St, then crosses beneath Johninguez. Channal near the northerly edge of the Carson St bridge and continues nico. Recreation Road. The operall inter-refinery pipeline operated between the Dominguez Refinery and the Ominguez Refinery and the Willmington Refinery.	The proposed pipeline was to be constructed between the Torrance Synthetic Rubber Plant and Mormon Island.
(Page 2 of 8)	Pipeline Status	LACDPW, Land Records Substructure Map No. W-222 shows the pipeline as abandoned in August 1973. Pipeline Abandonment Report (C,REM 2001) shows the pipeline as abandoned in April 1971.	LACDPW, Land Records Substructure Map No. W-222 shows the pipeline as abandoned in August 1973. Pipeline Abandonment Report (C,REM 2001) shows the pipeline as abandoned in April 1971.	LACDPW, Land Records Substructure Map No. W-222 shows the pipeline as abandoned in August 1973. Pipeline Abandonment Report (C,REM 2001) shows the pipeline as abandoned in April 1971.	LACDPW, Land Records Substructure Map No. W.222 shows the pipeline alignment. Pipeline Abandonment Report (C,REM 2001) states that the pipeline was never constructed.
	Contact				
	Product	Gasoline		Het Oil	Butadiene
		8' Shell OJ, No. 1 Gasoline Line, the Dominguez Fuel Line and 8' Equilon	12' Shel Ol, No. 17 S.R. Residue Une and 12' Equilon	12" Shell Ol, No. 15 Hot Oll	12" Shell Oil Butadlene Pipeline
	Size (Inches) and Material	os Skeel	12" Steel	12" Steel	12"
	Owner (see notes)	Sheil	sheil	Shell	Shell
	OSFM ID	X V	N.	¥	Not Installed
	URS 1D	8	00	9 .	00

PPELINE ASSENREY TOTAL MATRIX (December 8, 2011 Submittal)
Dominguez Channel South of Carson Street
Changes And Andrew Changes And Andrew Galifornia

Note: Pipelines of Highlighled Rows are further addressed in Table 2	Notes	The replacement pipeline segment within P arry St.	The overall pipeline was constructed in November 17th over the critical size and joins the original of Dominique Hill Tuel Line (see URSITO) at the intersection of Perry St and Carson St. According to Pipeline Abandonment Report According to Pipeline within Perry St was possibly abandoned and replaced by a new of Dominiquez Hill Feel Line (see USSIOS) due to conflict with potential future development and to facilitate pipeline maintenance.	The coveral in pipelins in visis constructed in November 1935
lines of Highlighled R			The overall pipeli 1938 and loms th line (see 16%10). In and Carson St. According to Pipe (ARM 2003), the Perry St was possi- a new 6" Doming due to conflict will and to facilitate	
Note: Pipe	References	The segment of pass-through 1) LACDPW, Land Records Substructure Map No. W-222. ppeline (within Forty St. 2) Well Installation Work Plan (for Chench Tozsco Heritage) with the continuent of Steek 0. 21-315 (b) Plate No. 4 (Hadding ESE 2002). the 6" Domingues Hill Fred 3) Ppeline Abandonment Report (Perry Street Investigation, Item express the morning plant of the street of the street investigation, Item (Company) (CARM 2001). (see UKSi69). The commental Steek Assessment Vince's Alternative Specialists. 1209 Sast Carson Street, Carson, eastern stippeline operated against the intersection of Perry St. then offers of the intersection of Perry St. then offers of the intersection of Perry St. the neveral policies operated between the Dominguez Hills Production fields and/or rangoot locales to either rangoot locales rangoot locales rangoot locales rangoot locales rango	1) LACIDPW, Land Records Substructure Map No. W-222. The overall pipeline was constructed in November 1415. 13.8 bell Oil, Dominguez Hill Crude Trunk Line Drawing Y- 1398 and for she or egible 70 Dominguez Hill Crude Trunk Line (Lee URS47.0) at the intersection of Perry St 141. 13.8 bell Oil, Abandoned Inter-Refinery Wilmy Perry St 141. 13.8 bell Oil, Abandoned Inter-Refinery Hill Crude Trunk Line (Lee URS47.0) at the intersection of Perry St 156.4. 13.8 bell Oil, Abandoned Inter-Refinery EE, 2002. 13.9 Refiner Abandonment Report (Levon Toaco Heritage (LyRRA OX)). 14.4 bell Crude Trunk Line (Levon Toaco Heritage) (LyRRA OX). 15.9 Refiner Abandonment Report (Perry Street Investigation, a new 6" Dominguez Hill Ene Une Gee URS40.0) 16.9 Read Environmental Ste Assessment Vince's and to facilitate pipeline maintenance. 17.8 Carrier Line Lybra Comminguez Hill Ene Une Gee URS40.0 18.1 According to Pipeline Abandonment Report (Levon Toaco Heritage) (LyRRA OX). 18.2 According to Pipeline Abandonment Report (Levon Toaco Heritage) (LyRRA OX). 19.3 Pepeline Abandonmental Great Arrange Trank Line (Levon Toaco Heritage) (LyRRA OX). 19.4 According to Pipeline Abandonment Report (Levon Toaco Heritage) (LyRRA OX). 19.5 Pepeline Abandonment Report (Levon Toaco Heritage) (LyRRA OX). 19.5 Pepeline Abandonment Report (Levon Toaco Heritage) (LyRRA OX). 19.5 Pepeline Abandonment Report (Loren) (Loren Toaco Toaco Heritage) (LyRRA OX). 19.5 Pepeline Abandonment Report (Loren Toaco To	1) LCDBW. Land Records Substructure Map No. W-222. 2) LGCDBW. Leves Side subclain System Dominguez. (Listance), Eguinz. 3) Shell Oll, Dominguez Hill Crode Trank Line Drowing Y. 1413. 3) Shell Oll, Abantoned Inter-Redinery Pipelines. Wilmington & Dominguez Refineries; Drowings-V5166-Hu 7-5166-J and Y-7166-K. 5) Air Products and Chemicals, Mobil fornance Pipeline Products and Chemicals, Mobil fornance Pipeline Polysie List. If YEI Delburghilmont Plenot (Berry Street Livestigation). Bird Oil Company) (CREM 2001). 3) Phase Is fiviorometric Light Assessment Vines's Automotive Specialistics, 2529 Early Carlon Street. Cellorinia (PHR Environmental Consultants 1398).
	Pipeline Route	The segment of pass-through public within Perry 5 in public within Perry 5 in public was replacement for the 60 work as replacement for the 60 work and within Perry 55 (see UKS109). The replacement pipeline Perry 55, then pins the original for Perry 54, then pins the pins seed of Perry 54, then pins the pins seed or per visit of Perry 54, then pins the pins the pins seed of Perry 54, then pins the pins the pins seed of Perry 54, then pins the pi	The segment of pass-through plottle within Perry St. obmittees of the segment within Perry St. obmittees that III Fuel Line University of (see UNS00). The overall pipeline operated between the Dominguez Hills production fields and/or tramport locales to either bifurcated refinery complex.	The pass-through pipeline starts intersection of the replaced or borningues. In the replaced or borningues (MSAO) at the intersection of their consecution field and or transport localies to either production field and or transport localies field and or tr
(Page 3 of 8)	Pipeline Status	LACIPW, Land Records Substructure Map No. W-222 shows the pipeline as abandoned in August 1973. Pipeline Abandonment Report (C,REM 2001) shows the pipeline as abandoned in April 1971.	LACIDW, Land Records Substructure Map No. W-222 shows the pipeline as abandoned in May 12962. Ripeline Abandonment Report (C,REM 2001) shows the pipeline as abandoned in June 1962.	LACDPW, Land Records Substructure Map No: W-722 shows the pipeline as thandoned in August 1973. Pipeline Abandonment Report (CateM-2003) Shows the pipeline as abandoned in April 1971.
	Contact			
	Product	Crude Oil	Crude Oll	Crose Oil
	Pipeline ID Used in Reference Materials	6" shell oil and 6" Dominguez Hill Fuel lune (Seginent located within Perry St only)	6" shell oil and 6" Dominback HIF Let Line (plefine segment being replaced located within Perry St only)	e'stellon! o''Domingues'
	Size (inches) and Material	- See	e Steel	S. C.
	Owner (see notes)	Shell	Shell	The state of the s
	OSFM ID	Y Z	ď Ž	S 111 1
	URS ID	8 0	8	9

PPPELINE ASSESSMENT DATA MATRIX
(December 8, 2011 Submittal)
Dominguez Channel South of Carson Street
Carson, California
(Page 4 of 9)

Nr.				
Note: Pipelines of Highlighted Rows are further addressed in Table	Notes	The replacement pipeline segment within Perry St only was constructed in June 1962.	The overall pipeline was constructed in Mar 1927 and and joins the original d"Ventura Gas Line (see UISASI 3): Ascording to Pipeline Abandonment Report (C,REM 2001) the portion of the pipeline within Perry 5 two sosibly bandoned and replaced by a new d"Ventura Line (see UESSI 1) due to conflict with potential future development and to facilitate pipeline maintenance.	The pipeline was constructed in March 1927.
Note: Pipeli	References	1) LACDPW, Land Records Substructure Map No. W-222. 2) Sale Oil, Ventura Product Line Darwing: 74-403. 3) Well installation Work Plan (for Chevron Texaco Heritage Sise No. 2.1-1316) Plate No. 4 (Harding ESE 2002). 4) Pipeline Abandonment Report (Perry Street Investigation, Shell Oil Company) (CARM 2001). 5) Phase Environmental Site Assessment: Vince's Authornovie-specialities, 1209 Est Corson Street, Carson, California (PHR Environmental Consultants 1998).	The segment of pass-through 1) LACDPW, Land Records Substructure Map No. W-222. The overa pipeline (with) Perry \$? 1 2) Work plan (for Arevorn Teach Perringe, and alfolina long) when the segment only was the long Land plan (Desta) Perry Street Investigation, Carson St. Wentura Gas Line segment 4) Pheline Abandonment Report (Perry Street Investigation, Carson St. within Perry St (see URSH1). Site of 10 Company) (CAREM 201). Site overall pipeline operated Automotive Specialites, 1209 East Carson Street, Carson, (CAREM 201) East transport locales to either the Dominguez Hills California (PMR Environmental Consultants 1998). Perry St w production fields and/or conflict w bifurcated refinery complex.	1) LCDPW, Land Records Substructure Map No. W-222. 2) LCDPW, Leve Side Subdrain System Dominguez (Channel, Figure 2. 3) Shell Oil, Ventura Ponted Line Daving V-4023. 4) Ail Products and Chemicals, Mobil Torranch 1970-94. 10' Ho Pipeline Alignment Drawings 1337-A-113. 5) Pipeline Abandonment Report (Perry Street Investigation, Shell Oil Company) (C,REM 2001). 6) Phase I: Environmental Sice Assessment: Vince's Automotive Specialities, 1209 East Carson Street, Carson, California (PMR Environmental Consultants 1998).
	Pipeline Route	The segment of pass-through pipeline within Ferry St. 9001 was a replacement for the 4" ventura Gas Line esement within Perry St. 600 (18512), the replacement in 1916-1916 segment twentures along the eastern side of Perry St. it then joins the original 4" ventura Gas Line (see USS13) at the control of Perry St and Carson St. The overall pipeline operated between the Dominguez Hills between the Dominguez Hills between the Dominguez Hills between the Dominguez Hills transport locales to either bifurcated refinery complex.	The segment of pass-through pipeline (which nevry 51 moily was replaced by the 62 wenture Gas Line segment within Perry 51 (see UR5811). The overall pipeline operated between the Domingue Hills production fields and/or transport locales to either bifurcated refinery complex.	The pass-through pipeline starts at the intersection of the replaced of ventura case intersection of the replaced of ventura case intersection of perry Stand Carson St, then crosses the bominguez Channel and Carson St bridge and continues into Recreation Road. The overall pipeline operated between the Dominguez Hills production fields and/or transport locales to either bildirected refinery complex.
(Page 4 of 8)	Pipeline Status	LACDPW, Land Records Substructure Map No. W-222 shows the pipeline as abandoned in August 1973. Pipeline Abandonment Report (C ₂ REM 2001) shows the pipeline as abandoned in April 1971.	Pipeline Abandonment Report (C _r REM 2001) shows the pipeline as abandoned in June 1962.	LACDPW, Land Records Substructure Map No. W-222 shows the pipeline as abandoned in August 1973. Pipeline Abandonment Report (C ₂ REM 2001) shows the pipeline as abandoned in April 1971.
	Contact			
	Product	Gasoline	Gasoline	Gasoline
	Pipeline ID Used in Reference Materials	G" Shell Oil and G" Ventura Gas Une (Replacement pipeline segment located vithin Perry St only).	4"Ventura Gos Line (Pipeline segment being replaced coated villin Perry St only)	4" Shell Ol, 4" Shell Ol, 4" Shell Ol, 4" Shell Ol, 4" Equion Une and 4" Equion
	Size (inches) and Material	0-3 Steel	4" Steel	4" Steel
	Owner (see notes)	Shell	Sheil	Shell
	OSFM ID	₹	₹ Z	Z Z
	URS ID	n ·	12	13

TABLE I DATA MATRIX
OBseember 8, 2011 Submittal)
Dominguez Channel South of Carion Street
Carson, California
(Page's of 8)

sed in Table 2		926 and reely 2.8	ined.	only Is I Kaco (Harding	and Shell, a valiny ye duting yetar than yeta
are further addres	Notes	line is approxim:	current owners current owners ping System has operator, alon and Reme and System of System ories Coude.	ment of pipeline PW, Land Recors W-222 and Wel (for Chevron Te 316) Plate No. 4	is from LOCED the band of the channel of the bandened is a bandened in the lefter was remit
Note: Pipelines of Highlighted Rows are further addressed in Table		The pipeline was constructed in May 1926 and the tength of the pipeline is approximately 2.8 miles {14,784 ft}.	1) LACIPWI, Land Records Substructure Map No. W-222. Office of the State Fire Masshall has Plaine All American listed as the current cowner. Charmol, Figure 2. Charmol, Figure 3. Shell Oll, Abandoned Inter-Refinery Plediese, Whilmington Mational Plediese Mapping System has Poulfic & Domington Refinery Plediese, Whilmington Mational Plediese Mapping System bas Poulfic & Domington Refinery Plediese, Whilmington Mational Plediese Mapping System bas Poulfic & Domington Refinery Plediese, Whilmington Mational Plediese Mational Registers and Remediation of Pleary Street Plediese System Street Street Plediese Mation Registers and Remediation of Pleary Street Plediese Mation Education Area System Plediese System Street Plediese Mation Registers and Remediation of Pleary Street Plediese Investigation Area System Plediese Mation Remediation of Pleary Street Investigation Area Montgonery Wetson 30 Neel Investigation Area Montgonery Wetson 30 Neel Investigation Area Montgonery Wetson 31 Plediese Mation Letewood Office 52 Net Investigation Area Marshal Letewood Office 53 Net Investigation Area Marshall Letewood Office 54 Net Investigation Area Marshall Letewood Office 55 Net Investigation Area Marshall Letewood Office 56 Net Investigation Area Marshall Letewood Office 57 Net Investigation Area Marshall Letewood Office 58 Net Investigation Area Marshall Letewood Office 58 Net Investigation Area Marshall Letewood Office 59 Net Investigation Area Marshall Letewood Office 50 Net Investigation Area Marshall Letewood Office 50 Net Investigation Area Marshall Letewood Office	References to this segment of pipeline enty appeared in the LACDPW, Land Records Substructure map no. ALZZ and Well installation Work Plan (for Chevon Teaco Herbage Site No. 21-1315) Plate No. 4 (Harding ES 2002).	According to genuments found MACD and Shell, these pipelines, crossed the channel on a tuliny bridge and were not buried beneath the channel and, the pipelines were abantened to face than 1950, when the utility bridge was removed.
ite: Pipelines of			22. nington 1 and Y- nigton eritage eritage son getton,		ent and and
N		tem Domingue. With The The The The The The The The The Th	ure Map No: Wetern Comingues Step H, V Ppelines, Will Pp.	ure Map No. W- revron Texaco F ig ESE 2002).	tem Domingues integres and Stone Reveal and Line Drawing 748745, mink Line Drawing Y-4023. The stone Reveal and Reveal and Line Comments of the Ferman and Line Comments of the Comments of the Reveal and Line Comments and Line Comments of the Comment
	References	icods Substruct te Subdrain Sys ted Inter-Refine ties Drawings Y. hemicals, Mobl ne Aligmment D ne Aligmment O ne Aligmment O ne Aligment O to Sys to	ords, Substruct the Substruct ted inter-Refine the Drawing, Y. Association, to Military and the Substruction of the Substruction and Report is substruction and Report is fire Narrish II. Fire Narrish II.	ords Substruct ork Plan (for C	ie Subdrain Sys actionne (Will Ron, Clev Linins 318-67, 78 to S 318-67, 78 to S 318-67
		11 LACOPW, Land Records Substructure Map No. W-222. 21 LACOPW, Leves Side Subdrain System Dominguez 22 Manne I Figure Side Subdrain System Dominguez 3) Shell Oil, Abandoned Inter-Refinery Pipelines, Wilmington 8 Dominguez Refineries Drawings (*5166+1, V-5166-1 and Y- 15166-K. 4) Air Products and Chemicals, Mobil Torrance Pipeline Project, 10'14, Pipeline Alignment Downing 2137-A-113. 5) Well Installation Work Pan (For Chewon Per Charles 15 Mell Installation Work Pan (For Chewon Per Charles) 16) Pipeline Abandonment Report (Forty Street Investigation, Shell Oll Company) (CARRA 2001). 7) Phase I Environmental Site Assessment: Vince's Automotive Specialites, 1206 Est Carson Street, Carson, California (PHR Environmental Consultants 1998).	1) LACIDW, Land Records, Substructure Map No. W-222. 2) LACODW, Tower Side Substructure Map No. W-222. 3) Stell Distures. 3) Shell Distures. 3) Shell Distures and Land Refinery Phelines, Wilmington Schenderics Deswins S-8156-H, V-3166-J and Y-616-H, Wester, Disturbing Schender, Disturbing Schender, Disturbing Schender, Disturbing Schender, Wilmington Harbor Area Ol Handing Eacility Map. 5) Well installation, Work: Plant frex Chervon Teaco berlange. Site No. 21-131 G) Pleate No. 4, Handing Est. 2002; North Shaff Common, Calculation Pressing Store (Northsonery Wastson Store). Pheline Abandonment Report (Perry Street Investigation and Schendinson Office. 5) Nebeline Abandonment Report (Perry Street Investigation, 1916) Office of the State Bre Manchal, Lakewood Office. 9) Netional Pleeline Mapping System Public Map Viewer.	References of the segment of 1) LACOPW, Land Records Substructure Map No. W-222. pipeline appears only at the 2) Well Installation Work Plan (for Chevron Texaco Heritage intersection of Perry St and Site No. 21-1316) Plate No. 4 (Harding ESE 2002). Carson St.	1) LOCADW, Levees de Suisdain System Dominguez Channa, Pigure 3. 2) LACCO, Cominguez Channe, Wilmington Ave. To Avalon Boat Channe Exercation, Girl Linnig and stone Receivered Boat Channel Exercation, Girl Linnig and stone Receivered Boat and profile, Sta. 313447,28 to Sta. 32940, Sheet 6. 3) Air Pootuct and Channels Skillodi Channe Pipeline Project. Lot 14, Pipeline A girment Drawing 21344,112. 4) Shell Oil, Dominguez Hill Crade Trank Line Drawing 21344,112. 5) Shell Oil, Vernitras Products Line Drawing 24,0023. 6) LACCO Permit and Campeliton Adice for the removal of a 'talkiy bridge' list south of Garnon Street. 2) Shell Oil Company Jetter addressed to LACCO confirming removal of a 'pipeline crossing' Just south of Carson Street.
			e it, them and r St. on El on El and and and and and and and and and	gment of 1) LA y at the 2) W. St and Site r	the dat
	Pipeline Route	The abandoned gasoline pipeline travels within Perry 2 and Carson 5, then crosses beneath the Dominguez Channel near the Dominguez Channel near the Complete and continues into Recreation Road. The inter-relinery pipeline operated between the Dominguez Refinery and the Wilmington Refinery.	The active of pipeline travels within Perry S. Hear crosses beneath the Sp. Hear Construct Channel and controllers for the Construct Channel and controllers for the Coveral pipeline operated for the Coveral pipeline operated by Alembery. EXCOL/Anelly Cherron Electron P. Exercited, Compose Philips EXCOL/Anelly Cherron Electron P. Exercited, Compose Philips For Construction and Construction an	References of the se pipeline appears only intersection of Perry Carson St.	The shadning pipelines structures in a north-south direction. The portion of the pipeline-crossing the pointines crossing the been removed and caped alone of hidden of the channel. The southerty portion of the pipelines confinues into leaders.
				e -	STO TO THE STORY OF THE STORY O
		22 shows the last state of the pipeline.	the pipelin	:22 shows the periods of the periods of the No peline as abanc	ing the Doming
(Page 5 of 8)	Pipeline Status	e Map No. W-7	(Lakewood Off	e Map No. W-2 evron Texaco H ?) shows the pi	pipelines stab
	Pipeli	ust 1973. ust 1973. nt Report (C ₂ RI) 971.	e Fre America	ds Substructur 1960. k Plan (For Che irding ESE 2003	ness stow the
		UACDPW, Land Records Substructure Map No. W 2222 shows the pipeline as abandoned in August 1872. Sipeline Abandonment Report (C,REM 2001) shows the pipeline as abandoned in April 1871.	Per-Office of the State Fire Marshalf, Lakewood Office, the pipeline is noting.	UKOPVI, Land Records Substructure Map No. W-222 shows the pipeline as abandoned in July 1960. Well installation Work Plan (For Chevron Texaco Heritage Site No. 21-1316) Plate No. 4 (Harding ESE 2002) shows the pipeline as abandoned.	The fractive and the contraction of popules as abandoned. The various references also also give the section of popules of cashigite Dominguez. Chainel as basing been tremoved and capped.
		LACD as ab Pipel	L D	as ab Well 1316	The Control of the Co
	Contact		Lotn Riflato (Bosteri eminal Mana) (GG27728:2346		
	ţ	line			
-	Product	Gasoline ne	io and		ŭ.
	Pipeline ID Used in Reference Materials	10" Shell Oil, the No. 2 Dominguez Hills Fuel Line or the Non-finished Gasoline Line and 10" Equilon	Nijeline 93 and 18" ARCO	6" Shell Oil	Section 2
.			Pipeline Pipeline		
	Size (inches) and Material	10" Steel		ů	45 and 60
	Owner (see notes)	Shell	Plans All American Pipeline	Shell .	Shell
	OSFM ID	4	100	A A	Y .
	URS ID	44	35	16	4

TABLE I PIPELINE ASSESSMENT DATA MATRIX (December 8, 2011 Submitta)
Dominguez Channel South of Carson Street Caron, California (Page 6 of 6)

		Continues and profits to the continues of the continues o	Former begins months to the Plant of the Plant of the Plant of the Conference of the	The time of his the control of the c	
	Sin harm some	The part of the control of the contr	The product through the control of t	The park is the man in a constraint of the man in the part of the man in the	The product of the control of the co
	Pipeline System	The part of the pa		The part of the board of the part of the p	The product of the control of the co
(o io nader)	Pippiline Blakas	And the state of the first of the state of t	Mile and the first transport of the confidence of the first transport of the first transpor		The product of the control of the co
	-		Total Colories Total Colories Variation V	Construction of the constr	
	####		4	A STATE OF THE STA	Distriction of the control of the co
	Figure 10 that is Reference Materials		Part Carpet State of the C		The first of the f
		- - - - -	E 23	L .	b
	a Channe	J		34 25	3
			4	100	1
į	:# 				

TABLE 1
PIPELINE ASSESSMENT DATA MATRIX
(December 8, 2011 Submitta)
Dominguez Chanel Sodu for Carson Street
Carson, California
(Page 7 of 8)

		· · · · · · · · · · · · · · · · · · ·	
The Park of California Control of California address of California	***************************************	And the state of t	
	en nannagang	The property of the control of the c	The absorber prompts are an interfered from the special construction and t
	Figure Moore	The parameter flower is a parameter of the control	The above transfer of the control of
**************************************	班位班流 地域 明清	from the state of each of the State and Space of State of	The district of the part of th
j	Cartes.	Marie aliano in Direct Version Manager paragraph and	September 1 1 1 1 1 1 1 1 1 1 1 1 1 1 1 1 1 1 1
	11114114 <u>.</u>	Constants The state of the sta	The state of the s
		Control of the contro	MACCALL BASING THE STATE OF THE
		5.	\$
	Harman Market	A Control of the Cont	a
		1	2 2
-		(A)	4a

TABLE INTO MATRIX
(December 8, 2011 Submitta)
Dominguez Channel South of Carson Street
Carson, California
(Page 8 of 8)

~	•		
Nobe: Prpelines of Haphlighted Rows are further addressed in Table 2 Notes	BP Petition (8P.2013) states that "The R-266 is a designation from the old wood, Western Oil and Gestgrade in promise of longer produced. The "Pedesignation stood for Aslantic Richfled	IBP Petiton (BP 2011) discussed pipeline 211 (URS #23), however the abandoned segment of this pipeline was not identified.	
Note: Pipeli References	The abandoned segment of 11,4CDPW, Land Records Substructure Mapp No W1222. Speling within the Charles of the Charles of the Substructure Dominguez Charles within the Charles of the Cha	1) LACIDPW, Land Records substructure Map No. W222. 2) LACIDPW, Levee Side Subdrain System Dominguez (Mannel, Figure 2. 3) Air Products and Chemicals, Mobil Torrance Pipeline Project, 10" H, Pipeline Alignment Drawing 2137-A-113. 4) Western Oil & Gas Association, Long Beach - Wilmington Harbor Area Oil Handling Facility Map. 5) BP Petition 13267 Order Regarding Dominguez Channel Site [8P 2011].	1) Air Products and Chemicals, Mobil Torrance Pipeline Project, 10' H, Pipeline Alignment Drawings 2137 A-112 and 113
Pipeline Route	_	The abandoned segment of 11 LACDPW, I pipeline within the Donninguez Channel was Channel, Figure 12 LACDPW, I per Air Product and Park II Product and Chemicia Drawing 2137-A- Harbor Area Chandon and release to pipeline is paradred and release to pite (1920 PC).	The pipeline travels in a 1) All parallel direction within the Proj. southwesterly access road of 113 the Dominguez Channel.
Pipeline Status		Abandoned portion of the Pipeline is not shown in the National Pipeline Mapping System. Mapping System. Research at the Office of the State Fire Marshal, Pipeline Safety Division idd not yield any information regarding the abandoned portion of the pipeline that is 12" in diameter at that location. All Products and Chemicals Drawing 2137.4-113 shows the pipeline as abandoned and relocated.	Air Products and Chemiela Drawings 213-75-112 and 313 short he pipelinas as stove.
Contact		-	1.00
Product	Gride service	Natural Gas	H,
Pipeline ID Used in Reference Materials	Une G, R" ARCO, g" whethfield Oil and State Got Ulture 8" Pepelins signment viltinin the Domitiquez Channel only)	12" Cheviot Hills Gas, 12" ARCO 211 and 211 Stocker Garson RE Pipeline segment within the Dominguez channel only)	APCI30"H; Pipeline
Size (inches) and Materlas		12" (0	10.
Owner (see notes)	4	å	Air Products and Chemicals
OSFM 1D	2	≨	¥2
URS ID	35		7.7

DRAFT

TABLE 2
SUBMITTED PIPELINE INFORMATION MATRIX
Dominguez Channed South of Carson Street
Cannon, California
(Page 1 of 3)

_							
Source	ison Clark, Air Products and Clemicals, APCI states, "Conner construction and maintenance records." 700 N Henry Ford Ave. 1300 S2523172 clarkji@AirProducts.com	Shell stated, "Shell Pipeline Company e LP."	Shell stated, "Tesoro."	David look class Esterpéed II. Shell stated, "Shell Peeline Company and shell of Products 15 (Shell Peeline [Low Company III.c. Operator) Company III.c. Operator) Shell Shell Peeline Company Company (Shell Shell Peeline Company (Shell Shell She	Shell stated. 'Shell Pipeline Company e Ly.'	ExonMobile stated, "Urawing no. 4K. 15, 4K-15, 4k-17, 4k-19, & 4k-70."	Not provided
Contact	Isson Clark, Air Products and Chemicals inc. 700 N Henry Ford Ave. Wilnington, CA, 90803 (\$109 952-9172 clark)i@Air Products.com	David Usyl, Equiton Enterprise LLC Shall Shall of Products (Shall Pipeline Lty. Company LLC Operator) 2029 S. Withington Ave. Carson, CA, 90810 (310) 816-2088	Not provided, directed to contact Testro	David Lloyu, Equilon Enterprises LLC Sabell Ol Products US (Shell Pipeline Company LLC - Operator) 2094S S. Wilmington Ave. 1709-01, 2094S S. Wilmington Ave. (\$100 \$15-208 clarif]@AhiProducts.com	David Uoyil, Equilion Enterporse LLC Shake Assert Oliver Company LLC operator) Company LLC operator) Conspany LLC operator) (Grason, Av. 9980 to 1310) 816-7088	Addiano Simon, ExxonAndoli Pipeline Company 1255 I: E6681 St Cerritos, CA, 90703 (510) 212-410 addiane. salmon@exxonnobil.com	Mile Romley, Crimson Sys Selected Ave. Long Beach, CA, 3075S (\$62) 595-9463
Notes	APCT's notes stated, "This pipeline was installed by At Products and Chemistra." ADOL and has been the only courte and operation. The only product transported is clean and dry gaseous hydrogen."	Shelfs notes stated, 1997 - Abandoned segments in the Domispace Chained removed and remaining papeline ends capped on either side of channel algibit-of Way.	Not provided, directed to contact Not provided, directed to Shelfs notes stated, "sold to Texoro Contact Tecoro Shapeline, provided by Shell. This pipeline appears to but the same line persented in Response 17 (submitted by Texoro).	Shell's notes stated, "Not in service. Tool run conducted in water,"	Shall's notes stated. 1974 - Abandoned segments in the Domigous Channel removed and remaining pletion ends of performed state of remaining light of way," begreated states as discourable of pletine segment states at the southerly 800 wf of the channel and terminates at the intersection of Lauder 91. and 51 Edgar 51. Pipeline segment north of the channel was not hidisted by Shell Oil.	Conditionally interstated, "Mobile OII Corp, said Additions Simon, Examinable Pipeline to Shell hary 15, 1575. Shappines not provided the Company and Ambrilland Shappines and Parameter (A. 5070) Constitution provided pipeline alignment through (1510) 272 action controlling months of the pipeline alignment was not provided by the pipeline additional additional additional additional and an order deviced by the pipeline additional addition	Shapelies provided by Crimon. This pipeline appear to the this ame the presented in Response of Schumitted by Concorphilips). (submitted by Concorphilips).
Integrity Test Fallures	ů.	No records available	Not provided, directed to contact Tesoro	ON.	No records available	No, integrity test information up to 1975	None
Pipeline Status	Adive	Abandoned	Not provided, directed to contact Tesoro	Idle	Abandoned with section within Dominguez Chainel removed	. Плиномл	Inactive
Oxygenates	None	ž	Not provided	¥.	4 ·	None .	None .
Product	Hydrogen Gas (11 years)	Crude	Other (Lean Diethanolamine (DEA)), Jet Fuel	Other (Fat Diethanolamine (DEA), Water)	Gasoline	Amine (1949-1975)	Crude
Size (inches) and Material	E	6" - Carbon Steel	Shell stated, "12" - Carbon Steel" Tesoro petition for Line #21 identity the	2	4" - Carbon Steel	(2) 8" - Steel	6": Steel
Ownership History	1) Ar Products and Chemicals	1) Shell Oil Company (1926 to circa 1974)	1) General Petroleum (Mobbl) 1966-circa 1975 2) Sello (Olicopany (Icia 2975 co. 15/51998) 3) Feulloun Enterprises LLC (15/58 to 2/13/2003) 4) Feulloun Enterprises LLC (15/58 to 2/13/2003) 4) Feulloun Enterprises LLC das Shell Oil Products US (Sop US) (2/13/2002 to 2007) 5) 2007-50d for Tesoro	1) General Perceive (Mobility 2) 1, General Perceive (Mobility 2) 1, Shell off Company (Get 2) 37 to 1/5/599) 2) Shell off Company (Get 2) 37 to 1/5/599) 3) Equility Company (Get 2) 37 to 1/5/500) 4) Equility Company (Get 2) 1/3/500) 4) Equility Company (Get 2) 1/3/500) 5) Get 1/5/500 to Present)	1) Shell Oil Company (1926 to circa 1974)	1) Mobil GIT Copy (1990-1979) 2) Sold to Shell 5/15/1975	1) Unical (Original Owner) 1) Trace (1995) 1) Trace (1995) 4) Crimson (2008 to Present)
Current Owner	DAY	Shell	Тезого	Shell	Shell	Shell	Crimson
Information Submitted By	Air Products and Chemicals, Inc.(APCI) (information regarding the pipeline alignment was provided in an exhibit and in the Shapefiles.)	Shell Oil Products US (Shell) (Information regarding the pipoline alignment was provided in on exhibit and in the Shapefiles,)	Shell (Information regarding the pipeline oligament was provided in on exhibit and in the Shapefiles,)	Shell (Information regarding the pipeline alignment was provided in on exhibit and in the Shapefiles,)	Shell (Information regarding the pipeline olignment was provided in an exhibit and in the Shapeflies,)	ExonnAtobil Pipeline Company (ExonnAtobil) (Information regarding the pipeline olignment was provided in an exhibit only)	Crimson Pipeline, LP (crimson) (Information regarding the pipeline alignment was provided in an exhibit and in the Shapeline.)
Owner ID	Air Products and Chemicals Line #186	Dominguez Hills Crude S	Carson Plant Line #21	æ	Ventura Field to Wilmington inter- Refinery 4' Gasoline Line #13		Norwalk #1 - Dominguez Gathering
CSFM ID	Not provided	Not provided	0366	7950	Not provided R	Not provided	447
URS tD	. ,	og .	19	702			01.03
lesponse	8	8	03	8	8	8	

DRAFT

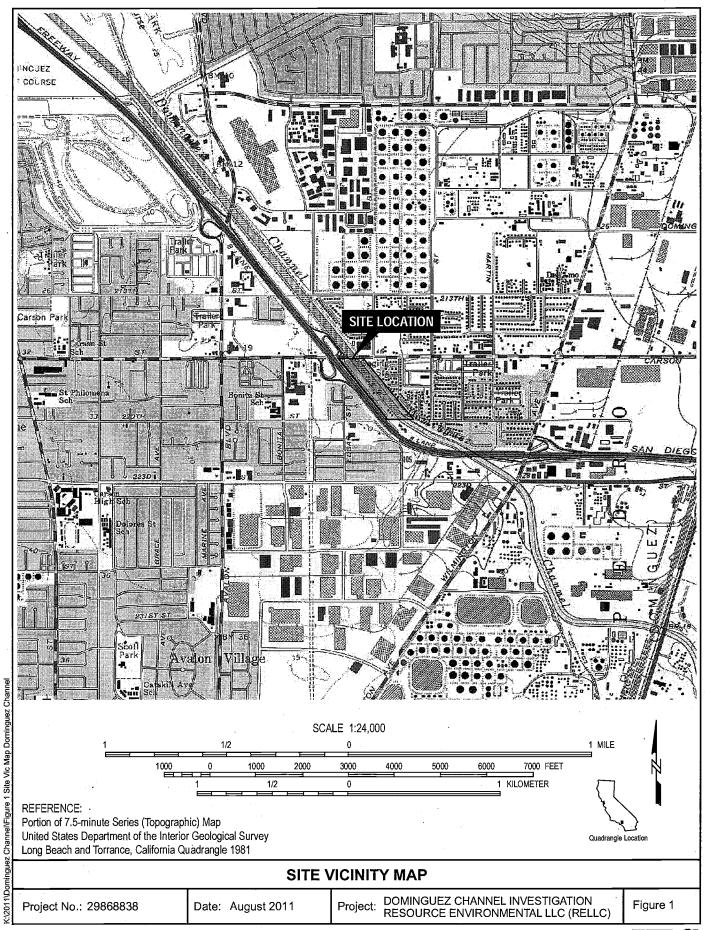
SUBMITTED PIPELINE INFORMATION MATRIX Dominguez Channel South of Carson Street Carson, California Carson, California


Source	Citiessas stated "Union Oil Company of OMATSA".	Chevon EMC stated, 'Union Oil Company of Callionia drawings DAA135 and DAA124.	Puins Alf American Pipeline satted, "Plains Pipeline Inventory Databae."	Nat provided	in practice of openines can be found on tos Angeles Thomas Guide, page 764 (or to Angeles Thomas Guide, page 764 (or to Angeles Thomas Angeles Anowa at the On Greatifical Health 200 (or to Angeles Thomas Thomas Angeles Anowa at the On Greatifical Health 200 (or to Angeles Thomas Thomas Angeles Anowa at the On Guide Angeles Anowa at the On Greatifical Health 200 (or to Angeles Anowa at the On Greatifical Health 200 (or to Angeles Anowa at the On Greatifical Health 200 (or to Angeles Anowa at the On Greatifical Health 200 (or to Angeles Anowa at the On Greatifical Health 200 (or to Angeles Anowa Angeles Anowa Angeles An
Contact	Chevon EAC stated, Unknown, but befered to be currently owned by Crimoon.	Brian "Pete" Brageron, Chevron EMC (923) 792-6539 pete bergeron@thevron.com	Ngabi Giculi, Plains Al American Ppulne (502) 728-2024 ngicubi@paalp.com	Ngiabi Gkuhi, Plains All American Pipeline (563) 728-2024 ngicuki@paalp.com	Doma M. Dieseco, BP (SEQ) 498-2202 doma.drocco@bp.com
Notes	Obserons EMCS in rides stands "All information mountains are not be best of Cheevior's current houselded is the the best of Cheevior's current houselded after a resonable inquiry and diligent search where information is a feature of the provided on information and belief. Chercon is unable to early information for periods beyond University in Chercon EMC. This pipeline Shapeflies provided by Chercon EMC. This pipeline appears to the its same line presented in Response Organization between the standard of publication of the same line presented in Response Organization by Chercon EMC. This pipeline appears to the test same line presented in Response Organization and Chercon EMC. This pipeline appears to the same line presented in Response Organization and Chercon EMC. This pipeline appears to the same line presented in Response Organization and Chercon EMC. This pipeline appears to the same line presented in Response Organization and Chercon EMC. This pipeline appears to the same line presented in Response Organization and Chercon EMC. This pipeline appears to the same line presented in Response Organization and Chercon EMC. This pipeline appears to the same line presented in Response Organization and Chercon EMC. This pipeline appears to the same line presented in Response Organization and Chercon EMC. This pipeline appears to the same line presented in Response Organization and Chercon EMC. This pipeline appears to the same line presented and Chercon EMC. This pipeline appears to the same line presented and Chercon EMC. This pipeline appears to the same line presented and the same line appears to the same line and the same	Chevote BMC's notes stated, "All information provided is to the best of Chevote's current provided as the control of the contr	\$	Pipele alignment from Shaptifle provided by plains All howers and refres from the alignment from previous research. Bereins research show pleiner consoling the Demography of Demography pleiner consoling the Demography of Demography pleiner of Carson St. Unidge (see USR23), while Plains All American Pipeline Shapelite shows it as crossing beneath the Carson St bridge.	Figuien agriment from Studient productor by popular agriculture of fifter than ACOM's earlief "produce that circular to correspond which a construction of Cason Street and the Domingue Channels within a One-Mile acide of the Intersection of Cason Street and the Domingue Channels for discussing the section of pipe Pointain Cason Street and the Domingue Channels Cason Street and Channels Cason Street and
Integrity Test Failures	No records indicating the property of the prop	No records indicating integrity test failures have been identified	_δ	Provided information unclear. Plains All American Pipeline stated.	Juli integrity tests completed in 1983, 1990, and 1982 in 1983, 1990, and 1982 in 1983, 1990, and 1982 in 1982
Pipeline Status	Chewon EM Cataled. "Lelevord to	Inactive	Active	hactive	Active
Ожувелятея	Моле	None	None	None .	Š
Product	Crude (dates	Previously used for crude then wastewater (dates unknown)	Crude Oil	Crude Oil	11 Cude (1966) 1994) J Mar (1964-1999) 3) Natural Gas (2000-Fresent)
Size (inches) and Material	6°- Steel	e"-Steel	steel	8"- Carbon Steel	12" - Carbon Steel
Swmership History	It Unlocated Company of Collifornia and its wholly owned substituty. Uncord. California Preferite Company. Uncord. California Preferite Company. The Company of Collifornia Preferite Company. The Yorkings/Concordallips (1957 to 2008)* 1) Toccoly Philipsy/Concordallips (1957 to 2008)* 1) Crimonic (2008 to present) bush Thosa of marged into Mallips Periodeum Doxi, and Conco and Philips ablesquently marged on August 30, 2002 to Descorne Concordallips, Chencon in Rollings and and Delener Rollings and Chinaco California Philips ablesquent was entered beween Concorde Philips and Crimaco California Popeline Lev. For a package of lines, including sald line on Aut. 2, 2008.* Union Oil Company of California, das Unocal marged with Chercon Corporation in 2005 and became a wholsy-counted additionary.	Unceal 10 then off Company of California and its wholly owned absidiestly, uncerd california Ppeline Company (Uniten OII Company (Uniten) and California Ppeline Campany (Uniten OII Company (Uniten OII Company (Uniten OII Company OII California Albertan a wholly palication and the Cheron Corp. and Palication And Company of California das Juneari merged with Cheron Carporation in 2005 and became a wholly-owned subsidiary.	1) ARCOVE (1) A JA ARCOVE (1) A JA ARCOVE (1) A JA ARCOVE (1) A JA ARCOVE (1) Plaint All American Pipaline (2006 Freeent)	1) Actor(let (7.1899) 2) Pacific Pipeline System, Ltc (1999-2006) 3) Plains All American Pipeline (XOOG-Present)	IP (Crison logistics) Account (Assets) A charder Hills prefine (1990-1982) A) sharcon (Assets 1982-1982) A) sharcon (Assets 1982-1982) B) sharcon (Assets 1982-1980) B) sharcon (Ass
Current Owner	Gimson		Plains All American	Plains All American	BP (Gason Logistics) Asseb)
Information Submitted By	Chevron Environmental Management Company (Chevron EMC) (Information regarding the pipcline objament was provided in the Sappelline only.)	Chevon EMC (Information regarding the pipeline olignment was provided in the Stapeffles only.)	Plains All American) LP (Plains All American) (Information regarding the pipeline alignment was provided in an exhibit and in the Shopefiles.)	Plains All American (Information regarding the pipeline oligament was provided in on exhibit and in the Shapefiles.)	Ane Popules (Nerth. Ane
, Dwner ID	6° Dominguez No. 2	of Lease to Field Dept.	to Sepulveda 16")	Line 006A	line 23.1
CSFM 1D	Not	Not provided	1103		Not
URSID	86'0	8	SI .	22	33
Response	8	8	01	=	

TABLE 2
SUBMITTED PIPELJNE INFORMATION MATRIX
Dominguez Channel South of Carson Street
Charon, California
(Page 3 of 3)

	in be found le, page 764 all pipelines based on pelline size, rent n ARCO ase) e historic is derived	n be found le page 764 le page 764 la pipelines le based on peline size, ent n ARCO ase) e historic storical	n be found le page 764 ll pipelines el based on peline size, ent n ARCO ase) e historic et storical	ase and sale 007 efine ornia 12 meeting	
Source	ing stated and greater the found on to August Thomas Guide, page 754. To construction Material of all pipelines in its assumed to the carbon steel based on age of pipeline in its assumed to the carbon steel based on age of pipelines in the carbon steel based on age of pipelines in a formed by a life of material and and the commodity, status, and current Commodities (business thousand as the cold status for the highest commodities is derived from listentical status and status of the properties of common propert files.	in stated on the state of the s	It is stated and pipelines can be found on tax August human Guide, page 78-7 Construction Material of all pipelines is assumed to the curbon steel based on age of pipelines in a submed to the curbon steel based on age of pipelines is a formation and segured to commently, status, and current commently, status, and current commently, status, and current commently, status, and current of comments from an ARCO database framen as the Guide from an ARCO database framen as the Guide from the Material Registry of the pipelines is derived from historical foun project files from project files	Conocabilitys stated. Second comments of stated. Second agreement effective \$23,7007 or second secon	. BINA
Contact	Dipona M. Billiecco, BP (SRQ, Mex.2007 doma.dflocco@bp.com	Comma M. Dijecce; BP denna direcce@bp.com	Donna M. Dillowcco, BP (562) 499-2303 donna directo@bp.com	ConocoPhilips provide the following contract: Larry Alexander, Crimson 2459 Redondo Ave. Long Beach, CA 90755	Dan Gabel, Tesoro Refining & Marketing IAN Company 1930 E. Pacfic Coast Highway Wilmington, CA 90744-2911
sanoN	I politice ignerite was develored in ACCON's southly "poleities Hastoriably or Currently Conneal by Bo o' its Affiliated Companies Within a One-Mile Nadies of the Interaction of Carson Street and the Domingout Channel. Staperfies for the pipeline alignment was not provided by B. Threetion the pipeline alignment of Une 211 with the Sasuraption of AECON's southish; that Une 81 parish et alignment of Line 211 with the Sasuraption of AECON's southish; that Une 81 parish of MECON's According to AECON's According to the Book of AECON's According to the Book of AECON's According to AECON's ACCON'S AC	Polenie agilment was dender in ACCOM's results, "Polenies Historically or Currently Gward by Bo or Its Affiliated Companies Within a One-Mila ridius of the intersection of Carson Street and the Domingout Channel. Shapefies for the pipeline alignment was not provided by Bp. Therefore the pipeline alignment Admire Eckhied Company (ARC) is the entity that manages remediation activities for gp. who in turn obtained petroleum forensics review services from ACCOM.	Pipeline ignement was depicted to ACCOM's challed "Pipelines id and produced by 80 or its Affiliated Companies Vibrian a One-hittle finding soft the intersection of Carpons Storest and the finding soft her intersection of Carpons Storest and the Domingous Channel." Shapefiles for the pipeline alignment was not provided by 81. Therefore the pipeline alignment provided by 81. Therefore the pipeline alignment software in only an approximation based on ACCOM's child, and a manage are medically actively an entry that manages remediation activelies for 89, when in turn obtained petroleum forentists review services from ACCOM.	Stapefies provided by Concue/billing. This pipelies agonated by the same line presented in Response O' (Submitted by Cimson) and Response OR (Chevron EMC).	Shapefiles provided by Tesoro. This pipeline Dan Gabe appears to be the same line presented in Response (company 03 (submitted by Sheil).
Integrity Test Failures	Hydrotested June 1982	No data svollable	Hydrotested July 1983	Records with Crimson	Not provided
Pipeline Status	Abundoned (Bestoned, "Regies to the portion (Ite 1 that had to be registed and (Ite 1 that had to be registed and whether of the Domingue (Anthone). 30 dos white the remainder of the Ite within the one-mile ordine. 18 was subsequently behanded in 1994 are to the Northridge enthquee. It was subsequently parget with Mittagen.")	Abandoned Abandoned in 1963 dee to widening of Enningues Chomel.")	Abandoned Basslerd, "Portion obondoned in Jasslerd to widering of the Forminguer Charact, Remainder sold to Peorlic Papalines (Polins) in	Inactive	Active
Oxygenates	2	ž	S Z	Records with Crimson	Not provided
Product	1) Crude (1928- 1) Abandoned (1994-Present)	1) Crude coli (1928- 1963) Abandoned (1963-Present)	8"- Carbon See 11 Coute off (1928- 1968) 1968-1969 (1968-Present)	Crude Oil	Jet Fuel
Size (inches) and Material	Sreel 2	10° - Carbon 1	- Carbon speel 1	4/6" - Steel	8" steel
Ownership History	1). Michaey (28,12-1324) 2). LA Michaey (28,12-1324) 3). Refinided of Co. (1234-1228) 4). And Co. (1565-1324) 5). Four Co. (1565-1324) 7). Four Co. (1565-1324) 7). Four Co. (1565-1324) 7). Pour Co	1) Makeya (2012-1234) 2) La Mikaya (2012-1234) 3) Rethinford (20, (1224-1238) 4) Arco (1265-1239) 4) Arco (1265-1239) 5) Fortoner (2012-1289) 6) Arco Orpaline (20, (1598-1294) 7) In (2000-Present)	It Pan Avertican Oliptici to 1928 1) Reducide Off. (1) (1928-1956) 1) Arc (1956-1979) 1) Arc (1956-1979) 1) Arc (1956-1999) 2) Arc (1966-1999) 3) Arc (1966-1999) 3) Arc (1966-1999) 1) Arc (1966-1999) 1) In (2000-Present, abundoned portion)	1) Installed in 1923 by Unocal 3) Sold from Connochhillips to Grimon in July 1, 2008 4) Union of Company of Caldenia, dub Unocal 8) Sociomenged into Phillips Petroleum in 2001, and Conoco and Phillips subsequently merged on August 30, 2002 to become Concochhillips.	Not provided
Current Owner	ap (US Pipelines)	BP (Us Pipelines)	BP (US Pipelines)	Crimson	Tesoro .
Information Submitted By	Bp Information regarding the provided in an exhibit only)	BP (Information regarding the pipeline alignment was provided in an exhibit only).	Bp (Information regarding the publishe dilgiment was provided in an exhibit only).	ConocoPhilips Company (ConocoPhilips) (Information regarding the Pipeline alignment was Provided in on exhibit and in the Shapeflee.)	Tesoro (Information regarding the pipeline allgament was provided in Shapefiles only.)
Owner ID	Jine 18	Line I (aka R266-1)		700A2-001 (Dominguez Estates Portion of Norwalk Trank Line)	Carson Plant Line #21
CSFM ID	not	Not belowided	Provided provided	Not provided	not provided
URSID	π	R	×	01,03	61
Response 1D	13	2	21	91	11

4112/2012








EXHIBIT B

Basis for Naming Responsible Parties

DRAFT June 20, 2012

Basis for Naming Responsible Parties Dominguez Channel Release, Carson, California Cleanup and Abatement Order No. R4-2012-0103

Responsible Party	Pipelines (URS ID)	Product Type	Basis for being named a Responsible Party
Chevron Environmental	01, 03	Crude Oil	Named as a successor to Union Oil Company of California and Unocal
Management Company (CEMC)			California Pipeline Company which previously owned the pipeline(s).
	02	Crude Oil; Wastewater	Named as a successor to Union Oil Company of California and Unocal
			California Pipeline Company which previously owned the pipeline.
Phillips 66	01, 03	Crude Oil	Phillips 66 is named as a successor to Tosco, Phillips Petroleum, and
			ConocoPhillips Company which previously owned the pipeline(s).
Shell Oil Products US (Shell)	04	Gasoline	Owner of inter-refinery pipeline.
	05	Unknown	Owner of inter-refinery pipeline.
	90	Hot Oil	Owner of inter-refinery pipeline.
	08, 09, 10	Crude Oil	Owner of pipeline.
	11, 12, 13, 14	Gasoline	Owner of pipelines forming a connection between Dominguez Hills
			production fields and/or bifurcated refinery complex.
	16	Unknown	Owner of pipeline.
	17	Unknown	Owner of pipeline.
	18	Amine	Owner of pipeline.
	19	Lean Diethanolamine (DEA);	Owner of pipeline.
		Jet Fuel	
	20	Fat Diethanolamine (DEA);	Owner of pipeline.
		Water	
BP p.l.c. (BP)	15	Crude Oil	Successor to Richfield Oil Company, Atlantic Richfield Company
	•		(ARCO), Four Corners Pipeline Company, and ARCO Pipeline Company,
			which formerly owned the pipeline.
	21	Crude Oil	Successor to Richfield Oil Company, Atlantic Richfield Company
			(ARCO), Four Corners Pipeline Company, and ARCO Pipeline Company,
			which formerly owned the pipeline.
	. 22	Crude Oil	Former owner of the pipeline.
	23	Crude Oil; Natural Gas	Successor to Richfield Oil Company, Cheviot Hills Pipeline Company,
			Atlantic Richfield Company (ARCO), Four Corners Pipeline Company,
			and ARCO Pipeline Company, which formerly owned the pipeline.

Basis for Naming Responsible Parties Dominguez Channel Release, Carson, California Cleanup and Abatement Order No. R4-2012-0103

Responsible Party	Pipelines (URS ID)	Product Type	Basis for being named a Responsible Party
	24	Crude Oil	Former owner of the pipeline and successor to Richfield Oil Company,
			Atlantic Richfield Company (ARCO), Four Corners Pipeline Company,
			and ARCO Pipeline Company, which formerly owned the pipeline.
	25	Crude Oil	Successor to Pan American Oil, Richfield Oil Company, Atlantic
		,	Richfield Company (ARCO), Four Corners Pipeline Company, and ARCO
			Pipeline Company, which formerly owned the pipeline.
Plains All American Pipeline, L.P.	15	Crude Oil	Owner of pipeline and parent company of Pacific Pipeline System, LLC
(Plains)			which previously owned the pipeline.
	22	Crude Oil	Owner of pipeline and parent company of Pacific Pipeline System, LLC
			which previously owned the pipeline.
	25	Crude Oil	Owner of pipeline and parent company of Pacific Pipeline System, LLC
			which previously owned the pipeline.
ExxonMobil Corporation	. 18	Amine	Named as a successor to Mobil Oil Corporation, which previously
(ExxonMobil)			owned the pipeline.
	19	Lean Diethanolamine (DEA);	Named as a successor to General Petroleum and Mobil Oil
		Jet Fuel	Corporation, which previously owned the pipeline.
,	20	Fat Diethanolamine (DEA);	Named as a successor to General Petroleum and Mobil Oil
		Water	Corporation, which previously owned the pipeline.
"URS ID" refers to a sequential pipe	line numbering sy	stem presented within Pipeline As	"URS ID" refers to a sequential pipeline numbering system presented within Pipeline Assessment Update dated April 22, 2012, prepared by URS Corporation.

URSID TETERS to a sequential piperine framine in system presented within a premise. Readers are referred to this report for additional information about each pipeline.

EXHIBIT C

General Area Around the Watson Center

GENERAL AREA AROUND THE WATSON CENTER

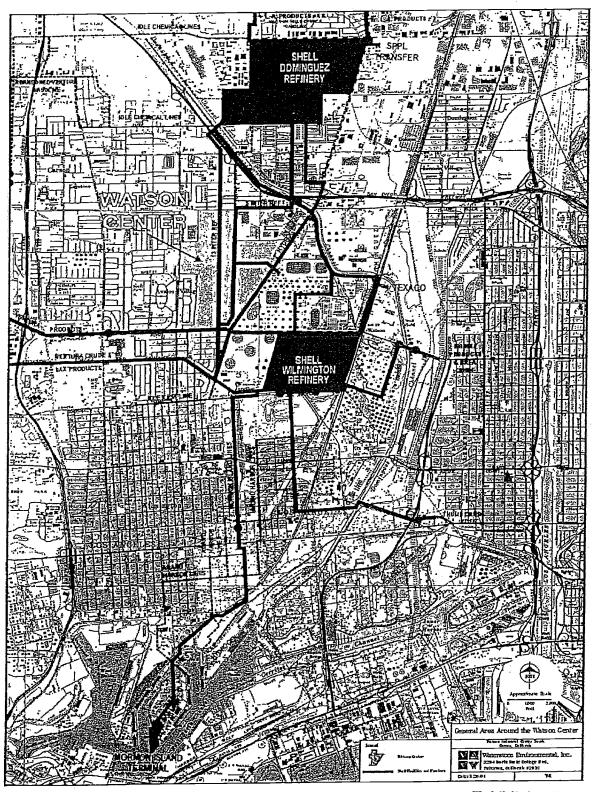


EXHIBIT D

Time Schedule

DRAFT June 20, 2012

TIME SCHEDULE CLEANUP AND ABATEMENT ORDER NO. R4-2012-0103

	Directive	Due Date
1	Submit a work plan for containment of petroleum hydrocarbons and associated wastes.	September 28, 2012
	Implement the work plan and report results in accordance with the approved work plan schedule.	To be determined
2	Submit a work plan to remove and legally dispose of petroleum hydrocarbons and associated wastes within both channel sub-drain systems.	September 28, 2012
	Implement the work plan and report results in accordance with the approved work plan schedule.	To be determined
3	Submit an Interim Remedial Action Plan (IRAP) to stop the discharge of petroleum hydrocarbons and associated wastes to the surface waters of the Dominguez Channel.	October 30, 2012
· .	Implement the IRAP work plan and report results in accordance with the approved work plan schedule.	To be determined
. 4	Develop and Update a Site Conceptual Model (SCM)	June 28, 2013 or sooner if needed to justify actions proposed in the IRAP (Directive 3)
•	Provide SCM updates in future technical reports.	To be determined
5	Complete Delineation of Wastes	
5a	Submit a Master Work Plan	September 7, 2012
5b	Submit subsequent Work Plans	To be determined
	Implement the Master Work Plan and any subsequent Work Plans and report results in accordance with the approved work plan schedule.	To be determined
6	Prepare a Human Health Risk Assessment (HHRA) if requested by the Regional Board.	To be determined
7	Conduct Remedial Action	
7a	Develop a comprehensive Remedial Action Plan (RAP)	To be determined
7b .	Submit Quarterly Remediation Progress Reports	To be determined
7c	Implement the RAP and report results in accordance with the approve work plan schedule	To be determined
7d	Submit revisions to the RAP or additional RAP(s) if required by the Regional Board	To be determined

	Directiv	/e	Due Date
8	Conduct Groundwater Mo	nitoring	
	Submit a Work Plan for gro	September 28, 2012	
	monitoring.		
	Submit an initial groundwa	January 31, 2013	
	the July to December 2012		
	Submit periodic groundwa	January 31 (each year)	
	accordance with the follow	July 31 (each year)	
	Monitoring Period	Report Due Date	
	January – June	July 31	
	July – December	January 31	
	1		

EXHIBIT E

Monitoring and Reporting Program

DRAFT June 20, 2012

MONITORING AND REPORTING PROGRAM FOR CLEANUP AND ABATEMENT ORDER NO. R4-2012-0103

This Monitoring and Reporting Program is part of Cleanup and Abatement Order (CAO) No. R4-2012-0103. Failure to comply with this program constitutes noncompliance with the CAO and California Water Code, which can result in the imposition of civil monetary liability. All sampling and analyses shall be by USEPA-approved methods or by other methods the Regional Board may approve for this project. The test methods chosen for detection of the constituents of concern shall be subject to review and concurrence by the California Regional Water Quality Control Board, Los Angeles Region (Regional Board).

Laboratory analytical reports to be included in technical reports shall contain a complete list of chemical constituents which are tested for and reported on by the testing laboratory. In addition, the reports shall include both the method detection limit and the practical quantification limit for the testing methods. All samples shall be analyzed within the allowable holding time for the method being used. All quality assurance/quality control (QA/QC) samples must be run on the same dates when samples were actually analyzed. Proper chain of custody procedures must be followed and a copy of the completed chain of custody form(s) shall be submitted within reports. All analyses must be performed by a California Department of Public Health accredited laboratory, unless otherwise approved by the Regional Board.

The Regional Board's *Quality Assurance Project Plan, September 2008*, can be used as a reference and guidance for project activities involving sample collection, handling, analysis and data reporting. The guidance is available on the Regional Board's web site at:

http://www.waterboards.ca.gov/rwqcb4/water_issues/programs/remediation/Board_SGV-SFVCleanupProgram_Sept2008_QAPP.pdf

GROUNDWATER MONITORING

To facilitate a groundwater monitoring program, the Dischargers shall submit a work plan for groundwater sampling and monitoring from all the existing shallow aquifer groundwater monitoring wells within the A- and B-zones. The work plan shall include proposed figures to be included in future groundwater monitoring reports.

After approval by the Regional Board Executive Officer, implement the work plan and report results in accordance with the Time Schedule.

REMEDIATION SYSTEMS

Reporting requirements shall be proposed within the required Interim Remedial Action Plan and any Remedial Action Plans. Reporting requirements will be evaluated by the Regional Board once the remediation methods are known.

MONITORING FREQUENCIES

Specifications in this monitoring program are subject to periodic revisions. Monitoring requirements may be modified or revised by the Executive Officer based on review of monitoring data submitted pursuant to this Order. Monitoring frequencies may be adjusted or parameters and locations removed or added by the Executive Officer if Site conditions indicate that the changes are necessary.

REPORTING REQUIREMENTS

- 1. The Dischargers shall report all monitoring data and information as specified herein and as may be approved in response to work plans submitted by the Dischargers.
- 2. The Regional Board may revise these monitoring reporting requirements or make more specific monitoring reporting requirements from time-to-time, particularly after reviewing work plans for groundwater monitoring or remedial actions.

Reports that do not comply with the Regional Board's content or reporting requirements may be rejected by the Regional Board and the Dischargers shall be deemed to be in noncompliance with the Monitoring and Reporting Program.


EXHIBIT 3



Acting Secretary for **Environmental Protection**

California Regional Water Quality Control Board Los Angeles Region

320 West Fourth Street, Suite 200, Los Angeles, California 90013 (213) 576-6600 • FAX (213) 576-6640 http://www.waterboards.ca.gov/losangeles



April 26, 2011

Mr. John Crippen Chevron Pipeline 16301 Trojan Way La Mirada, CA 90638

SUBJECT:

REQUIREMENT FOR TECHNICAL REPORT – PURSUANT TO CALIFORNIA

WATER CODE SECTION 13267 ORDER

SITE/CASE: DOMINGUEZ CHANNEL, SOUTH OF CARSON STREET

CARSON, CALIFORNIA

Dear Mr. Crippen:

The California Regional Water Quality Control Board, Los Angeles Region (Regional Board) is the public agency with primary responsibility for the protection of groundwater and surface water quality for all beneficial uses within major portions of Los Angeles and Ventura counties, including the referenced Site. To accomplish this, the Regional Board oversees the investigation and cleanup of unregulated discharges adversely affecting the State's water, authorized by the Porter-Cologne Water Quality Control Act (California Water Code [CWC], Division 7).

Since January 2011, light non-aqueous phase liquids (LNAPL) have been appearing within the Dominguez Channel in Carson, California, approximately 400 feet south of Carson Street. The petroleum product has been observed (1) entering into channel waters from sediments within the bottom of the channel and (2) within horizontal, perforated sub-drain pipe systems installed within both the west and east channel levees.

This Regional Board has been working in collaboration with other agencies, under United States Environmental Protection Agency (USEPA) lead, to facilitate the assessment and remedy of the release. As the channel owner and operator, the Los Angeles County Department of Public Works (LADPW) has been performing containment operations using booms and absorbent pads in the channel. In addition to the recovery of released product to channel waters, this Regional Board has requested that LADPW extract LNAPL from the sub-drain piping systems on both sides of the channel.

Samples of product entering channel waters from sediments in the bottom of the channel have been determined to contain primarily gasoline-range hydrocarbons, with smaller fractions of heavier-end (diesel- and oil-range) hydrocarbons. Product examined from the western sub-drain system was observed to be approximately 0.25 inch thick on one occasion with a clear and colorless appearance. Product examined from the eastern sub-drain system was observed to be dark brown to black and translucent. Based upon the variation in the visual appearance of the product, this Regional Board suspects that multiple releases of petroleum may be involved. The sources of the release have not been identified.

We have determined that, to protect the beneficial uses of the waters beneath the Site, an assessment of the full extent of impacts to the subsurface from the identified contaminants of concern is required.

Enclosed is a Regional Board Order requiring, pursuant to section 13267 of the CWC, that you complete assessments of the contaminants of concern impacting soil, soil vapor, and groundwater at the Dominguez Channel and determine the extent to which your facility may have contributed to the release.

Similar Orders are being sent to multiple suspected Responsible Parties in the vicinity of the release, including you. The attached Order includes a table that lists these parties. At your discretion, you may collaborate with some or all of the other parties to satisfy the requirements of the Order.

If you have any questions, please contact Mr. Greg Bishop at (213) 576-6727 or gbishop@waterboards.ca.gov.

Sincerely,


Samuel Unger, P.E. Executive Officer

Enclosure



California Regional Water Quality Control Board Los Angeles Region

320 West Fourth Street, Suite 200, Los Angeles, California 90013
(213) 576-6600 • FAX (213) 576-6640
http://www.waterboards.ca.gov/losangeles



REQUIREMENT TO PROVIDE A TECHNICAL REPORT ON SOIL AND GROUNDWATER INVESTIGATION (CALIFORNIA WATER CODE SECTION 132671)

DIRECTED TO "CHEVRON PIPELINE"

FORMER UNION OIL PIPELINE WITHIN PERRY STREET, BENEATH ACTIVE RV (1202 E. CARSON STREET), AND ADJACENT TO THE DOMINGUEZ CHANNEL CARSON, CALIFORNIA

You are legally obligated to respond to this Order. Please read this carefully.

Since January 2011, light non-aqueous phase liquids (LNAPL) have been appearing within the Dominguez Channel in Carson, California, approximately 400 feet south of Carson Street. The petroleum product has been observed (1) entering into channel waters from sediments within the bottom of the channel and (2) within horizontal, perforated sub-drain pipe systems installed within both the west and east channel levees.

Pursuant to section 13267(b) of the California Water Code (CWC), you are hereby directed to submit the following:

- 1. By June 8, 2011, a work plan to delineate the vertical and lateral extent of petroleum impact in the vicinity of the release. The work plan shall be prepared with the intent of determining (1) the extent of petroleum impact from the Site and (2) if your facility has contributed to the release in the Dominguez Channel. The work plan shall place an emphasis on expedient groundwater delineation but shall also include plans to delineate soil and soil gas impacts. The work plan shall propose initial sampling locations, describe proposed sampling and analytical techniques, provide a proposed timeline for activities, and include provisions for follow-up work in the event the proposed work does not sufficiently define the extent of impact.
- 2. After approval by the Regional Board Executive Officer, implement the work plan and report results in accordance with the approved work plan schedule.

¹ California Water Code section 13267 states, in part: (b)(1) In conducting an investigation..., the regional board may require that any person who has discharged, discharges, or is suspected of having discharged or, discharging, or who proposes to discharge waste within its region...shall furnish, under penalty of perjury, technical or monitoring program reports which the regional board requires. The burden, including costs, of these reports shall bear a reasonable relationship to the need for the report and the benefits to be obtained from the reports. In requiring those reports, the regional board shall provide the person with a written explanation with regard to the need for the reports, and shall identify the evidence that supports requiring that person to provide the reports.

The work plan shall be submitted via e-mail (in portable document format [pdf]) with one paper hard-copy to:

Mr. Greg Bishop, P.G.
Engineering Geologist
Regional Water Quality Control Board – Los Angeles Region
320 W. 4th Street, Los Angeles, CA 90013
(213) 576-6727
gbishop@waterboards.ca.gov

Pursuant to section 13268(b)(1) of the CWC, failure to submit the required technical or monitoring report described in paragraph 1 above may result in the imposition of civil liability penalties by the Regional Board, without further warning, of up to \$1,000 per day for each day the report is not received after the due dates.

The Regional Board needs the required information to determine (1) the extent of petroleum impact beneath and near the ongoing release within the Dominguez Channel, approximately 400 feet south of Carson Street in Carson, California and (2) whether your facility has contributed to the petroleum release.

The evidence supporting this requirement is your operation of a petroleum facility near the release site (see the attached table).

We believe that the burdens, including costs, of these reports bear a reasonable relationship to the need for the reports and the benefits to be obtained from the reports. If you disagree and have information about the burdens, including costs, of complying with these requirements, provide such information to Mr. Greg Bishop within ten days of the date of this letter so that we may reconsider the requirements.

Please note that effective immediately, the Regional Board, under the authority given by California Water Code (CWC) section 13267, subdivision (b)(1), requires you to include a perjury statement in all reports submitted under the 13267 Order. The perjury statement shall be signed by a senior authorized Chevron Company representative (not by a consultant). The perjury statement shall be in the following format:

"I, [NAME], do hereby declare, under penalty of perjury under laws of State of California, that I am [JOB TITLE] for Chevron Company, that I am authorized to attest, that veracity of the information contained in [NAME AND DATE OF THE REPORT] is true and correct, and that this declaration was executed at [PLACE], [STATE], on [DATE]."

The State Water Resources Control Board (State Water Board) adopted regulations requiring the electronic submittals of information over the Internet using the State Water Board GeoTracker data management system. You are required not only to submit hard copy reports required in this Order, but also to comply by uploading all reports and correspondence prepared to date on to the GeoTracker data management system. The text of the regulations can be found at the URL:

http://www.waterboards.ca.gov/water_issues/programs/ust/electronic_submittal.

Any person aggrieved by this action of the Regional Water Board may petition the State Water Board to review the action in accordance with Water Code section 13320 and California Code of Regulations, title 23, sections 2050 and following. The State Water Board must receive the petition by 5:00 p.m., 30 days after the date of this Order, except that if the thirtieth day following the date of this Order falls on a Saturday, Sunday, or state holiday, the petition must be received by the State Water Board by 5:00 p.m. on the next business day. Copies of the law and regulations applicable to filing petitions may be found on the Internet at:

http://www.waterboards.ca.gov/public_notices/petitions/water_quality

or will be provided upon request.

SO ORDERED.

Samuel Unger, P.E.

Executive Officer

Enclosure:

Recipients of CWC Section 13267 Orders Associated with a Petroleum Release near

Carson Street in Dominguez Channel, Carson, California, April 26, 2011

Recipients of CWC Section 13267 Orders Associated with a Petroleum Release near Carson Street in the Dominguez Channel, Carson, California April 26, 2011

Program:					806						
Regional Board Program:	Case Number	UST: 1-02903		SCP: 0490C	SCP: 0490A/0490B	SCP- 0229R		SCP: 1110A SCP: 1110B	UST: R-05994		
Sanis for Order	Dil pipeline within Perry Street, beneath Active RV, and adjacent to the nnel	76 Service Station (1025 E. Carson Street) with underground storage tanks operated at the site. Historically, free product (up to 1.28 feet) was identified beneath the since UST: +02903 High 1992. Groundwater smaples collected detected TPNg up to 640,000 µg/L, benzene UST: +0700 with no 32 0001-will, and TRA un 53 000 will.	Former Union Oil pipeline within Perry Street, beneath Active RV, and adjacent to the Dominguez Channel	arbor facility active: former petroleum, inactive	and Dominguez Channel	Pipeline corridor approximately 400 feet west of 1-405 and E. Carson Street Shell Carson Terminal (2004); Wilminston Avenue)		Former Active RV (1202 E. Carson Street) Former Humble Oil Gas Station (1216 E. Carson Street)	; Chevron facility 21-1316) with rically, a petroleum sheen has 03 foot) was identified in June e detected TPHg up to 370,000 g/L, MTBE up to 41 µg/L, and TBA	Pipelines north of Carson Street, adjacent to Dominguez Channel (oil and refined product) Product) Products Pro	Pipelines within Recreation Road
E-Mail:	crippj@chevron.com	holly.quasem@contractor.conocophilips.com	mjromley@crimsonpl.com		eugene.freed@shell.com			c/o Mr. Ron Prowell rcprowell@gmail.com		donna.dirocco@bp.com	이 가수를 받아 본 수 있는 것이 하는 것이 되었다.
Phone	5-4678	562-290-1727 hc	562-595-9463 m		90810-1039 818-991-5356		90744-2911 310-522-8602	c/o Mr. Ron Prowell c/ 714-719-1621 rc		562-499-2202 dc	
012	90638	90806	90755		90810-1039		90744-2911	92649	77401	90813	
State	ð	ð	đ		8		క	క	Ĕ	5	,
City	La Mirada	Long Beach	Long Beach		Carson		Wilmington	Huntington Beach	Bellaire	Long Beach	
Address	16301 Trojan Way	3900 Kilroy Airport Way, Suite 210	2459 Redondo Avenue		20945 S. Wilmington Avenue		1930 E. Pacific Coast Highway	3997 Mistral Road	4800 Fourance PI. #526A	1300 Pier B Street	
Company	Chevron Pipeline	ConocoPhillips Company	Crimson Pipeline		Shell Oil Products US		Tesoro Corporation	Prowell Family Trust	Chevron Environmental Management Company	BP Pipelines	
sst Name	Crippen	Quasem	Romley		Freed		Gabel	Prowell	Speer	Diracho	
Saluation First Name Last Name Company	John	Holly	Mike		Eugene		Daniel G	Courtland	Rob	Donna	
Saluation	Mr.	Ms.	Mr.		Mr.		Mr.	Mr.	Mr.	Ms.	
Recipient	1	2	3		4		s	9		80	

Underground Storage Tank Program
Site Cleanup Program
Total Petroleum Hydrocarbons (Gasoline Range)
Total Petroleum Hydrocarbons (Diesel Range)
Total Petroleum Hydrocarbons (Diesel Range)
Methyl ter-burkyl, ether
Tert-Burky Alconol
Light Non-Aqueous Phase Liquids Lekend UST SCP TPHg TPHd MTBE TBA

EXHIBIT 4



Todd Littleworth Senior Counsel Environmental Practice Group Chevron Law Department Chevron Corporation 6001 Bollinger Canyon Road San Ramon, CA 94583 Tel 925 842 9159 Fax 925 842 8595 tlittleworth@chevron.com

.

May 6, 2011

Via Email & U.S. Mail

Samuel Unger, P.E. Executive Officer Los Angeles Regional Water Quality Control Board 320 West 4th Street, Suite 200 Los Angeles, CA 90013

Re:

Requirement for Technical Report - Cal. Water Code§13267 Order

Dominquez Channel, Carson, California

Dear Mr. Unger:

I write on behalf of Chevron, Texaco and Unocal in response to the April 26, 2011 order issued under Water Code section 13267 requiring these (and other) entities to prepare and submit a technical report for the investigation of soil and groundwater in the vicinity of the Dominguez Channel in Carson, California (the "Order"). As set forth below, Chevron objects to the issuance of the Order as a violation of the reasonable relationship and full evidence requirements of Water Code section 13267.

Preliminarily, I wish to clarify the entities on behalf of whom Chevron is responding, and to provide you with the proper contact people for each entity. The remediation of the former Texaco service station located at 1209 E. Carson Street is being managed by Chevron Environmental Management Company ("CEMC") and you correctly identified Rob Speer as the point of contact for that site. Chevron Pipe Line Company is identified in the Order as a potentially responsible party ("PRP") for a former Union Oil Pipeline. This is incorrect, although we understand that Chevron may have caused this confusion given that Chevron Pipe Line Company participated in the March meetings on behalf of CEMC. Chevron never operated the pipeline in question. To the extent it may be a Unocal liability—which we dispute, as discussed below—it is a historic liability now managed by Chevron Environmental Management Company. Please direct any future correspondence regarding this pipeline to Ben Terry at CEMC. He may be reached at Chevron Environmental Management Company, 6101 Bollinger Canyon Road, San Ramon, CA 94583. Mr. Terry's telephone number is (925) 790-6240 and his email address is bfterry@chevron.com.

With regard to the merits of the Order, we do not believe it properly complies with Water Code section 13267. The statute requires that the burden, including costs, of any requirement to submit technical or monitoring program reports shall bear a reasonable relationship to the need for the reports and the benefits to be obtained from them. The Regional Board is further required to provide any party to whom such an order is issued "with a written explanation with regard to the need for the reports and shall identify the evidence that supports requiring that person to provide the reports." Cal. Water Code § 13267(b)(1). This Order does not sufficiently justify the costs of the report demanded nor does it provide adequate evidence for naming the Chevron-related entities.

Sam Unger, P.E. May 6, 2011 Page 2

The primary evidence justifying the Order is a narrative description of purported visual observations of petroleum in the Dominguez Channel. Neither the identity of the observer, nor the date, time, or location of the observations have been provided. Yesterday we received an Oil Sample Analysis Report prepared by EPA Region IX, and laboratory analysis of another sample completed by Sierra Analytical Labs for the Los Angeles Department of Water and Power. The analysis contained in these reports lacks any narrative. The reports fail to identify the locations from which the samples analyzed were taken. The EPA report identifies "source" and "spill" samples, but does not explain the meaning of these terms. The only conclusion that is drawn from the data is that the two "source" samples and the "spill" sample do not appear to be derived from a common source. This evidence, without more, is inadequate to demonstrate a reasonable relationship between the need for the report and the costs to be incurred by the parties. And it certainly is not adequate to support naming any particular party in the Order.

The Order claims that the evidence justifying naming eight different entities is the "operation of a petroleum facility near the release site." These facilities are at different distances from the Channel. Some are upgradient, others are located cross or downgradient from it. And they appear to consist of a variety of different types of operations. Some of the properties have been fully investigated. Others have open Regional Board cases where no action has been required. It is unclear if most of them have ever had releases of petroleum products. The mere fact that the named entities operate, or have operated, petroleum facilities is inadequate justification to direct them to undertake work pursuant to Water Code section 13267, especially given the disparate circumstances surrounding each of them.

More specifically, our initial research indicates that the Order is improperly directed to Unocal and Texaco.

Our current understanding is that the former Union Oil 6-inch product pipeline was sold some time ago and is currently owned and operated by Crimson Pipeline. There is no evidence of a release during Union Oil's ownership. Moreover, Chevron (mistakenly)² responded to a USA alert notification for "potholing" work being performed by EPA and the Regional Board on April 19, 2011. The agencies trenched and collected samples in the vicinity of this pipeline north of the Dominguez Channel. Chevron is not aware of any adverse data from this sampling and none has been provided as support for this Order.

The Order also is improper insofar as it is directed at Texaco. The service station at issue already has an open Regional Board case, pursuant to which the site has been investigated. The underground storage tanks ("UST") were long ago removed and a significant network of monitoring wells has been installed. The recent detection of petroleum-related constituents in offsite wells appears to be from unrelated sources as they are either upgradient of the former USTs, and/or are down/cross-gradient and contain concentrations now significantly higher than were detected beneath the USTs when they were removed. As presented in the most recent quarterly groundwater monitoring report, there also are detections of constituents never disposed of on-site in the down/cross-gradient well. This site has been thoroughly investigated and there is no indication that it is a source of contaminants found in the Dominguez Channel. Further investigation of this site is not warranted.

There are other problems with the sufficiency of the explanations provided in the Order. For example, it references the "Site", but it is not clear whether the Order requires investigation of the individual potentially responsible parties' sites, e.g., the former Texaco Service station (which, like many of the other sites already has been investigated), or if the Order is to investigate some unidentified area of the Dominguez Channel.

At the time of the notice, Chevron mistakenly believed this pipeline was part of its current pipeline portfolio, but has since determined that it is not.

Sam Unger, P.E. May 6, 2011 Page 3

We understand that there will be a meeting held on May 13, 2011, to further explain the Order. We will participate in that meeting. In the meantime, given the current evidentiary deficiencies, we ask that the Board withdraw the Order pending the May 13th meeting so that the State Board petition deadline does not continue to run. We similarly ask that if the Order is reissued, any due dates in the new Order be extended by 60 days to allow the parties to research the facilities identified and the investigations already conducted there, as well as to determine if and how to work together to respond.

Please copy me on any future correspondence regarding the Order. If you need to reach me or have any questions, I can be reached at (925) 842-9159.

Sincerely,

A. Todd Littleworth

(via email only):

Mr. Greg Bishop, P.G. (gbishop@waterboards.ca.gov) Ben Terry, Chevron Environmental Management Company

Rob Speer, Chevron Environmental Management Company

EXHIBIT 5



Linda S. Adams Acting Secretary for Environmental Protection

California Regional Water Quality Control Board Los Angeles Region

320 West Fourth Street, Suite 200, Los Angeles, California 90013
(213) 576-6600 FAX (213) 576-6640
http://www.waterboards.ca.gov/losangeles



May 17, 2011

Mr. Gary Hildebrand
Assistant Deputy Director
Los Angeles County Department of Public Works
900 S. Fremont Avenue
Alhambra, CA 91803

SUBJECT: CLEANUP AND ABATEMENT ORDER NO. R4-2011-0065

PURSUANT TO CALIFORNIA WATER CODE SECTION 13304

SITE/CASE: DOMINGUEZ CHANNEL, SOUTH OF CARSON STREET

CARSON, CALIFORNIA (SCP NO. 1058; FILE NO. 11-061)

Dear Mr. Hildebrand:

The California Regional Water Quality Control Board, Los Angeles Region (Regional Board) is the public agency with primary responsibility for the protection of ground and surface water quality for all beneficial uses within major portions of Los Angeles County and Ventura County, including the above-referenced site. I am in receipt of your letter dated April 28, 2011, which replies to the Regional Board's directive under the Municipal Separate Storm Sewer System Permit dated April 15, 2011, to develop a plan to remove hydrocarbons from County of Los Angeles Flood Control District's (LAFCD) subdrain systems that have been observed to be discharging waste into Dominguez Channel. Your letter notes that you will not develop a plan until you gain further understanding to determine "if there is a connection between LNAPL found in the subdrains and the LNAPL found in the submerged channel sediment release area".

I understand and share your concerns regarding potential light non-aqueous phase liquid (LNAPL) sources from groundwater and the Regional Board has issued eight investigative orders to responsible parties in the vicinity of the LNAPL discharge. The Regional Board will certainly share the work plans and results from the groundwater investigations with you. However, I am surprised that your response did not provide a plan to remove LNAPL from the subdrain systems. I met with you prior to issuing the directive and you informed me that the LAFCD understood the necessity of addressing LNAPL in the subdrain, which LAFCD owns and operates. The Regional Board continues to find that LNAPL removal from the subdrain and groundwater investigation should proceed independently and simultaneously to address the issues of LNAPL discharge to Dominguez Channel.

Consequently, enclosed is Cleanup and Abatement Order No. R4-2011-0065 (CAO), directing the LAFCD to assess, monitor, cleanup the waste, and abate the effects of the ongoing discharge of LNAPL and any other wastes within the Dominguez Channel, approximately 400 feet south of Carson Street in Carson, California. More specifically, the CAO requires a work plan for initial extraction of petroleum hydrocarbons from the subdrain system; a work plan to perform the evaluation proposed by LAFCD; a

work plan to revise the subdrain extraction techniques based upon the evaluation results; if appropriate, a work plan to implement remedial action on contaminants that may have migrated within the subdrain system, possibly onto other properties; and reporting for existing and other future sampling work performed by LAFCD. This Order is issued pursuant to section 13304 of the California Water Code.

Should you have any questions, please contact Mr. Greg Bishop at (213) 576-6727 or gbishop@waterboards.ca.gov.

Sincerely,

Samuel Unger, P.E.

Executive Officer

Cc: Mr. Lalo Bakhoum, South Coast Air Quality Management District

Mr. Christian Corbo, California Department of Fish and Game

Mr. Mario Benjamin, Los Angeles County Fire Department

Mr. Hector Bordas, Los Angeles County Department of Public Works

Mr. James Flynn, The Carson Companies

Mr. Bob Gorham, Cal Fire

Ms. Sheri Repp Loadsman, City of Carson

Mr. Martin Powell, United States Environmental Protection Agency

Ms. Diane Wachi, City of Carson

STATE OF CALIFORNIA REGIONAL WATER QUALITY CONTROL BOARD LOS ANGELES REGION

CLEANUP AND ABATEMENT ORDER NO. <u>R4-2011-0065</u> REQUIRING

COUNTY OF LOS ANGELES

FLOOD CONTROL DISTRICT

TO CLEANUP WASTE AND ABATE THE EFFECTS OF WASTE DISCHARGED TO WATERS OF THE STATE PURSUANT TO CALIFORNIA WATER CODE SECTION 13304 AT THE DOMINGUEZ CHANNEL CARSON, CALIFORNIA

(CASE NO. 1258; FILE NO. 11-061)

This Cleanup and Abatement Order No. R4-2011-0065 (Order) is issued to the County of Los Angeles Flood Control District (LAFCD, hereinafter, the "Discharger") based on provisions of California Water Code sections 13304 and 13267, which authorizes the Regional Water Quality Control Board, Los Angeles Region (Regional Board) to issue a Cleanup and Abatement Order and require the submittal of technical and monitoring reports. This Order requires LADPW to cleanup and abate the discharges of petroleum hydrocarbons to the Dominguez Channel and observed within the sub-drain pipe system located in the Dominguez Channel levees (hereinafter, the "Site") located southeast of East Carson Street in Carson, California.

The Regional Board herein finds:

BACKGROUND

- Location: Petroleum hydrocarbons have discharged, and continue to discharge, into a segment
 of the Dominguez Channel in Carson, California, approximately 400 feet south of East Carson
 Street, east of Recreation Road (that is adjacent to the former Go Kart World business at 21830
 Recreation Road), and west of the former Active RV business (located at 1152 East Carson
 Street).
- 2. Discharger: LAFCD is operated under the authority and responsibility of the County of Los Angeles Department of Public Works. LAFCD owns the infrastructure of the Dominguez Channel, through which wastes are discharging, and operates the Channel pursuant to a long-term lease with the property owners. As the owner and operator of this infrastructure, LAFCD is a Responsible Party and is required to contain and clean up the petroleum hydrocarbons in the channel and channel infrastructure (including the sub-drain piping) and prevent further discharges of the petroleum hydrocarbons. LAFCD is also a permittee under Waste Discharge Requirements Order No. 01-182, the Los Angeles County Municipal Separate Storm Sewer System (MS4) permit. Section 4.G of the MS4 permit, Illicit Connections and Illicit Discharges

Elimination Program, requires the LAFCD to respond to the discovery of an illicit discharge with activities to clean up all illicit discharges.

- 3. Water Quality Control Plan: The Water Quality Control Plan for the Coastal Watersheds of Los Angeles and Ventura Counties (Basin Plan) designates beneficial uses, establishes water quality objectives to protect those uses, and includes implementation programs to attain the water quality objectives.
- 4. Groundwater Basin: The Site is located on the Torrance Plain of the West Coast Groundwater Basin (Basin), in the southwestern part of the Coastal Plain of Los Angeles County. Beneath the Site, the first encountered groundwater is approximately at 5 feet below ground surface (bgs). As described in the Basin Plan, the Basin is underlain by a series of aquifers, the deeper of which are used for drinking water production. These aquifers are with increasing depth, the Gage aquifer, Lynwood aquifer, and Silverado aquifer. The designated beneficial uses set forth in the Basin Plan include municipal, industrial, process, and agricultural supply uses.
- 5. Surface Water Basin: This Site is located in the Dominguez Channel, which is a surface water of the state and of the United States that flows to the Estuary. The designated beneficial uses of the Dominguez Channel as set forth in the Basin Plan include contact and non-contact recreation and estuarine, marine, wildlife, and rare and endangered species habitat.
- 6. As detailed in the findings below, the Discharger's activities at the Site have caused or permitted the discharge of waste resulting in pollution and nuisance or threat of pollution or nuisance in Dominguez Channel, including discharges of waste to the waters of the state.

SITE HISTORY

- 7. Since January 2011, light non-aqueous phase liquid (LNAPL) has been appearing within the Dominguez Channel in Carson, California, approximately 400 feet south of East Carson Street. The product has been observed (1) entering into channel waters from sediments within the bottom of the channel and (2) within horizontal, perforated sub-drain pipe systems installed within both the west and east channel levees. The LNAPL within the sub-drain pipe systems has been observed discharging into the channel waters.
- 8. This Regional Board has been working under United States Environmental Protection Agency (USEPA) lead to facilitate the assessment and remedy to the discharges of waste. As the channel owner and operator, the LAFCD has been performing containment operations using booms and absorbent pads in the channel. In addition to the recovery of petroleum hydrocarbons discharged to channel waters, this Regional Board has requested that LADPW extract LNAPL from the sub-drain piping systems on both sides of the channel. The Regional Board's initial request was made verbally to LAFCD personnel on March 3, 2011. The Regional Board sent a written request to the LAFCD on April 15, 2011.

AUTHORITY - LEGAL REQUIREMENTS

9. Section 13304(a) of the California Water Code provides that:

"Any person who has discharged or discharges waste into waters of the state in violation of any waste discharge requirements or other order or prohibition issued by a regional board or the state board, or who has caused or permitted, causes or permits, or threatens to cause or permit any waste to be discharged or deposited where it is, or probably will be, discharged into the waters of the state and creates, or threatens to create, a condition of pollution or nuisance, shall upon order of the regional board clean up the waste or abate the effects of the waste, or, in the case of threatened pollution or nuisance, take other necessary remedial action, including but not limited to, overseeing cleanup and abatement efforts. Upon failure of any person to comply with the cleanup or abatement order, the Attorney General, at the request of the regional board, shall petition the superior court for that county for the issuance of an injunction requiring the person to comply with the order. In the suit, the court shall have jurisdiction to grant a prohibitory or mandatory injunction, either preliminary or permanent, as the facts may warrant."

10. Section 13267(b)(1) of the California Water Code provides that:

"In conducting an investigation specified in subdivision (a), the regional board may require that any person who has discharged, discharges, or is suspected of having discharged or discharging, or who proposes to discharge waste within its region, or any citizen or domiciliary, or political agency or entity of this state who has discharged, discharges, or is suspected of having discharged or discharging, or who proposes to discharge, waste outside of its region that could affect the quality of waters within its region shall furnish, under penalty of perjury, technical or monitoring program reports which the regional board requires. The burden, including costs, of these reports shall bear a reasonable relationship to the need for the report and the benefits to be obtained from the reports. In requiring those reports, the regional board shall provide the person with a written explanation with regard to the need for the reports, and shall identify the evidence that supports requiring that person to provide the reports."

- 11. Section 13304(c)(1) of the California Water Code provides that:
 - "... the person or persons who discharged the waste, discharges the waste, or threatened to cause or permit the discharge of the waste within the meaning of subdivision (a), are liable to that government agency to the extent of the reasonable costs actually incurred in cleaning up the waste, abating the effects of the waste, supervising cleanup or abatement activities, or taking other remedial actions..."
- 12. The State Water Resources Control Board (hereafter State Water Board) has adopted Resolution No. 92-49, the Policies and Procedures for Investigation and Cleanup and Abatement of Discharges Under Water Code Section 13304. This Policy sets forth the policies and procedures to be used during an investigation or cleanup of a polluted site. Resolution 92-49 and the Basin Plan establish the cleanup levels to be achieved. Resolution 92-49 requires the waste to be cleaned up to background, or if that is not reasonable, to an alternative level that is the most stringent level that is economically and technologically feasible in accordance with Title 23, California Code of Regulations (CCR) Section 2550.4. Any alternative cleanup level to background must: (1) be consistent with the maximum

benefit to the people of the state; (2) not unreasonably affect present and anticipated beneficial use of such water; and (3) not result in water quality less than that prescribed in the Basin Plan and applicable Water Quality Control Plans and Policies of the State Water Board. Resolution 92-49 directs that investigation proceed in a progressive sequence. To the extent practical, it directs the Regional Water Board to require and review for adequacy written work plans for each element and phase, and the written reports that describe the results of each phase, of the investigation and cleanup.

EVIDENCE OF DISCHARGES OF WASTE AND BASIS FOR ORDER

- 13. Samples of petroleum hydrocarbons entering channel waters from sediments in the bottom of the channel have been analyzed by USEPA and determined to contain primarily gasoline-range hydrocarbons, with smaller fractions of heavier-end (diesel- and oil-range) hydrocarbons. Petroleum hydrocarbons examined from the western sub-drain system was observed to be approximately 0.25 inch thick on one occasion with a clear and colorless appearance. Petroleum hydrocarbons examined from the eastern sub-drain system was observed to be dark brown to black and translucent.
- 14. The constituents found at the Site as described in Finding 5 constitute "waste" as defined in Water Code section 13050(d). The discharge of waste has resulted in pollution, as defined in Water Code section 13050(1). The presence of petroleum hydrocarbons in the Dominguez Channel exceeds Water Quality Objectives for Inland Surface Waters in the Basin Plan, including the prohibition on discharge of oil and grease and taste and odor. The concentration of waste constituents in soil and groundwater exceed water quality objectives contained in the Basin Plan, including maximum contaminant levels (MCLs). The presence of petroleum hydrocarbons is harmful to aquatic life and human health, resulting in impacts to the designated beneficial uses and pollution. The presence of waste at the Site constitutes a "nuisance" as defined in Water Code section 13050(m). The waste is present at concentrations and locations that "is injurious to health, or is indecent, or offensive to the senses, or an obstruction to the free use of property, so as to interfere with the comfortable enjoyment of life or property.... and [affects at the same time an entire community or neighborhood, or any considerable number of persons, although the extent of the annoyance or damage inflicted upon individuals may be unequal." Individuals in the vicinity of the Dominguez Channel have observed odors and other impacts due to the discharge of waste.
- 15. Need for Technical Reports: This Order requires the submittal of technical or monitoring reports pursuant to Water Code section 13267². The Discharger is required to submit the reports because, as described in the Findings in this Order, the Discharger is responsible for the discharge of waste that has caused, or threatens to cause, pollution and nuisance. The reports are necessary to evaluate the extent of the impacts on water quality and public health and to determine the scope of the remedy. As noted in Finding 8, LAFCD has been conducting containment operations and has the information identifying the nature of the discharges of waste. The Regional Board's records contain additional information concerning the ownership and operation of the infrastructure under the control of the LADPW.

Water Code section 13267 authorized the Regional Board to require any person who has discharged, discharges, or is suspect of having discharged or discharging, waste to submit technical or monitoring program reports.

File No. 11 – 061

CONCLUSION

- 16. Pollution of Waters of the State: The Discharger has caused or permitted waste to be discharged or deposited where it is, or probably will be, discharged into the waters of the state and creates, or threatens to create, a condition of pollution or nuisance. As described in this Order and the record of the Regional Board, the Discharger owned and/or operated the Site in a manner that resulted in the discharges of waste.
- 17. Although requested by the Discharger, the Regional Board is declining to name additional potentially responsible parties (PRPs) in this Order at this time. Substantial evidence indicates that the Discharger caused or permitted waste to be discharged into waters of the state and is therefore appropriately named as a responsible party in this Order. The Regional Board will continue to investigate whether additional PRPs (including, but not limited to, Chevron Pipeline (former Union Oil Pipeline), Chevron Environmental Management Company (former Texaco gasoline station), ConocoPhillips, Crimson Pipeline, Shell Oil Products US, Tesoro, Prowell Family Trust, and BP Pipelines) caused or permitted the discharge of waste at the Site and whether these or other persons should be named as additional responsible parties to this Order. The Regional Board has issued orders pursuant to Water Code 13267 to the owners of pipelines and other petroleum facilities in the vicinity of the Dominquez Channel that may be contributing to the discharges of petroleum hydrocarbons at the Site. The Regional Board may amend this Order or issue a separate order or orders in the future as a result of this investigation. Although investigation concerning additional PRPs is ongoing, the Regional Board desires to issue this Order as waiting will only delay remediation of the Site.
- 18. Issuance of this Order is being taken for the protection of the environment and as such is exempt from provisions of the California Environmental Quality Act (CEQA) (Pubic Resources Code section 21000 et seq.) in accordance with California Code of Regulations, title 14, sections 15061(b)(3), 15306, 15307, 15308, and 15321. This Order generally requires the Discharger to submit plans for approval prior to implementation of cleanup activities at the Site. Mere submittal of plans is exempt from CEQA as submittal will not cause a direct or indirect physical change in the environment and/or is an activity that cannot possibly have a significant effect on the environment. CEQA review at this time would be premature and speculative, as there is simply not enough information concerning the Discharger's proposed remedial activities and possible associated environmental impacts. If the Regional Board determines that implementation of any plan required by this Order will have a significant effect on the environment, the Regional Board will conduct the necessary and appropriate environmental review prior to Executive Officer approval of the applicable plan.
- 19. Pursuant to section 13304 of the California Water Code, the Regional Board may seek reimbursement for all reasonable costs to oversee cleanup of such waste, abatement of the effects thereof, or other remedial action.
- 20. Any person aggrieved by this action of the Regional Board may petition the State Water Resources Control Board (State Water Board) to review the action in accordance with Water Code section 13320 and California Code of Regulations, title 23, sections 2050 and following. The State Water Board must receive the petition by 5:00 p.m., 30 days after the date of this Order, except that if the thirtieth day following the date of this Order falls on a

Saturday, Sunday, or state holiday, the petition must be received by the State Water Board by

petitions may be found on the Internet at:

http://www.waterboards.ca.gov/public notices/petitions/water quality

or will be provided upon request.

This Order is issued by the Executive Officer pursuant to authority delegated by the Regional Board. The Discharger may seek reconsideration by the Regional Board. Note, however, that if the Discharger fails to file a petition within 30 days, in accordance with the State Water Board regulations, the Discharger will lose its right to review of this Order by the State Water Board.

5:00 p.m. on the next business day. Copies of the law and regulations applicable to filing

THEREFORE, IT IS HEREBY ORDERED, pursuant to California Water Code sections 13304 and 13267, that the County of Los Angeles Flood Control District shall cleanup the waste and abate the effects of the discharge of waste, including, but not limited to, petroleum hydrocarbons and other wastes discharged to waters of Dominguez Channel in accordance with the following requirements:

- Continue containment and recovery operations within the channel of petroleum hydrocarbons
 discharging into the channel. Adjustments to the recovery system may be made in coordination
 with Regional Board staff, provided that such adjustments are deemed to be effective in
 achieving containment goals.
- 2. By May 31, 2011, develop an interim remedial action plan (IRAP), including a proposed schedule, to remove and legally dispose of petroleum hydrocarbons within both channel subdrain systems. The IRAP shall be prepared with the goals of (a) preventing petroleum hydrocarbons within the sub-drain piping from entering the channel and (b) preventing migration of product within the sub-drain piping to other locations. The plan shall include:
 - a. a map indicating where petroleum hydrocarbons have been detected within the subdrains;
 - b. a map showing planned extraction locations:
 - c. a description of how extraction will be performed; and
 - d. a proposed schedule for periodic status report submittals to this Regional Board describing the sub-drain extraction activities.

After approval by the Regional Board Executive Officer, implement the work plan and report results in accordance with the approved work plan schedule.

- 3. By June 8, 2011, you are required to submit a work plan to accomplish an evaluation of the subdrain system. Specifically, the work plan shall:
 - a. propose techniques to evaluate whether the subdrains are providing a conduit for LNAPL from offsite sources or if the subdrains are recirculating LNAPL originating from the submerged channel sediments;
 - b. propose a technique to determine the lateral extent of the LNAPL-impacted subdrains:
 - c. propose a technique to determine the extent of soil, groundwater, and soil vapor impact from LNAPL and other waste constituents transported within the subdrain system;
 - d. include a provision to modify the IRAP for petroleum hydrocarbon recovery efforts within the subdrain system based upon investigation results;

County of Los Angeles Cleanup and Abatement Order No. R4-2011-0065

> e. include a provision to prepare an additional work plan to remediate soil, groundwater, and soil vapor that may have been impacted due to petroleum hydrocarbon transport within the subdrain systems; and

> include a proposed schedule for implementation of the proposed tasks and for submittal of reports for these tasks to the Regional Board.

After approval by the Regional Board Executive Officer, implement the work plan and report results in accordance with the approved work plan schedule.

4. The State Water Resources Control Board (State Water Board) adopted regulations requiring the electronic submittals of information over the Internet using the State Water Board GeoTracker data management system. You are required not only to submit hard copy reports required in this Order, but also to comply by uploading all reports and correspondence prepared to date and additional required data formats to the GeoTracker system. Information about GeoTracker submittals, including links to text of the governing regulations, can be found on the Internet at the following link:

http://www.waterboards.ca.gov/water issues/programs/ust/electronic submittal

- 5. The Regional Board's authorized representative(s) shall be allowed:
 - a. Entry upon premises where a regulated facility or activity is located, conducted, or where records are stored, under the conditions of this Order;
 - b. Access to copy any records that are maintained under the conditions of this Order;
 - c. Access to inspect any facility, equipment (including monitoring and control equipment), practices, or operations regulated or required under this Order; and
 - d. The right to photograph, sample, and monitor the Site for the purpose of ensuring compliance with this Order, or as otherwise authorized by the California Water Code.
- 6. Contractor/Consultant Qualification: A California licensed professional civil engineer or geologist, or a certified engineering geologist or hydrogeologist shall conduct or direct the subsurface investigation and cleanup program. All technical documents required by this Order shall be signed by and stamped with the seal of the above-mentioned qualified professionals.
- 7. This Order is not intended to permit or allow the Discharger to cease any work required by any other Order issued by this Regional Board, nor shall it be used as a reason to stop or redirect any investigation or cleanup or remediation programs ordered by this Regional Board or any other agency. Furthermore, this Order does not exempt the Discharger from compliance with any other laws, regulations, or ordinances which may be applicable, nor does it legalize these waste treatment and disposal facilities, and it leaves unaffected any further restrictions on those facilities which may be contained in other statutes or required by other agencies.
- 8. The Regional Board, through its Executive Officer or other delegate, may revise this Order as additional information becomes available. Upon request by the Discharger, and for good cause shown, the Executive Officer may defer, delete or extend the date of compliance for any action required of the Discharger under this Order. The authority of the Regional Board, as contained in the California Water Code, to order investigation and cleanup, in addition to that described herein, is in no way limited by this Order.

- Cleanup and Abatement Order No. R4-2011-0065
- 9. Failure to comply with the terms or conditions of this Order may result in imposition of civil liabilities, imposed either administratively by the Regional Board or judicially by the Superior Court in accordance with Sections 13268, 13308, and/or 13350, of the California Water Code, and/or referral to the Attorney General of the State of California.
- 10. None of the obligations imposed by this Order on the Discharger are intended to constitute a debt, damage claim, penalty or other civil action which should be limited or discharged in a bankruptcy proceeding. All obligations are imposed pursuant to the police powers of the State of California intended to protect the public health, safety, welfare, and environment.

Ordered by: Semuel On

Samuel Unger, P.E. **Executive Officer**

EXHIBIT 6



California Regional Water Quality Control Board Los Angeles Region

320 West Fourth Street, Suite 200, Los Angeles, California 90013 (213) 576-6600 • FAX (213) 576-6640 http://www.waterboards.ca.gov/losangeles



August 16, 2011

Mr. Gary Hildebrand Assistant Deputy Director Los Angeles County Department of Public Works 900 S. Fremont Avenue Alhambra, CA 91803

SUBJECT: RESCISSION OF CLEANUP AND ABATEMENT ORDER NO. R4-2011-0065

SITE/CASE: DOMINGUEZ CHANNEL, SOUTH OF CARSON STREET

CARSON, CALIFORNIA (SCP NO. 1258; FILE NO. 11-061)

Dear Mr. Hildebrand:

This letter serves to rescind Cleanup and Abatement Order (CAO) No. R4-2011-0065 issued by the Regional Water Quality Control Board, Los Angeles Region, (Regional Board) on May 17, 2011, to the County of Los Angeles Flood Control District (LAFCD).

Since January 2011, petroleum hydrocarbons, including light non-aqueous phase liquid (hydrocarbons), have been appearing within the Dominguez Channel in Carson, California, approximately 400 feet south of East Carson Street. The hydrocarbons have been observed (1) entering into channel waters through sediments within the bottom of the channel and (2) within horizontal, perforated sub-drain pipe systems installed within both the west and east channel levees. The hydrocarbons within the sub-drain pipe systems have been observed discharging into the channel waters. The LAFCD maintains that portion of the Dominguez Channel into which pollutants are discharging from the underlying property.

On May 17, 2011, this Regional Board issued CAO No. R4-2011-0065 to the LAFCD. The CAO directed LAFCD to perform tasks associated with extracting hydrocarbons from the subdrain system, including associated subsurface assessment work, to prevent potential migration of hydrocarbons via the subdrain system.

Previously, the Regional Board issued orders pursuant to Water Code Section 13267 (13267 Orders) to eight other parties, requiring them to delineate the vertical and lateral extent of hydrocarbons in the vicinity of the discharge, including determining (1) the extent of the hydrocarbons from the site and (2) if their facilities had contributed to the discharge in the channel.

The Regional Board notes that subsurface delineation in the vicinity of the discharge is now being performed by BP Pipelines, Tesoro Refining and Marketing Company, and Resource Environmental LLC (RELLC; on behalf of Shell Oil Products US and Chevron Corporation). In addition, RELLC is taking actions to remove hydrocarbons and prevent the possible migration of hydrocarbons within the sub-drain systems. Provided that (1) these tasks continue to be completed by these or other parties, (2) that containment and recovery of surface hydrocarbons within the Dominguez Channel continues to be

performed by LAFCD or other parties, and (3) LAFCD continues to cooperate by providing information and access to parties requiring it, this Regional Board considers the requirements of CAO No. R4-2011-0065 to be addressed by the actions being taken as described above. Should LAFCD and the other parties cease to implement these actions in an effective manner, the Regional Board may consider further actions.

Should you have any questions, please contact Mr. Greg Bishop at (213) 576-6727 or gbishop@waterboards.ca.gov.

Sincerely,

Samuel Unger, P.E.

Executive Officer

Cc: Mr. Larry Alexander, Crimson Pipeline

Ms. Mary Jo Anzia, AECOM

Mr. Lalo Bakhoum, South Coast Air Quality Management District

Mr. Hector Bordas, Los Angeles County Department of Public Works/Flood Control District

Mr. Edward Boyes, California Dept. of Fish and Game

Mr. Jojo Comandante, Los Angeles County Fire Department

Mr. Christian Corbo, California Dept. of Fish and Game

Ms. Adriana Crasnean, Cal Fire

Ms. Donna DiRocco, BP Pipelines

Mr. Jack Draper, Law Offices of Jack A. Draper, P.C.

Ms. Patricia Elkins, City of Carson

Mr. John Englehardt, Resource Environmental, LLC

Mr. Mark Fahan, Holguin, Fahan & Associates, Inc.

Mr. Dan Fischman, ConocoPhillips Company

Mr. Eugene Freed, Shell Oil Products US

Ms. Rebecca Frend, URS Corporation

Mr. Daniel Gabel, Tesoro Refining and Marketing Company

Ms. Amy Gaylord, Pillsbury Winthrop Shaw Pittman LLP

Mr. Bob Gorham, Cal Fire

Mr. Marc Greenberg, Keesal, Young & Logan

Mr. John Hawkinson, Carson Estate Companies

Mr. Gary Hildebrand, Los Angeles County Department of Public Works/Flood Control District

Mr. Matt Himmelstein, URS Corporation

Mr. Corey Kong, California Dept. of Fish and Game

Mr. Tarus Kruk, URS Corporation

Mr. Todd Littleworth, Chevron Corporation, Chevron Law Group

Mr. Ed Long, Ocean Blue Environmental

Mr. Chuck MacDonald, Cal Fire

Mr. Sean Moe, California Dept. of Fish and Game

Mr. Louis Mosconi, ConocoPhillips Company

Mr. George Phair, Resource Environmental, LLC

Mr. Martin Powell, USEPA

Mr. Courtland Prowell, Prowell Family Trust

Ms. Holly Quasem, ConocoPhillips Company

Mr. David Randall, URS Corporation - North Carolina

Mr. Ian Robb, Chevron Environmental Management Company

Mr. Bob Sinclair, Plaines Pipeline

Mr. Rob Speer, Chevron Environmental Management Company

Mr. Robert Stechmann, Stechmann Geoscience, Inc.

Mr. Fred Stroud, USEPA

Mr. Ben Terry, Chevron Environmental Management Company

Mr. Greg Vogelpohl, Resource Environmental, LLC

Ms. Diane Wachi, City of Carson

Mr. Barry White, City of Carson

EXHIBIT 7



California Regional Water Quality Control Board Los Angeles Region

320 West Fourth Street, Suite 200, Los Angeles, California 90013 (213) 576-6600 • FAX (213) 576-6640 http://www.waterboards.ca.gov/losangeles



December 13, 2011

Mr. Ben Terry Chevron Environmental Management Company 6101 Bollinger Canyon Road San Ramon, CA 94583

SUBJECT: REQUIREMENT FOR TECHNICAL REPORT ON PIPELINE INVENTORY --

PURSUANT TO CALIFORNIA WATER CODE SECTION 13267 ORDER

SITE/CASE: DOMINGUEZ CHANNEL, SOUTH OF CARSON STREET

CARSON, CALIFORNIA

Dear Mr. Terry:

The California Regional Water Quality Control Board, Los Angeles Region (Regional Board) is the public agency with primary responsibility for the protection of groundwater and surface water quality for all beneficial uses within major portions of Los Angeles and Ventura counties, including the referenced Site. To accomplish this, the Regional Board oversees the investigation and cleanup of discharges of waste adversely affecting the State's water, authorized by the Porter-Cologne Water Quality Control Act (California Water Code [CWC], Division 7).

Since January 2011, light non-aqueous phase liquids (LNAPL) have been appearing within the Dominguez Channel in Carson, California, approximately 400 feet south of Carson Street. At various times, the petroleum product has been observed (1) entering into channel waters from sediments within the bottom of the channel and (2) within horizontal, perforated sub-drain pipe systems installed within both the west and east channel levees.

Assessment data indicate that the product entering the channel and affecting nearby shallow groundwater is primarily comprised of naptha-range hydrocarbons, with smaller fractions of crude oil. The naptha-range hydrocarbons and crude oil are assumed to have originated from one or more pipeline releases in the vicinity of the Dominguez Channel south of Carson Street.

A deeper groundwater zone has also been identified as having gasoline impacts, which may have originated from one or more pipeline releases, but which could have also originated from other sources.

In order to determine the source of the hydrocarbons and to protect the waters of the state for their beneficial uses, an inventory of pipelines is needed in the vicinity of the Dominguez Channel release.

Enclosed is a Regional Board Order requiring, pursuant to section 13267 of the CWC, that you provide this Regional Board with information regarding pipelines operated by your company or any affiliated companies for which you may have access to records in the vicinity of the Site.

Chevron Environmental Management Company

If you have any questions, please contact Mr. Greg Bishop at (213) 576-6727 or gbishop@waterboards.ca.gov.

Sincerely,

Samuel Unger, P.E. Executive Officer

Enclosure

Cc: Mr. Larry Alexander, Crimson Pipeline

Ms. Mary Jo Anzia, AECOM

Mr. Lalo Bakhoum, South Coast Air Quality Management District

Mr. Hector Bordas, Los Angeles County Department of Public Works/Flood Control District

Mr. Edward Boyes, California Dept. of Fish and Game

Mr. Jojo Comandante, Los Angeles County Fire Department

Mr. Christian Corbo, California Dept. of Fish and Game

Ms. Adriana Crasnean, Cal Fire

Ms. Donna DiRocco, BP Pipelines

Mr. Matthew Dunne, Exxon-Mobil Corporation

Ms. Patricia Elkins, City of Carson

Mr. John Englehardt, Resource Environmental, LLC

Mr. Darrell Fah, Atlantic Richfield Company

Mr. Mark Fahan, Holguin, Fahan & Associates, Inc.

Mr. Dan Fischman, ConocoPhillips Company

Mr. Gene Freed, Shell Oil Products US

Ms. Rebecca Frend, URS Corporation

Mr. Daniel Gabel, Tesoro Refining and Marketing Corporation

Ms. Amy Gaylord, Pillsbury Winthrop Shaw Pittman LLP

Mr. James Glick, Air Products and Chemicals, Inc.

Mr. Bob Gorham, Cal Fire

Mr. Marc Greenberg, Keesal, Young & Logan

Mr. John Hawkinson, Carson Estate Companies

Mr. Gary Hildebrand, Los Angeles County Department of Public Works/Flood Control District

Mr. Matt Himmelstein, URS Corporation

Mr. Corey Kong, California Dept. of Fish and Game

Mr. Taras Kruk, URS Corporation

Mr. Jim Jacoby, Plains All American Pipeline, L.P.

Mr. Joe Liles, URS Corporation

Mr. Todd Littleworth, Chevron Corporation, Chevron Law Group

Mr. Ed Long, Ocean Blue Environmental

Mr. Chuck MacDonald, Cal Fire

Mr. Sean Moe, California Dept. of Fish and Game

Mr. Louis Mosconi, ConocoPhillips Company

Mr. George Phair, Resource Environmental, LLC

Mr. Martin Powell, USEPA

Mr. Courtland Prowell, Prowell Family Trust

Ms. Holly Quasem, ConocoPhillips Company

Mr. David Randall, URS Corporation - North Carolina

Mr. Ian Robb, Chevron Environmental Management Company

Mr. Bob Sinclair, Plaines Pipeline

Mr. Rob Speer, Chevron Environmental Management Company

Mr. Robert Stechmann, Stechmann Geoscience, Inc.

Mr. Fred Stroud, USEPA

Mr. Ben Terry, Chevron Environmental Management Company

Mr. Greg Vogelpohl, Resource Environmental, LLC

Ms. Diane Wachi, City of Carson


Mr. Barry White, City of Carson

Mr. Jerome R. Zimmerle, URS Corporation



California Regional Water Quality Control Board Los Angeles Region

320 West Fourth Street, Suite 200, Los Angeles, California 90013 (213) 576-6600 • FAX (213) 576-6640 http://www.waterboards.ca.gov/losangeles



REQUIREMENT TO PROVIDE A TECHNICAL REPORT ON PIPELINE INVENTORY (CALIFORNIA WATER CODE SECTION 13267¹)

DIRECTED TO "CHEVRON ENVIRONMENTAL MANAGEMENT COMPANY"

PIPELINES NEAR THE INTERSECTION OF CARSON STREET AND THE DOMINGUEZ CHANNEL CARSON, CALIFORNIA

(SCP CASE NO. 1264)

The Regional Water Quality Control Board, Los Angeles Region (Regional Board) makes the following findings and issues this Order pursuant to California Water Code section 13267.

- 1. California Water Code section 13267(b)(1) states, in part: In conducting an investigation. ... the regional board may require that any person who has discharged, discharges, or is suspected of having discharged or, discharging, or who proposes to discharge waste within its region . . .shall furnish, under penalty of perjury, technical or monitoring program reports which the regional board requires. The burden, including costs, of these reports shall bear a reasonable relationship to the need for the report and the benefits to be obtained from the reports. In requiring those reports, the regional board shall provide the person with a written explanation with regard to the need for the reports, and shall identify the evidence that supports requiring that person to provide the reports.
- 2. Since January 2011, light non-aqueous phase liquids (LNAPL) have been appearing within the Dominguez Channel in Carson, California, approximately 400 feet south of Carson Street. At various times, the petroleum hydrocarbons have been observed (1) entering into channel waters from sediments within the bottom of the channel and (2) within horizontal, perforated sub-drain pipe systems installed within both the west and east channel levees.
- 3. Assessment data indicate that the petroleum hydrocarbons entering the channel and affecting nearby shallow groundwater is primarily comprised of naptha-range hydrocarbons, with smaller fractions of crude oil. The naptha-range hydrocarbons and crude oil are suspecting of having originated from one or more pipeline release in the vicinity of the Dominguez Channel south of Carson Street. A deeper groundwater zone has also been identified as having gasoline impacts, which may have originated from one or more pipeline releases, but which could have also originated from other sources.

Chevron Environmental Management Company

4. This Order identifies CHEVRON ENVIRONMENTAL MANAGEMENT COMPANY as the entity suspected of being responsible for the discharges of waste identified in paragraphs 2 and 3, because you own or operate pipelines within the vicinity of the Dominquez Channel release.

- 2 -

- 5. This Order requires the persons named herein to prepare and submit technical and/or monitoring reports to identify locations of the pipelines.
- 6. The burdens, including costs, of these reports bear a reasonable relationship to the need for the reports and the benefits to be obtained from the reports. The information is necessary to identify the sources of discharges of waste to the Dominquez Channel and to protect the waters of the state.
- 7. The issuance of this Order is an enforcement action by a regulatory agency and is categorically exempt from the provisions of the California Environmental Quality Act (CEQA) pursuant to section 15321(a)(2), Chapter 3, Title 14 of the California Code of Regulations. This Order requires submittal of technical and/or monitoring reports that will not have adverse impacts on the environment.
- 8. Any person aggrieved by this action of the Regional Water Board may petition the State Water Resources Control Board (State Water Board) to review the action in accordance with Water Code section 13320 and California Code of Regulations, title 23, sections 2050 and following. The State Water Board must receive the petition by 5:00 p.m., 30 days after the date of this Order, except that if the thirtieth day following the date of this Order falls on a Saturday, Sunday, or state holiday, the petition must be received by the State Water Board by 5:00 p.m. on the next business day. Copies of the law and regulations applicable to filing petitions may be found on the Internet at: http://www.waterboards.ca.gov/public_notices/petitions/water_quality or will be provided upon request.

Pursuant to section 13267(b) of the California Water Code (CWC), you are hereby directed to submit the following:

- 1. By January 31, 2012, an inventory of all pipelines ever owned or operated by your company or any affiliated company that you are able to reasonably obtain records from that are located within one mile of the intersection of Carson Street and the Dominguez Channel in Carson, California. The inventory shall be in tabular format containing the following columns:
 - a. ID No. (sequentially from 1: e.g., 1, 2, 3, ...)
 - b. Owner ID (name or identification number used by the pipeline owner)
 - c. Current Owner (name of company currently owning the pipeline)
 - d. Ownership History (list of all companies that ever owned the pipeline with years of ownership noted parenthetically)
 - e. Size (pipeline diameter in inches)
 - f. Material (material used for construction of pipeline e.g., steel)
 - g. Product² (list of all products ever transported through the pipeline with years of transport for each product noted parenthetically)

² Pipeline product should be identified as one of the following: "gasoline", "crude oil", "diesel fuel", "jet fuel", "refinery intermediate", or "other". If "other" is used to identify a product, include a description of that product.

Chevron Environmental Management Company

- h. Oxygenates (list of all fuel oxygenates ever transported through the pipeline with years of transport for each oxygenate noted parenthetically)
- i. Status (active or inactive)
- j. Integrity Test Failures³ (indicate "yes" or "no" to indicate if the pipeline has failed any integrity tests within one mile of the Dominguez Channel and Carson Street)
- k. Contact (name, company name, address, telephone number, and e-mail address for the pipeline contact)
- 1. Notes (any other relevant information regarding the pipeline)
- m. Source (source(s) of information describing the pipeline)

The inventory shall be accompanied by a scaled map clearly identifying the location of each identified pipeline.

- 2. By January 31, 2012, a Shape file for use with a geographic information system (GIS) containing the location of each pipeline identified under Item 1 of this Order. The Shape file shall contain polyline data indicating the location of each pipeline. Each pipeline shall be a single polyline. The Shape file shall comply with the following specifications:
 - a. It shall be accompanied by a projection (.prj) file;
 - b. The Shape file data table shall include the following columns from Item 1 above:
 - i. ID No.
 - ii. Owner ID
 - iii. Current Owner
 - iv. Size
 - v. Status

Items 1 and 2 shall be e-mailed to:

Mr. Greg Bishop, P.G.
Engineering Geologist
Regional Water Quality Control Board – Los Angeles Region
320 W. 4th Street, Los Angeles, CA 90013
(213) 576-6727
gbishop@waterboards.ca.gov

Pursuant to section 13268(b)(1) of the CWC, failure to submit the required technical or monitoring report described in paragraph 1 above may result in the imposition of monetary civil liability by the Regional Board, without further warning, of up to \$1,000 per day for each day the report is not received after the due dates.

³ If a pipeline has failed an integrity test, indicate when the integrity test failed, provide a description of the integrity test methodology, and indicate what product was transported in the pipeline both immediately prior to the integrity test failure and immediately following its failure (if the pipeline was returned to service).

Chevron Environmental Management Company

Please note that effective immediately, the Regional Board, under the authority given by California Water Code (CWC) section 13267, subdivision (b)(1), requires you to include a perjury statement in all reports submitted under the 13267 Order. The perjury statement shall be signed by a senior authorized Chevron Company representative (not by a consultant). The perjury statement shall be in the following format:

"I, [NAME], do hereby declare, under penalty of perjury under laws of State of California, that I am [JOB TITLE] for Chevron Company, that I am authorized to attest, that veracity of the information contained in [NAME AND DATE OF THE REPORT] is true and correct, and that this declaration was executed at [PLACE], [STATE], on [DATE]."

The State Water Resources Control Board (State Water Board) adopted regulations requiring the electronic submittals of information over the Internet using the State Water Board GeoTracker data management system. You are required not only to submit electronic copy reports required in this Order, but also to comply by uploading all reports and correspondence prepared to date on to the GeoTracker data management system. The text of the regulations can be found at the URL:

http://www.waterboards.ca.gov/water_issues/programs/ust/electronic_submittal.

SO ORDERED.

Samuel Unger, P.E.

Executive Officer

EXHIBIT 8



Richard G. Horn Team Lead Marketing Business Unit Chevron Environmental Management Company 6101 Bollinger Canyon Road Room 5202 San Ramon, CA 94583 Tel (925) 790-6234 RHorn@chevron.com

February 8, 2012

<u>Via Electronic Mail</u> gbishop@waterboards.ca.gov

Greg Bishop, P.G.
Engineering Geologist
Regional Water Quality Control Board,
Los Angeles Region
320 W. 4th Street
Los Angeles, CA 90013

Re:

December 13, 2011 Requirement for Technical Report on Pipeline Inventory

Dominguez Channel, South of Carson Street, Carson, California

Dear Mr. Bishop:

I write on behalf of Chevron U.S.A. Inc., Texaco Inc. and Union Oil Company of California (collectively, 'Chevron') in response to the above-referenced Technical Report requirement under Water Code section 13267. Chevron has undertaken a diligent search of the available files that it was reasonably able to identify and locate pertaining to pipelines currently and formerly owned and operated by Chevron entities within one-mile of the intersection of Carson Street and the Dominguez Channel. Enclosed herewith is a table providing the information Chevron has been able to ascertain, in the format requested. Also enclosed is a Shape file meeting the specifications provided in your December 13, 2011 letter for the identified pipelines. These materials are concurrently being uploaded into GeoTracker.

If you have any further questions, please feel free to contact me, or the Chevron Project manager for this investigation, Ben Terry.

Sincerely

Richard G. Horn

cc: A. Todd Littleworth (via email)

Ben Terry (via email)

bcc: Pete Bergeron (via email) Amy E. Gaylord (via email)

Perjury Statement

I, Richard G. Horn, declare under penalty of perjury of the laws of the State of California, that I am an authorized officer for Chevron Environmental Management Company and that the information contained in the enclosed documents is true to the best of the company's current knowledge. However, I make no representations as to the veracity of the information provided on information and belief.

This declaration was executed at San Ramon, California on February 8, 2012.

Richard G. Horn

Assistant Secretary

Chevron's Response to RWQCB's December 13, 2011 Technical Report Requirement

	· · · · · · · · · · · · · · · · · · ·	
Source	Union Oil Company of California drawings D4A183 and D4A124	Union Oil Company of California drawings D4A183 and D4A124
Notes	All information provided is to the best of Chevron's current knowledge after a reasonable inquiry and diligent search. Where indicated, the information is provided on information and belief.	All information provided is to the best of Chevron's current knowledge after a reasonable inquiry and diligent search. Where indicated, the information is provided on information and beliet. Chevron is unable to verify information for periods beyond Union Oil's ownership.
Contact	Brian "Pete" Bergeron, Chevron Environmental Management Company; pete bergeron@ chevron.com (925)790-6519	Unknown, but believed to be currently owned by Crimson California Pipeline, L.P.
Integrity Test Failures	No records indicating integrity test failures have been identified.	No records indicating integrity test failures have been identified.
Status	Inactive	Believed to be active
Oxygenates	None	None
Product	Previously used for crude then waste water (dates unknown)	Crude (dates unknown)
Material	Steel	Steel
Size	6-inch	6-inch
Ownership History	Union Oil Company of California and its wholly- owned subsidiary, Unocal California Pipeline Company (unknown date to present), except as follows: In 1969 a 2,687 ft. section of the line was sold to Shell (portion through Shell refinery) and subsequently Shell removed a 10 ft. section of the line.	Union Oil Company of California and its wholly- owned subsidiary, Unocal California Pipeline Company (unknown date to 1997) Tosco/Phillips/ConocoPhillips (1997 to 2008) Crimson California Pipeline, L.P. (2008 to present)
Current Owner	Chevron is informed and believes that the current owner is Union Oil Company of California.	Chevron is informed and believes that the current owner is Crimson California Pipeline, L.P.
Owner ID	Current ID unknown. Union Oil Company of California drawings identify it as "6" leased to field dept. for waste water line." This line runs adjacent to Perry Street.	Current ID unknown. Union Oil Company of California drawings identify it as "6" Dominguez No. 2." This line runs adjacent to Perry Street.
S B	-	7
		·

(1)	
Source	Union Oil Company of California drawings D4A183 and D4A124
Notes	All information provided is to the best of Chevron's current Company knowledge after a reasonable of inquiry and diligent search. Where indicated, the information drawings is provided on information and belief. Chevron is unable to and belief. Chevron is unable to belond Union Oil's ownership.
Contact	Unknown, but believed to be currently owned by Crimson California Pipeline, L.P.
Integrity Test Failures	No records indicating integrity test failures have been identified
Status	Unknown
Material Product Oxygenates Status	Unknown
Product	Product (dates unknown)
Material	Steel
Size	6-inch
Ownership History	Union Oil Company of California and its wholly- owned subsidiary, Unocal California Pipeline Company (unknown date to 1997) Tosco/Philips/ConocoPhillips (1997 to 2008) Crimson California Pipeline, L.P. (2008 to present)
Current Owner	Chevron is informed and believes that the current owner is Crimson California Pipeline, L.P.
Owner ID	Current ID unknown. Union Oil Company of California drawings identify it ass "6" Prod. Line." This line runs adjacent to Wilmington Ave.
e š	г.

¹ Chevron understands that Tosco merged into Phillips Petroleum in 2001, and Conoco and Phillips subsequently merged on August 30, 2002 to become ConocoPhillips. Chevron is informed and believes that a Purchase and Sale Agreement was entered between ConocoPhillips and Crimson California Pipeline, L.P for a package of lines, including those identified in this chart as items 2 and 3, on July 1, 2008.

EXHIBIT 9



Pillsbury Winthrop Shaw Pittman LLP 50 Fremont Street | San Francisco, CA 94105-2228 | tel 415.983.1000 | fax 415.983.1200 MAILING ADDRESS: P. O. Box 7880 | San Francisco, CA 94120-7880

Amy E. Gaylord tel 415.983.7262 amy.gaylord@pillsburylaw.com

August 17, 2012

Via Email & First-Class Mail

Greg Bishop
Los Angeles Regional Water Quality Control Board
320 West 4th Street, Suite 200
Los Angeles, CA 90013
gbishop@waterboards.ca.gov

Re:

LARWQCB Draft Order No. R4-2012-0103 Dominguez Channel, South of Carson Street Carson, California (SCP No. 1264, File No. 11-184)

Dear Mr. Bishop:

I write on behalf of Chevron Environmental Management Company ("CEMC") in response to the Regional Board's June 20, 2012 draft Cleanup and Abatement Order No. R4-2012-0103 ("Draft Order"). CEMC responds to the Draft Order on behalf of Union Oil Company of California ("Unocal") and Phillips 66 ("Phillips"). As set forth below, since there is no credible evidence that they are "dischargers" as the term is used by Water Code § 13304, the Draft Order was improperly directed to CEMC (on behalf of Unocal) and Phillips. The Draft Order also is overbroad in how it defines the term "Site" and would require cleanup which is not properly tailored to the discharge in the Dominguez Channel on which it is premised. CEMC accordingly requests that the Draft Order be rescinded

CEMC does not challenge the issuance of the Draft Order to it on behalf of Unocal, however, as a point of clarification, the Draft Order erroneously identifies CEMC as a successor to Union Oil Company of California. See Draft Order pp. 4-1. As stated in a May 6, 2011 letter from CEMC to Samuel Unger, CEMC is not a successor to Unocal, but is an independent company which manages certain historic liabilities, including the Unocal pipelines in issue. CEMC responds on behalf of Phillips 66 at Phillips' request.

insofar as it is directed to CEMC, Unocal, and Phillips.

<u>History of Dominguez Channel Release Does Not Support Naming CEMC or Phillips</u> as "Dischargers"

In early 2011, a petroleum sheen was discovered in waters of the Dominguez Channel. An investigatory order under Water Code § 13267 was issued to numerous owners and operators of facilities in the vicinity. CEMC complied with that Investigatory Order by participating in funding the investigation and interim remedial work completed by URS for RELLC, which CEMC understands has largely eradicated the sheen on the Channel, and by complying with the subsequent Technical Report requirement to identify Chevron-related pipelines currently or formerly operated in the vicinity of the petroleum release in the Dominguez Channel.

The following information was presented in CEMC's Technical Report response with regard to Chevron-entity pipelines in the vicinity of the Dominguez Channel release:

- Unocal owned two pipelines running north-south along Perry Street from the Dominguez well-field, and then northeasterly along the access road adjacent to the Dominguez Channel. The lines do not cross the Dominguez Channel. URS has labeled these as Pipelines 01 and 02.²
- Pipeline 01 may have carried crude oil. Pipeline 02 was a wastewater line.
- Pipeline 01 was sold to Tosco in 1997, and CEMC believes it was thereafter sold to Crimson California Pipeline in 2008.³
- Pipeline 02 is inactive, and records indicate that a section of the line was sold to Shell in 1969.
- These pipelines did not carry refined product, nor would they have carried refined product because they ran from the well-field, rather than from a refinery.

URS and the Regional Board have concluded that Pipeline 03, which is idle and now owned by Crimson, is the same as the line identified as Pipeline 01. In this letter, CEMC refers simply to Pipeline 01.

Although the Draft Order acknowledges that Crimson itself admits to owing a pipeline that meets this description, the Board has inexplicably failed to name Crimson in the Draft Order, or to acknowledge that this line is not presently owned by any of the Chevron entities.

As part of the investigatory work that has been undertaken to date, a forensic study of the petroleum identified in and near the Channel was undertaken. As stated in the Draft Order, the hydrocarbon in the Channel and in monitoring wells nearby has been "determined to contain primarily naptha-range hydrocarbons, with smaller fractions of crude oil (less than 5%)." (Draft Order at ¶ 7.) The evidence demonstrates Pipelines 01 and 02 are not a source of the naptha observed in the Dominguez Channel. In fact, these pipelines are not reasonably considered a source of the contaminants in the Channel at all.

In spring of 2011, potholing activities were undertaken to daylight Pipelines 01 and 02 as they cross the Active RV property. Visual observations of the uncovered pipelines indicated they are located approximately 83 inches (roughly 7 feet) below ground surface. CEMC's understanding of the results of the potholing and trenching activities is that there was no significant hydrocarbon contamination observed in soils surrounding the daylighted lines. This is consistent with the soil samples which have been collected by URS for RELLC as part of the investigation of the Dominguez Channel release.

Furthermore, the data collected by URS at varying depths and varying locations in soil and groundwater in and around the Dominguez Channel (including both sides of the Channel) demonstrate a consistent ratio of TPHg/TPHd. Naptha-range hydrocarbons extend into both TPHg and TPHd analytical limits, and a consistent TPHg/TPHd concentration ratio from samples collected over a large area indicates a single naptha-range hydrocarbon source, suggesting a single pipeline source. If the product in the Channel was from multiple pipelines, one would expect differing TPHg/TPHd concentration ratios, depending on sampling locations and depths. This is not what has been observed. Since Pipelines 01 and 02 did not carry refined product, they cannot be the single source of naptha-range hydrocarbons observed in the subsurface.

The evidence demonstrates that Pipelines 01 and 02 are not the source of contamination in the Dominguez Channel. As such, identification of CEMC (on behalf of Unocal) and Phillips as dischargers does not rest on substantial evidence and is improper.

The Draft Order Fails to Identify "Substantial Evidence" that Pipelines 01 and 02 are the Source of Discharge

Basing a cleanup and abatement order on ownership or operation of a pipeline, without some evidence of a discharge from that line during the period of the responsible party's ownership or operation, is not envisioned by Water Code § 13304 and is inconsistent with State Water Board decisions on point. The Water Code requires that to issue a cleanup order, there must be "substantial evidence" that the named party has caused or permitted waste to be discharged into the waters of the State:

Any person who has ... caused or permitted, causes or permits, or threatens

to cause or permit any waste to be discharged or deposited where it is, or probably will be, discharged into the waters of the state and creates, or threatens to create, a condition of pollution or nuisance, shall upon order of the regional board, clean up the waste or abate the effects of the waste, or, in the case of threatened pollution or nuisance, take other necessary remedial action, including, but not limited to, overseeing cleanup and abatement efforts.

Water Code § 13304 (emphasis added). Although the Draft Order uses the boilerplate language that "[s]ubstantial evidence" indicates that Unocal and Phillips "caused or permitted waste to be discharged into waters of the state" it fails to identify any evidence of causation or permission to discharge by Unocal or Phillips. As indicated above, there is no such evidence. (Draft Order at p. 8.) On the contrary, the Draft Order expressly admits that the Regional Board lacks sufficient evidence of a discharge from these pipelines:

[P]ipeline operations at the Site date back at least 100 years, to 1912. Given the century-long pipeline activities at the Site, it is likely that materials transported through the pipelines at and near the Site may have changed over time and that records of such changes and the use of certain products may not exist. Therefore, the Regional board considers all liquid petroleum pipelines at and near the site, even those without documented products compatible with the naptha-range and crude oil materials, to be suspected discharge points.

(Draft Order at p. 5, ¶11 (emphasis added).) The Board's issuance of the Draft Order based on a mere suspicion of discharge, falls woefully short of the Water Code § 13304 requirement that there be "sufficient evidence" of a discharge to order a cleanup:

Generally speaking it is appropriate and responsible for a Regional Board to name all parties for which there is reasonable evidence of responsibility, even in cases of disputed responsibility. However, there must be a reasonable basis on which to name each party. There must be substantial evidence to support a finding of responsibility for each party named. This means credible and reasonable evidence which indicates the named party has responsibility.

In re Exxon Company, et al., WQ 85-7, 1985 WL20026 (Cal.St.Wat.Res.Bd.) at *6 (emphasis added). In rejecting a regional board's attempt to issue a cleanup order under Water Code § 13304 because there was insufficient evidence of ownership of the leaking tanks which caused the discharge, the State Board in Exxon expressly recognized that the regional board was placed in a tough predicament when trying to effectuate cleanups. But it nevertheless held the regional board to the standard imposed by Water Code § 13304 —

there must be substantial evidence that the named party has caused or permitted a discharge. It stated:

We recognize the difficult position in which this places the Regional Board. In this case the Regional Board was searching to find responsible parties who could effectuate the cleanup. Fewer parties named in the order may well mean no one is able to clean up a demonstrated water quality problem. We also recognize that the Regional Board does not have infinite resources available to it to extensively search through various county files in a quest for additional information. ... However, in order to name parties such as Exxon and Phelps, we believe there should be more evidence than we have before us currently.

Id. The State Board has been consistent in upholding cleanup orders only where there is "substantial evidence" that the named party met the Water Code § 13304 requirements of having caused or permitted the discharge. For example, it reasoned that if a party did not use or store the contaminants in issue, it "obviously" could not have caused or permitted a discharge. In re Sanmina Corporation, WQ 93-14, 1993 WL 456494 (Cal. St. Wat. Res. Bd., 1993)(finding that "obviously if, as Sanmina claims, Sanmina did not use or store the VOCs, Sanmina could not have caused or permitted their discharge, and therefore, would not be responsible for their cleanup.")

In contrast, the State Board has upheld cleanup orders based on circumstantial evidence of discharge only when based on far more evidence than is present here. For example, a cleanup order was upheld where there was soil contamination of chemicals known to be stored at the site, the discharger was actively engaged in processes at the site, historic practices of waste handling supported the conclusion of a discharge, and there was testimony that spills occurred on the site. See In re Stinnes-Western Chemical Corporation, WQ 86-16, 1986 WL 25523 (Cal. St. Wat. Res.Bd.). Here, there is no direct evidence of release, and the circumstantial evidence does not point to a reasonable conclusion that any of the 26 pipelines identified by the Draft Order is a source.

The Regional Board named CEMC (on behalf of Unocal) and Phillips in the Draft Order based on the ownership of inactive pipelines that formerly carried crude oil despite the facts that (1) there are numerous other potential sources, (2) Pipelines 01 and 02 did not carry

⁴ The Draft Order identified 27 pipelines, but as stated in note 2, URS has concluded that Pipelines 01 and 02 are the same.

naptha-range hydrocarbons, and (3) the evidence points to the conclusion that there has not been a release from Pipelines 01 and 02, let alone during Unocal's or Phillips' ownership. Accordingly, the conclusion that they are dischargers is premised on admitted speculation, not "substantial evidence", and will likely be overturned by the State Board if CEMC is forced to submit a petition.

The Draft Order Does Not Properly Tailor the Definition of "Site" or the Scope of the Cleanup to the Evidence.

Although CEMC, Unocal, and Phillips would object to the issuance of a cleanup order to any one of them based on the lack of evidence that they caused or permitted the discharge that the Draft Order addresses, the companies point out the additional errors in the scope of the Draft Order, below, to avoid waiving the right to do so.

The impropriety of the Draft Order is evidenced by its scope. The Draft Order is directed at remediating petroleum contamination in the Dominguez Channel. It defines the remedial area as the "Site," but uses differing vague definitions for the term which are not appropriately tailored to the contamination to which the Order is directed. (See Draft Order at p. 1, \P 1, Ex. A., and \P 5). The parties cannot determine from the language of the Draft Order the exact area to be addressed, and it would appear that the area covered by the Draft Order is inappropriately broad given the localized discharge in the Dominguez Channel which it seeks to remedy.

In addition to failing to sufficiently define the term "Site", the scope of the cleanup directed in the Draft Order is not sufficiently tailored to the discharge in the Dominguez Channel. Specifically, the Draft Order overreaches by including the remediation a geographic scope which is undefined and overly broad given the failure to identify a source of the release. Furthermore, the Draft Order requires the named parties to cleanup properties which they do not own, and to which they do not have access, in an undefined radius from the actual release, which may be impacted by other unrelated historic releases. It is inappropriate to order a regional cleanup for a localized problem, especially when the source has not been identified. Cal. Wat. Code § 13304 (permitting the regional board to issue orders to "clean up the waste or abate the effects of the waste" which the discharger caused or permitted to occur (emphasis added)).

The Draft Order likewise overreaches by including groundwater within its scope. The Draft Order was issued to address contamination from releases in the Dominguez Channel. That is what has been investigated, and is what is properly to be addressed by the Draft Order. However, the Draft Order nevertheless incorporates cleanup of groundwater within its scope, stating that gasoline constituents, "including di-isoproyl ether (DIPE) have been detected" in groundwater at concentrations up to 1,400 µg/L. (Draft Order at p. 5) To CEMC's knowledge there is no indication that DIPE was identified in the Dominguez

Channel. Sweeping an unrelated groundwater problem into the Draft Order to address the release from the Dominguez Channel is improper. More importantly, because there is no evidence that refined product that might have contained DIPE was transported through Pipelines 01 and 02, there is no justification for including groundwater cleanup within the scope of any order directed at CEMC (on behalf of Unocal) or Phillips.

Conclusion

For the foregoing reasons, CEMC (on behalf of Unocal) and Phillips are improperly named as dischargers in the Draft Order because there is no evidence that they caused or permitted the discharge of LNAPL in the Dominguez Channel. CEMC therefore requests that the Draft Order be rescinded insofar as it is directed at them.

Sincerely,

cc:

Amy E. Gaylord

Samuel Unger, P.E., LA RWQCB, Executive Officer sunger@waterboards.ca.gov

Paula Rasmussen, LA RWQCB, Assistant Executive Officer prasmussen@waterboards.ca.gov

Todd Littleworth, Chevron U.S.A. Inc. (via email only: tlittleworth@chevron.com)

ing E Eaguel

Ben Terry, Chevron Environmental Management Company (via email only: bfterry@chevron.com)

Rich Solomon, Phillips 66 (via email only: rich.solomon@p66.com)

Greg Vogelpohl, RELLC (via email only: vogelpohl@rellc.net)

CAO No. R4-2013-0007

PROOF OF SERVICE BY MAIL

- I, Rita M. Breaux, the undersigned, hereby declare as follows:
- 1. I am over the age of 18 years and am not a party to the within cause. I am employed by Pillsbury Winthrop Shaw Pittman LLP in the City of San Francisco, California.
- 2. My business address is Four Embarcadero Center, 22nd Floor, San Francisco, California 94111-5998. My mailing address is P. O. Box 2824, San Francisco, CA 94126-2824.
- 3. I am familiar with Pillsbury Winthrop Shaw Pittman LLP's practice for collection and processing of correspondence for mailing with the United States Postal Service; in the ordinary course of business, correspondence placed in interoffice mail is deposited with the United States Postal Service with first class postage thereon fully prepaid on the same day it is placed for collection and mailing.
- 4. On March 11, 2013, at Four Embarcadero Center, 22nd Floor, San Francisco, California, I served a true copy of the attached document(s) titled exactly:
 - CHEVRON CORPORATION'S PETITION FOR REVIEW OF CLEANUP AND ABATEMENT ORDER; REQUEST FOR HEARING, AND REQUEST FOR STAY
 - DECLARATION OF RICHARD G. HORN IN SUPPORT OF CHEVRON CORPORATION'S PETITION FOR REVIEW OF CLEANUP AND ABATEMENT ORDER; REQUEST FOR HEARING, AND REQUEST FOR STAY
 - DECLARATION OF TODD LITTLEWORTH IN SUPPORT OF CHEVRON CORPORATION'S PETITION FOR REVIEW OF CLEANUP AND ABATEMENT ORDER; REQUEST FOR HEARING, AND REQUEST FOR STAY

by placing it/them in an addressed, sealed envelope clearly labeled to identify the person being served at the address shown below and placed in interoffice mail for collection and deposit in the United States Postal Service on that date following ordinary business practices:

[See Attached Service List]

I declare under penalty of perjury that the foregoing is true and correct. Executed this 11th day of March, 2013, at San Francisco, California.

Rita M. Breaux

704127447v1

Ì0

1.1

Ī7

1	SERVICE LIST		
2			
3	Sam Unger Greg Bishop	Steven L. Slagel Phillips 66 Company	
4	California Regional Water Quality Control Board – Los Angeles Region	PWC.8119 Pinnacle 3010 Briarpark Drive	
5	320 West Fourth Street, Suite 200	Houston, TX 77042	
6	Los Angeles, CA 90013 sunger@waterboards.ca.gov	Steven.L.Slagel@p66.com	
7	gbishop@waterboards.ca.gov	Attorney for Phillips 66 Company	
8	Eugene Freed Environmental Services	Michael R. Leslie Caldwell Leslie & Proctor, PC	
9	Shell Oil Products U.S.	725 S. Figueroa Street, 31st Floor	
10	20945 S. Wilmington Avenue Carson, CA 90810-1039	Los Angeles, California 90017-5524 leslie@caldwell-leslie.com	
11	eugene.freed@shell.com	Attorney for Shell Oil Products U.S.	
12	Todd Littleworth	Darrell Fah	
13	Chevron Corporation	BP p.l.c., BP Pipelines (North America)	
14	6001 Bollinger Canyon Road San Ramon, CA 94583	Inc., and/or other BP Entity 4 Centerpointe Drive	
15	TLittleworth@chevron.com	La Palma, CA 90623 darrell.fah@bp.com	
16	Attorney for Chevron Corporation and	dinitinizani.	
17	Chevron Environmental Management Company		
18			
19			
20			
21			